

# Watershed Management Ordinance

Effective May 1, 2014

As amended May 16, 2019 [This page is intentionally blank.]

#### METROPOLITAN WATER RECLAMATION DISTRICT OF GREATER CHICAGO

100 EAST ERIE STREET CHICAGO, ILLINOIS 60611 (312) 751-5600

#### **BOARD OF COMMISSIONERS**

Hon. Kari K. Steele, *President* Hon. Barbara J. McGowan, *Vice President* Hon. Frank Avila, *Chairman of Finance* Hon. Cameron Davis Hon. Kimberly Du Buclet Hon. Marcelino Garcia Hon. Josina Morita Hon. Debra Shore Hon. Mariyana T. Spyropoulos

#### **OFFICERS**

Brian A. Perkovich, *Executive Director* Mary Ann Boyle, *Treasurer* Darlene A. LoCascio, *Director of Procurement and Materials Management* Susan T. Morakalis, *General Counsel* John P. Murray, *Director of Maintenance and Operations* Catherine O'Connor, Ph.D., *Director of Engineering* Edward Podczerwinski, *Director of Monitoring and Research* Beverly K. Sanders, *Director of Human Resources* John Sudduth, *Director of Information Technology* Jacqueline Torres, *Clerk/Director of Finance* 

Board of Commissioners and Officers listed as of the date of amendment - May 16, 2019

#### **AN ORDINANCE**

AN ORDINANCE HEREINAFTER KNOWN AS THE "WATERSHED MANAGEMENT ORDINANCE," ADOPTED BY THE BOARD OF COMMISSIONERS, METROPOLITAN WATER RECLAMATION DISTRICT OF GREATER CHICAGO, ON OCTOBER 3, 2013 AND AS AMENDED TO, AND INCLUDING, APRIL 17, 2014, MAY 1, 2014, JULY 10, 2014, FEBRUARY 15, 2018, APRIL 4, 2019, AND MAY 16, 2019. [This page is intentionally blank.]

#### **Table of Contents**

A	RTICLE 1. AUTHORITY AND PURPOSE	1-1
§	100. Statutory Authority	1-1
§	101. Cook County Stormwater Management Plan	1-1
§	102. Considerations	1-1
§	103. Purposes of this Ordinance	1-2
§	104. Relationship to the Sewer Permit Ordinance and Manual of Procedures	1-4
A	RTICLE 2. APPLICABILITY AND GENERAL PROVISIONS	2-1
§	200. Scope of Regulation	2-1
§	201. Applicability	2-2
§	202. Interpretation	2-5
§	203. Disclaimer of Liability	2-5
§	204. Severability	2-5
§	205. Right of Access	2-6
§	206. National Flood Insurance Program Eligibility	2-6
§	207. Multi-County Municipalities	2-6
§	208. Amendments	2-7
§	209. Effective Date	2-8
A	RTICLE 3. WATERSHED MANAGEMENT PERMIT REQUIREMENTS AND SUBMITTALS	3-1
§	300. General Requirements and Limitation	3-1
§	301. Permit Fees	3-2
§	302. Watershed Management Permit Application Submittal	3-3
§	303. Plan Set and Exhibits Submittal	3-7
§	304. Terms of Permit/Denial - Appeal3	-10
§	305. Construction Timeline Requirements and Approval of Plan Revisions	5-10
§	306. Record Drawings	5-11
§	307. Recordation and Obligations of a Watershed Management Permit	5-11
A	RTICLE 4. REQUIREMENTS FOR EROSION AND SEDIMENT CONTROL	.4-1
§	400. Erosion and Sediment Control General Requirements	4-1
§	401. Temporary Erosion and Sediment Control Requirements	4-1

§	402. Permanent Erosion Control Requirements	4-4
A	ARTICLE 5. REQUIREMENTS FOR STORMWATER MANAGEMENT	5-1
§	500. General Site Development and Stormwater Management Information	5-1
§	501. General Site Development and Stormwater Management Requirements	5-1
§	502. Runoff Requirements	5-2
§	503. Volume Control Requirements	5-5
§	504. Detention Requirements	5-8
§	505. Development and Redevelopment Tributary to Existing Detention Facilities	5-13
A	ARTICLE 6. REQUIREMENTS FOR FLOOD PROTECTION AREAS	6-1
§	600. Flood Protection Areas	6-1
§	601. Requirements for Floodplain, Floodway, and Flood Protection Elevation Determination	6-1
§	602. Requirements for Development within the Floodplain	6-3
§	603. Requirements for Wetland Boundary, Quality, and Buffer Width Determination	6-7
§	604. Requirements for Development Affecting the Function of Wetlands and Wetland Buffers	6-10
§	605. Wetland Banking	6-15
§	606. Riparian Environments Requirements	6-15
§	607. Requirements for Development Affecting the Function of Riparian Environments	6-17
A	ARTICLE 7. REQUIREMENTS FOR SEWER CONSTRUCTION	7-1
§	700. General Sewer Construction Requirements	7-1
§	701. Qualified Sewer Construction	7-2
§	702. Qualified Sewer Construction Requirements	7-3
A	ARTICLE 8. INFILTRATION / INFLOW CONTROL PROGRAM	8-1
§	800. Introduction	8-1
§	801. Scope and Goals	8-1
§	802. Applicability	8-2
§	803. General Requirements	8-2
§	804. Short Term Requirements	8-2
§	805. Long Term O&M Program	8-4
§	806. Annual Reporting	8-5
§	807. Non-Compliance	8-6

§	808. Administrative Proceedings: Notice of Non-Compliance	8-7
§	809. Administrative Proceedings: Show Cause before the Board of Commissioners	8-8
§	810. Notice of Show Cause	8-8
§	811. Show Cause Hearing and Imposition of Penalties by the Board of Commissioners	8-8
§	812. Legal and Equitable Relief	8-9
§	813. Injunctive Relief	8-10
§	814. Judicial Review	8-10
A	RTICLE 9. MAINTENANCE	9-1
§	900. General Maintenance Requirements	9-1
§	901. Permitted Facility Operation and Maintenance	9-1
§	902. Maintenance Requirements for Stormwater Projects with No Permittee	9-2
A	RTICLE 10. INSPECTIONS	10-1
§	1000. General	10-1
§	1001. Inspection Requirements to be met by Development	10-1
§	1002. Special Requirements for Qualified Sewer Construction	10-2
§	1003. Request for Final Inspection	10-3
A	RTICLE 11. VARIANCES	11-1
§	1100. Authority	11-1
§	1101. Petition for Variance	11-1
§	1102. Notice of Petition	11-2
§	1103. Standards	11-3
§	1104. Submission of Written Comments	11-4
§	1105. Determination by the District	11-5
§	1106. Conditions	11-6
A	RTICLE 12. PROHIBITED ACTS, ENFORCEMENT, AND PENALTIES	12-1
§	1200. Prohibited Acts	12-1
	1201. Administrative Proceedings: Notice of Violation	17-1
§		12 1
	1202. Administrative Proceedings: Show Cause Before the Board of Commissioners	
§		12-3

§	1205. Revocation of Watershed Management Permits12-	·6		
§	1206. Stop-Work Order12-	6		
§	1207. Additional Remedies for Flood Protection Areas12-	7		
§	1208. Legal and Equitable Relief12-	7		
§	1209. Injunctive Relief	.8		
A	RTICLE 13. APPEALS	·1		
§	1300. Right to Appeal13-	·1		
§	1301. Appeals to the Director of Engineering13-	·1		
§	1302. Appeals to the Board of Commissioners13-	2		
A	RTICLE 14. ADMINISTRATION14-	·1		
§	1400. Responsibility for Administration14-	·1		
§	1401. Role of the District14-	·1		
§	1402. Role of an Authorized Municipality14-	·2		
§	1403. Procedure for Authorization14-	4		
§	1404. District Oversight of Authorized Municipalities14-	.5		
§	1405. Representative Capacity14-	6		
Si	gnature Page			
Ap	opendix A Definitions			
A	Appendix B Watershed Specific Release Rates			
A	opendix C Legacy Sewer Permit Ordinance and Manual of Procedures for the Administration of the Sewer Permit Ordinance			
A	Appendix D U.S. Army Corps of Engineers Watershed Services Areas			
A	Appendix E Watershed Planning Areas			
A	opendix F Permit Fees			

Appendix G Existing Intergovernmental Agreements

# **ARTICLE 1. AUTHORITY AND PURPOSE**

#### § 100. Statutory Authority

- 1. This **Ordinance** shall be known and may be cited as the Watershed Management Ordinance (**Ordinance**).
- 2. The Metropolitan Water Reclamation District of Greater Chicago (District) promulgates this Ordinance pursuant to its authority to adopt ordinances regulating sewers tributary to the District's water reclamation <u>plantsfacilities</u>, regulating floodplain and stormwater management, and governing the location, width, course, and release rate of all stormwater runoff channels, streams, and basins in Cook County, over which the District has jurisdiction, in accordance with the adopted Cook County Stormwater Management Plan (CCSMP). The statutory authority for this Ordinance is contained in 55 ILCS 5/5-1062.1, 70 ILCS 2605/1 *et seq.*, and particularly 70 ILCS 2605/7f, 70 ILCS 2605/7h, 70 ILCS 2605/12, as well as other applicable authority, all as amended from time to time.
- 3. An **authorized municipality**, as defined in <u>Article 14</u> of this **Ordinance**, may adopt this **Ordinance** pursuant to its authority to adopt ordinances regulating **floodplain** and **stormwater** management and governing the location, width, course, and release rate of all **stormwater runoff** channels, streams, and basins in the **authorized municipality**, over which the **authorized municipality** has jurisdiction. The statutory authority for an **authorized municipality** to adopt this **Ordinance** is contained in the Illinois Municipal Code, 65 ILCS 5/1 *et seq.*, as well as other applicable authority, all as amended from time to time.

## § 101. Cook County Stormwater Management Plan

The **District's Board of Commissioners** adopted the CCSMP on February 15, 2007. This **Ordinance** is a component of the countywide **stormwater** management program presented in the CCSMP. Other components of the countywide **stormwater** management program include the **development** of Detailed Watershed Plans (**DWPs**) for the major **watersheds** of **Cook County**. The CCSMP and **DWPs** are available on the **District's** website, www.mwrd.org.

## §102. Considerations

The **District** has considered numerous factors in the creation of this **Ordinance**, including, but not limited to:

- 1. Inappropriate **floodplain** uses and **development** have increased **flood** risk, **flood** damage, and environmental degradation;
- 2. It is necessary to consider **stormwater** management on a **watershed** basis;

- 3. Cook County lands drain poorly due to generally flat topography and soils of low permeability;
- 4. Many land **development** practices alter the natural hydrologic balance of **Cook County** streams;
- 5. **Wetlands** play an essential role in **flood** storage, **floodplain** management, **sediment** control, and water quality enhancement;
- 6. **Riparian environments** may be effective in reducing flow rates and volumes in addition to providing stream bank **erosion** protection and water quality enhancements;
- 7. Many **stormwater facilities** are not adequately maintained;
- 8. While the **District** has required **stormwater** detention in **separate sewer areas** since 1972 via the **Sewer Permit Ordinance**, **flooding** continues to be a concern in **Cook County** due to the increased volume and rate of **stormwater runoff** resulting from continued **development**;
- 9. **Stormwater** detention requirements for new **developments** alone do not address the impacts of transportation and other improvements; and
- 10. Infiltration and inflow contributes to **basement backups**, **sanitary sewer** overflows, and excessive flows to the **District's water reclamation facilities**.

#### § 103. Purposes of this Ordinance

The purpose of this **Ordinance** is to effectuate the purposes and intent of the Metropolitan Water Reclamation District Act (70 ILCS 2605/1 *et seq.*) by:

- 1. Protecting the public health, safety, and welfare, and reducing the potential for loss of property due to **flood** damage;
- 2. Managing and mitigating the effects of urbanization on **stormwater** drainage throughout **Cook County**;
- 3. Protecting existing and new **development** by minimizing the increase of **stormwater runoff** volume beyond that experienced under existing conditions and by reducing peak **stormwater** flows;
- 4. Promoting responsible land use practices in **Cook County**, particularly within **floodplains** and **floodways**;
- 5. Protecting existing water resources, including lakes, streams, **floodplains**, **wetlands**, and **groundwater** from detrimental and unnecessary modification in order to maintain their beneficial functions;
- 6. Reducing or mitigating the environmentally detrimental effects of existing and future

runoff in order to improve and maintain water quality;

- 7. Preserving and enhancing existing **riparian environments**;
- 8. Controlling **erosion** and the discharge of **sediment** from all sources including, but not limited to, **stormwater facilities**, **waterways**, **developments**, and construction sites;
- 9. Requiring appropriate and adequate provisions for site **runoff** control;
- 10. Requiring consistency in **stormwater** management activities within and among the units of government having **stormwater** management jurisdiction;
- 11. Ensuring future **development** in the **floodplain** does not adversely affect **floodplain** environments or increase the potential for **flood** damage;
- 12. Requiring regular, planned maintenance of stormwater management facilities;
- 13. Encouraging control of **stormwater** quantity and quality at the most site-specific or local level;
- 14. Establishing uniform and minimum countywide **stormwater** management regulations while recognizing and coordinating with **stormwater** programs effectively operating within **Cook County**;
- 15. Requiring strict compliance with and enforcement of this **Ordinance**;
- 16. Meeting the **floodway** permitting requirements of the Illinois Department of Natural Resources, Office of Water Resources, delineated in the Rivers, Lakes, and Streams Act (615 ILCS 5/18g);
- 17. Complying with Meeting or exceeding the rules and regulations of the National Flood Insurance Program (NFIP) for development thereby making federally subsidized flood insurance available;
- 18. Protecting the ability of the **District's** sewerage systems, intercepting sewers, **TARP structures**, **sewage** disposal and treatment plants, works and facilities to perform the functions for which they were designed;
- 19. Controlling the nature, volume, and manner of discharge into the **District's** sewerage systems, intercepting sewers, **TARP structures**, **sewage** disposal and treatment plants, works, and facilities;
- 20. Maintaining stable operation of the **District's** sewerage systems, intercepting sewers, **TARP structures**, **sewage** disposal and treatment plants, works, and facilities;
- 21. Reducing infiltration and inflow into the **District's** sewerage systems, intercepting sewers, **TARP structures**, **sewage** disposal and treatment plants, works, and facilities; and

22. Protecting waters within **Cook County** so as to preserve the public health.

## § 104. Relationship to the Sewer Permit Ordinance and Manual of Procedures

- 1. **Permittees** and **co-permittees** that have **Sewerage System Permits** issued prior to the effective date of this **Ordinance** shall retain all rights, obligations and liabilities under the **Sewer Permit Ordinance** and the Manual of Procedures for the Administration of the Sewer Permit Ordinance (**Manual of Procedures**) as they existed prior to their repeal.
- 2. Proposed development for which a complete Sewerage System Permit application has been accepted by the District prior to the effective date of this Ordinance will retain all rights, obligations and liabilities under the Sewer Permit Ordinance and the Manual of Procedures as they existed prior to their repeal.
- 3.2. Effective May 1, 2014, tThe Sewer Permit Ordinance and its companion ordinance, the Manual of Procedures, werewill be repealed effective May 1, 2014. (See District Ordinance repealing the Sewer Permit Ordinance and the Manual of Procedures for the Administration of the Sewer Permit Ordinance, April 17, 2014).
- 4.3. The requirements <u>related to the regulation, permitting, and enforcement of for</u> **qualified** sewer construction are now contained in <u>Article 7</u> of this **Ordinance**.

# **ARTICLE 2. APPLICABILITY AND GENERAL PROVISIONS**

#### § 200. Scope of Regulation

- 1. This **Ordinance** applies to all **development** within the boundaries of **Cook County**, Illinois and **qualified sewer** construction within the **District**'s corporate boundaries or service agreement areas, over which the **District** has jurisdiction as described in §100.2 of this **Ordinance**, including those **developments** projects under the control of any governmental entity, agency, or authority.
- 2. Any **person** proposing a **development**-**project** that falls under any of the categories set forth in §201 of this **Ordinance** shall obtain a **Watershed Management Permit** prior to **development** the start of the **project**.
- 3. The requirements for sewer construction contained within <u>Article 7</u> of this **Ordinance** supersede the requirements of the repealed **Sewer Permit Ordinance** and the **Manual of Procedures**, which make up <u>Appendix C</u> of this **Ordinance**. Any **person** proposing to install **qualified sewer construction** within the **District**'s corporate limits or service agreement areas, as detailed under <u>Article 7</u> of this **Ordinance**, shall obtain a **Watershed Management Permit** prior to commencing sewer work.
- 4. The provisions of this **Ordinance** shall <u>not</u> apply to any of the following:
  - A. Agriculture and gardening activities that do not involve filling, grading, or construction of levees;
  - B. Structures and land uses existing as of the effective date of this Ordinance, except when redevelopment occurs;
  - B.C. Projects solely within Lake Michigan, certified by a Professional Geologist or Structural or Professional Engineer, licensed in the State of Illinois, that has obtained approval from the Corps and IDNR-OWR and does not include qualified sewer-construction;
  - C. Proposed development with an active Sewerage Systems Permit issued prior to the effective date of this Ordinance, which has not been fully constructed by the effective date of this Ordinance. Stormwater management provisions for such development shall conform to the approved plans and specifications of the issued Sewerage System Permit and shall not result in any increase in impervious area over the amount specified by the Sewerage System Permit;

- D. Proposed development for which a complete Sewerage System Permit application has been accepted by the District prior to the effective date of this Ordinance. Any such Sewerage System Permit application shall be subject to the Sewer Permit Ordinance and Manual of Procedures effective at the time the application was made. A complete Sewerage System Permit application is considered accepted by the District upon actual receipt by the District and is minimally composed of the following:
  - (1) Complete and executed Sewerage System Permit forms consisting of Schedules A, B, C, and D where stormwater detention is required;
  - (2) Sewerage System Permit fee paid in full;
  - (3) Plan drawings signed and sealed by a Professional Engineer; and
  - (4) Permit documents signed by the **permittee** and **co-permittee**;
- E.D. **Development** <u>Projects</u> within the corporate boundaries of the City of Chicago, Illinois except for any of the following:
  - New or reconstructed sewers, drainage, or outfalls to waterways or Lake Michigan; and
  - (2) Stormwater discharges directly to District property; and
  - (3)(2) Direct connections to **District** interceptors, **TARP structures**, facilities, or **District** property;
- F.E. Development\_Projects activities-listed in §201.1, §201.2.E, and §201.2.F of this Ordinance that are within the corporate boundaries of a multi-county municipality, which has adopted and currently enforces the stormwater ordinance of a contiguously adjacent Illinois county subject to the requirements of §207 of this Ordinance;
- G.F. <u>Development activitiesProjects</u> listed solely in §201.1 of this Ordinance that are undertaken by state or federal agencies (e.g. IDOT, Illinois Tollway Authority, or the Corps);
- H.G. **Development** activities Projects listed solely in §201.1 of this Ordinance that are undertaken as a flood control project; or
- **H**. **Development Projects** undertaken by the **District**.

5. Existing **structures** that do not conform to the requirements of this **Ordinance** shall not be substantially improved, replaced, or enlarged in any manner unless such <del>substantial</del> improvements, replacements, or enlargements conform to the requirements of this **Ordinance**.

#### § 201. Applicability

- 1. A Watershed Management Permit from either the District or an authorized municipality shall be required for any of the following development activities projects:
  - A. **Development** within a **Flood Protection Area**;
  - B. **Development** with an **indirect wetland impact**;
  - C. **Development** of residential **buildings** within 100-feet of the **regulatory floodplain**<del>, excluding non substantial improvements to a single family home</del>; and
  - D. **Development** disturbing moregreater than 0.5 acre, unless the development solely involves one or more of the following:
    - (1) Single-family home development located outside of flood protection areas;
    - (1)(2) Installation, renovation, or replacement of a septic system, potable water service line, or other utility to serve an existing **structure**, provided that the area is restored to existing grade and vegetative cover is restored;
    - (2)(3) Excavation in public rights-of-way or public utility easements, outside of flood protection areas, for the purpose of installing or maintaining utilities other than qualified sewer-construction, provided that the area is restored to existing grade and vegetative cover is restored. Utility excavation not requiring a Watershed Management Permit must install and maintain adequate sediment and erosion control;
    - (3)(4) Maintenance activities, repair, or at-grade in-kind replacement of existing lawn areas not otherwise requiring a Watershed Management Permit, provided that the area is restored to existing grade and vegetative cover is restored; or
    - (4)(5) Maintenance activities, repair, or in-kind replacement of existing impervious areas including, but not limited to, roadways or parking lots not otherwise requiring a Watershed Management Permit.
- A Watershed Management Permit from the District shall be required for any of the following development activities projects:

- A. **Development** <u>Qualified sewerproposing sewers, drainage, or detention</u> <u>with</u>in a combined sewer areas tributary to either a combined sewer or a waterway;
- B. Permittees or co-permittees proposing qQualified sewer construction within the District's corporate boundaries limits or service agreements areas;
- C. **Development** proposing a dDirect connections to **District** interceptors, reservoirs, facilities, or **TARP structures**;
- D. **Development** proposing nNew or reconstructed sewer, drainage, or outfalls to the waterways or Lake Michigan, within Cook County;
- E. Development proposing rReconfiguration of existing major or minor stormwater systems which that alters the service area of a District permitted detention facility; and
- F. <u>Development proposing mM</u>odifications to the <u>outlet</u> control structure or storage volume of a District permitted detention facility;
- G. Development discharging stormwater directly to District property; and
- H. Non-residential development on septic systems or private treatment systems proposing a connection to a sanitary sewer.
- 3. **Development** located within the City of Chicago that proposes a direct or indirect connection to **District** interceptors, reservoirs, facilities, or **TARP structures** or new or reconstructed sewers, drainage, or detention outfalls to **waterways** or to Lake Michigan shall obtain a **facility connection authorization**.

	ActivityProject	Regulated Area	Permitting Authority	Section	
ivities	Development disturbing more greater than 0.5 acre*	Cook County Except City of Chicago	District or Authorized Municipality	§ 201.1.D	
Development Activities	Reconfiguration of existing <b>major</b> or <b>minor stormwater</b> <b>systems</b> which that alters the service area of a <b>District</b> permitted <b>detention facility</b>	Cook County Except City of Chicago	District	§ 201.2.E	
	Modifications to a <b>District</b> permitted <b>detention facility</b>	Cook County Except City of Chicago	District	§ 201.2.F	
Areas	Development within a flood protection area	Cook County Except City of Chicago	District or Authorized Municipality	§ 201.1.A	
Flood Protection Areas	Indirect impacts to a <b>wetland</b>	Cook County Except City of Chicago	District or Authorized Municipality	§ 201.1.B	
	Development of residential buildings within 100-feet of the regulatory floodplain <del>, excluding non substantial</del> improvements to a single family home	Cook County Except City of Chicago	District or Authorized Municipality	§ 201.1.C	
d Sewer <del>uction</del>	Sewers, drainage, or detention in <b>combined sewer</b> areas tributary to <b>combined sewers</b> or <b>waterways</b>	<b>District</b> Corporate Limits or Service Areas Except City of Chicago	District	§ 201.2.A	
Qualified Sewer <del>Construction</del>	Qualified sewer construction including lift stations	<b>District</b> Corporate Limits or Service Areas Except City of Chicago	District	§ 201.2.B	
District Impacts	Direct connections to <b>District</b> interceptors, reservoirs, facilities, or <b>TARP Structures</b>	Entire <b>Cook County</b> Including City of Chicago⁺	District	§ 201.2.C & <del>§ 201.3</del>	
	Stormwater discharges directly to District Property	Entire Cook County Including City of Chicago+	District	<del>§ 201.2.G</del> & <del>§ 201.3</del>	
	New or reconstructed <del>sewers, drainage, or detention</del> outfalls to waterways or Lake Michigan	<b>Cook County</b> Including City of Chicago⁺	District	§ 201.2.D & <del>§ 201.3</del>	

# ARTICLE 2. APPLICABILITY AND GENERAL PROVISIONS

#### § 202. Interpretation

- 1. This **Ordinance** shall be liberally construed to protect the health, welfare, safety, and environment of the residents of **Cook County** and to effectuate the purposes of this **Ordinance** and enabling legislation.
- 2. Nothing contained in this **Ordinance** shall be understood to imply consent, licensing, or permission to locate, construct, or maintain any **structure**, site, or facility, nor to carry on any trade, industry, occupation, operation, or activity.
- 3. When provisions of this **Ordinance** differ or conflict with any other applicable statute, law, ordinance, regulation, or rule, the more stringent provisions shall apply.
- 4. The provisions of this **Ordinance** are cumulative and shall be considered additional limitations on all other laws and ordinances previously approved, or that may hereafter be approved, and that concern any subject matter included in this **Ordinance**.

#### § 203. Disclaimer of Liability

- 1. The degree of **flood** protection provided by this **Ordinance** is considered reasonable for regulatory purposes and is based on engineering experience and scientific methods of study.
- 2. This **Ordinance** does not warrant that areas outside the delineated **floodplain** or permitted **developments**-projects within the delineated **floodplain** will be free from **flooding** and associated damages.
- 3. This **Ordinance** shall not be construed or applied in any manner to create liability on the part of, or a cause of action against, the **District**, any **municipality**, or any elected official, officer, agent, or employee thereof, for any damage or injury to **person** or property resulting from reliance on the provisions of this **Ordinance** or from reading or interpreting any map that is part of this **Ordinance**.
- 4. The design and supplementary design requirements contained herein do not replace nor substitute sound engineering practice.

#### § 204. Severability

- 1. The provisions of this **Ordinance** shall be severable in accordance with the following:
  - A. If any court of competent jurisdiction shall adjudge any provision of this **Ordinance** invalid, such judgment shall not affect any other provisions of this **Ordinance**; and

- B. If any court of competent jurisdiction shall adjudge invalid the application of any provision of this Ordinance to a particular parcel of land, a particular structure, or a particular developmentproject, such judgment shall not affect the application of said provisions to any other parcel of land, structure, or developmentproject.
- 2. All such unaffected provisions of this **Ordinance** shall remain in full force and effect.

#### § 205. Right of Access

- 1. Representatives of the District may, at all reasonable times during regular business hours or upon notice, enter upon any <u>development-project</u> subject to this Ordinance for the purpose of conducting periodic inspections to ensure compliance with this Ordinance or with a Watershed Management Permit issued thereunder. The scope of the inspection, including reviewing and copying of records, is limited to determining whether the <u>development-project</u> is in compliance with all requirements and conditions of this Ordinance and/or Watershed Management Permit.
- 2. The **District** may periodically inspect any mitigation measure at reasonable times and such inspection shall be limited to determining whether the **development**\_project\_is in compliance with all requirements and conditions of this **Ordinance** and/or a **Watershed Management Permit**.
- 3. An inspection may also be conducted in accordance with <u>Article 10 or Section</u> §1201.5 of this **Ordinance**.

## § 206. National Flood Insurance Program Eligibility

- 1. This **Ordinance** does not repeal any county/municipal ordinance or resolution passed in order to establish eligibility for the National Flood Insurance Program (**NFIP**).
- 2. This **Ordinance** is not intended to supplement, replace, or remove any responsibility that either **Cook County** or a **municipality** may have to maintain eligibility and good standing in the **NFIP**. Proper administration and enforcement of the **NFIP** within participating **municipalities** and counties is a requirement of the **NFIP**.
- Floodplain requirements included in <u>Article 6</u> of this Ordinance meet or exceed the NFIP requirements as set forth under the Code of Federal Regulations (44 C.F.R.§ 59-60) for development. as set forth under the Code of Federal Regulations (44 C.F.R.§ 59-60), This Ordinance does not encompass all NFIP requirements for a municipality to maintain a compliant NFIP ordinance.

#### § 207. Multi-County Municipalities

- 1. A **multi-county municipality** may adopt and enforce one of the following ordinances of an adjacent county if the **municipality** has corporate area within that county:
  - A. The DuPage County Countywide Stormwater and Flood Plain Ordinance, as amended from time to time by the DuPage County Board;
  - B. The Kane County Stormwater Ordinance, as amended from time to time by the Kane County Board;
  - C. The Lake County Watershed Development Ordinance, as amended from time to time by the Lake County Board;
  - D. The McHenry County Stormwater Management Ordinance, as amended from time to time by the McHenry County Board; or
  - E. The Will County Stormwater Management Ordinance, as amended from time to time by the Will County Board.
- 2. A Watershed Management Permit shall not be required from the District for any development activity specified in §201.1, §201.2.E, and §201.2.F of this Ordinance within a multi-county municipality, in which the multi-county municipality elects to adopt an adjacent county's ordinance as specified in §207.1 of this Ordinance and satisfies all of the following requirements:
  - A. Has the authority to adopt an adjacent county's ordinance;
  - B. Retains qualified staff per the adopted ordinance;
  - C. Enters into an intergovernmental agreement with the **District**; and
  - D. Administers and enforces the adopted ordinance per the requirements of the adopted ordinance.
- A multi-county municipality that has satisfied §207.2 and entered into an intergovernmental agreement with the District is still required to obtain a Watershed Management Permit from the District for all development activities projects specified in §201.2.A<sub>-</sub>, B, C, D, G, and H of this Ordinance.
- 4. A Watershed Management Permit shall be required from the District for all development activities projects specified in §201.1 and §201.2 of this Ordinance within a multi-county municipality that has not entered into an intergovernmental agreement with the District.

#### §208. Amendments

Amendments to this **Ordinance** shall become effective when adopted by the **District's Board of Commissioners**.

#### § 209. Effective Date

This **Ordinance** shall be effective on May 1, 2014.

[This page is intentionally blank.]

## ARTICLE 3. WATERSHED MANAGEMENT PERMIT REQUIREMENTS AND SUBMITTALS

#### § 300. General Requirements and Limitation

1. The **District** shall establish permit fees, which are contained in <u>Appendix F</u> of this **Ordinance**. Fees shall be based upon the costs the **District** incurs for all aspects of the permitting process, including inspections.

#### 2.1. The issuance of a Watershed Management Permit does not:

- A. <u>Convey any property rights or any exclusive privilege;</u>
- B. <u>Authorize any injury to private property or invasion of private rights; or</u>
- C. <u>Release the **permittee** or **co-permittee**applicant</u> from liability for damage to **persons** or property resulting from the work covered by the permit.
- 3.2. The Watershed Management Permit <u>application and plan set</u> submittals shall <u>be</u> <u>certified</u>include an opinion by a Professional Engineer, <u>indicating</u> that the technical submittal meets the criteria required by this Ordinance. In addition:
- 4. The site stormwater plan shall include the signature and seal of a Professional Engineer;
- 5. The design of stormwater facilities, calculations for the determination of the 100-year floodplain and regulatory floodplain, and calculations of the impact of development shall meet the standards of this Ordinance and shall be prepared, signed, and sealed by a Professional Engineer;
- 6. If wetlands are located on the site or within one hundred (100) feet of the site, a survey locating the wetland in plan view, including the wetland buffer in accordance with §603 of this Ordinance, shall be signed and sealed by a Professional Engineer or a Professional Land Surveyor; and
- 7. If riparian environments, in accordance with §606 of this Ordinance, are located on the site or within one hundred (100) feet of the site, a survey in plan view of the channel or stream and associated riparian environment shall be signed and sealed by a Professional Engineer or a Professional Land Surveyor.
- 8.3. The Watershed Management Permit application shall include the name(s), legal address(es), and original signature(s), and legal address(es) of the applicants co-permittee(s), permittee, and of the owner(s) of the land, attesting to the understanding of the requirements and intent to comply with this Ordinance, according to the following;

- A. <u>For parcelsprojects</u> located within a municipality's corporate limits, both the permittee and co-permittee(s) and permittee must sign the Watershed Management Permit application:
- B. For parcelsprojects located in unincorporated areas, the co-permittee(s) must sign the permit application and the permittee (Cook County) is requested to sign the permit application. If the permittee refuses to sign the Watershed Management Permit, it should\_decline in writing, and tThe co-permittee must comply with the following requirements;
  - (1) For projects which include qualified sanitary sewer work without a permittee, the Watershed Management Permit may be issued under a sole permittee status, and must demonstrate all of the following:
    - (a) The area to be served is outside the jurisdiction of any local sanitary district, township, or public utility company which is certified for such service;
    - (b) The facilities to be served are for the sole and exclusive use of the property **owner**, and no sewer extension is contemplated for other private users;
    - (a)(c) Evidence of responsibility, as determined by the District's Board of Commissioners;
    - (b) <u>The facilities to be served are for the sole and exclusive use of the</u> property **owner**, and no sewer extension is contemplated for other <u>private users</u>;
    - (c) <u>The area to be served is outside the jurisdiction of any local sanitary</u> <u>district or public utility company certified for such service</u>;
    - (d) <u>Compliance with the administrative requirements</u> as outlined in the TGM-; and
    - (d)(e) The permit must be recorded with the Cook County Recorder of Deeds according to §307 of this **Ordinance**.
  - (2) For projects that involve stormwater management\_development\_without a permittee, the Watershed Management Permit may be issued without sole permittee status, and co-permittee must adhere to the additional maintenance requirements in §902 of this Ordinance. The permit must be recorded with the Cook County Recorder of Deeds according to §307 of this Ordinance.

- 9. All required topographic information shall be tied to the North American Vertical Datum of 1988 based on national map standard accuracy.
- 10.4. Prior to commencing construction, the co-permitteeapplicant shall secure all appropriate approvals from local, state, regional, and federal, state, and regional authorities or their designee, including, but not limited to, OWR, the Corps, IEPA, and FEMA.
- <u>11.5.</u> <u>Co-permitteesApplicants</u> proposing runoff at a location on or adjacent to holdings or property of Forest Preserve District of Cook County (FPD) shall contact FPD for review of the proposed work to determine stormwater impacts to FPD property and methods to reduce or eliminate any adverse impacts. Refer to the TGM for further details.
- 12. The issuance of a Watershed Management Permit does not:
  - A. Convey any property rights or any exclusive privilege;
  - B. Authorize any injury to private property or invasion of private rights; or
  - C. Release the **permittee** or **co-permittee** from liability for damage to **persons** or property resulting from the work covered by the permit.
- 13.6. Either the District or relevant authorized municipality shall make the final determination that all pertinent information is submitted by the co-permitteeapplicant to allow for Watershed Management Permit review and/or issuance. Additional information or calculations may be requested from the co-permitteeapplicant by either the District or authorized municipality to ensure compliance with this Ordinance.
- 7.Any error or omission in the approved Watershed Management Permit documents shall<br/>not relieve the applicant from any requirement of this Ordinance.
- 14. Both the Cook County Land Bank Authority and the South Suburban Land Bank and Development Authority offer opportunities for the District to work with neighborhoods, Cook County, and local governments to determine neighborhood level best practices for stormwater and flood mitigation management that can be combined with both the Cook County Land Bank Authority's mission and the South Suburban Land Bank and Development Authority's mission to return vacant and abandoned homes and land back into productive and sustainable community assets.

## § 301. Permit Fees

1. <u>The District shall establish a schedule of permit fees in accordance with the provisions of</u> <u>this Ordinance</u>, which may be amended from time to time. The Schedule of permit fees <u>is included in Appendix F of this Ordinance</u>.

- 2. <u>An authorized municipality may establish a schedule of permit fees in accordance with</u> the provisions of this **Ordinance**, which may be amended from time to time.
- 3. <u>Fees shall be based upon the costs either the **District** or **authorized municipality** incurs for all aspects of the permitting process, including, but not limited to, review of permit applications and inspections.</u>
- 4. <u>A co-permittee</u>The applicant shall pay all relevant permit fees at the time of application for a Watershed Management Permit. Permit fees shall be refunded if the permit application is cancelled subject to the conditions of §1401.3 of this Ordinance. Base fees, and other completed review fees, are considered non-refundable. See Appendix F of this Ordinance for a schedule of permit fees.

## § 302. Watershed Management Permit Application-and Submittals

The **Watershed Management Permit** application and submittal shall include <u>the</u> permit <u>application</u> schedules A, B, and C, and all of the following when applicable:

- 1. The name(s), original signature(s), and legal address(es) of the **co-permittee(s)**, **permittee**, and of the **owner(s)** of the land, according to the following;
- For parcels located within a municipality's corporate limits, both the co-permittee(s) and permittee must sign the Watershed Management Permit application;
- 3. For parcels located in unincorporated areas, the co-permittee(s)-must sign the permit and the permittee (Cook County) is requested to sign the permit. If the permittee refuses to sign the Watershed Management Permit, it should decline in writing, and the copermittee must comply with the following requirements;
- 4. For projects which include qualified sanitary sewer work without a permittee, the Watershed Management Permit may be issued under a sole permittee status, and must demonstrate all of the following:
  - A. Evidence of responsibility, as determined by the District's Board of Commissioners;
  - B. The facilities to be served are for the sole and exclusive use of the property owner, and no sewer extension is contemplated for other private users;
  - C. The area to be served is outside the jurisdiction of any local sanitary district or public utility company certified for such service;
  - D. Compliance with the administrative requirement as outlined in the **TGM**.

- 5. For projects that involve stormwater management without a permittee, the Watershed Management Permit may be issued without sole permittee status, and must adhere to the additional maintenance requirements in §902 of this Ordinance. The permit must be recorded with the Cook County Recorder of Deeds according to §309 of this Ordinance.
- The common address and legal description of the site where the development will take place;
- **7.1.** A general narrative description of the proposed **development-project** that shall include:
  - A. <u>The common address and legal description of the siteproperty holdings where the</u> <u>developmentproject</u> will take place;
  - B. Type of developmentProject type, which includes Single-Family Homes, Residential Subdivisions, Multi-Family Residential, Non-Residential, Right-of-Way, and Open Space;
  - C. <u>Size of the Total parcel or site property holdings where the project will take place;</u>
  - D. Size of the proposed projectarea under development;
  - D.E. <u>A statement of opinion</u>A statement from by either a Professional Engineer or <u>Wetland Specialist</u> when flood protection areas are not present withineither denying or acknowledging the presence of flood protection areas:
    - (1) <u>Within t</u>The project area of the development;
    - (2) <u>On tThe parcel or site</u>property holdings; or
    - (3) <u>100 feet beyond the area of the **development**project area, including areas not located<u>-if not included</u> within the **site**property holdings<u>:</u>.</u>
- 8. Affidavit(s) signed by the **co-permittee(s)** attesting to:
  - A. The understanding of the requirements of and intent to comply with this Ordinance;
  - B. Disclosure of property interests (Schedule K) stating the aggregate total area of said property and all other lands contiguous to said property in which the owner holds an interest less than the thresholds stipulated under Table 2 in <u>Article 5</u> of this Ordinance; and
  - C. Acknowledgement of Schedule L, which provides notice that any parcel areas not being developed under a Watershed Management Permit must comply with detention requirements if future development occurs.

- 9. A statement of opinion by either a Professional Engineer or Wetland Specialist-either denying or acknowledging the presence of flood protection areas:
  - A. Within the area of the **development**;
  - B. On the site;
  - C. 100 feet beyond the area of the **development** if not included within the **site**; and
  - D. The appropriate submittals identified in this Article if the statement acknowledges the presence of **flood protection areas**;
- 10. Copies of other permits or permit applications as required, including any FEMA LOMAs, LOMRs, LOMRs, LOMRs, and CLOMRs;
- 2. The following submittals, as detailed in Article 3 of the TGM, for any development requiring a Watershed Management Permit:
  - A. The Erosion and Sediment Control Submittal, including: specified in §302 of this Ordinance for any development requiring a Watershed Management Permit;
    - (1) Schedule P signed by the co-permittee; and
    - (1)(2) <u>A narrative of the erosion and sediment control plan that describes all</u> measures appropriate for the <u>developmentproject</u> such that all the requirements of Article 4 of this **Ordinance** are met. <u>This plan shall</u> include:
  - B. The Stormwater Management Submittal, including: specified in §303 of this Ordinance for any development requiring a Watershed Management Permit;
    - (1) The applicable Schedule D or Schedule D-Legacy with applicable supporting calculations, signed and sealed by a **Professional Engineer**;
    - (2) <u>The site-runoff plan for the development that describes all measures</u> <u>appropriate measures necessary to meet the requirements of §502 of this</u> <u>Ordinance:</u> This plan shall include:
    - (3) <u>A volume control plan that describes all measures appropriate for the</u> <u>development in accordance with §503 of this Ordinance;</u>. This plan shall <u>include:</u>
    - (4) <u>A detention facility plan that describes all measures appropriate for the development in accordance with §504 or §505 of this Ordinance;</u> <u>This plan shall include:</u>

- (5) Schedule K (Disclosure of <u>pProperty iInterests-(Schedule K</u>), signed and notarized by the <u>applicant</u> and Notary Public, respectively, if<u>-stating</u> the aggregate total area of <del>said</del> property and all other lands <u>contiguous</u> to said property in which the <u>ownerapplicant</u> holds an <u>interest</u> has <u>property</u> <u>interest</u> is less than the <u>stormwater</u> detention threshold<del>s</del> stipulated under Table 2 in §501<u>Article 5</u> of this <u>Ordinance</u>; and
- (6) <u>Acknowledgement of Schedule L (Notice of Requirements for Stormwater Detention), signed and notarized by the applicant and Notary Public, respectively, for property holdings requiring detention in which there are, which provides notice that any previously undeveloped parcel property holdings areas-not being developed under a Watershed Management Permit not included in the detention calculations must comply with detention requirements if future development occurs.</u>
- B.C. The Floodplain Submittal specified in §304 of this Ordinance for development associated with a floodplain and/or floodway designated in §601 of this Ordinance, including:
  - (1) Schedule H and applicable supporting calculations, signed and sealed by a **Professional Engineer**;
  - (1)(2) <u>A narrative description of the proposed developmentproject</u> within the limits of the regulatory-floodplain and regulatory-floodway, ;<u>A narrative</u> discussion and details of floodproofing measures including material specifications, construction methods, and calculations;
  - (3) <u>A determination of the BFE and FPE, including the source of the</u> <u>determination, in accordance with §601.4 and §601.9 of this Ordinance;A</u> <u>determination of the FPE, including the source of the determination, in</u> <u>accordance with §601.9 of this Ordinance;</u>
  - (4) A copy of the Cook County FIS Floodway Data Table, if available; and
  - (2)(5) <u>Revisions to FIRM(s) including all hydrologic and hydraulic calculations,</u> modeling, and all CLOMR/LOMR applications;
  - (3)(6) Floodplain fill and compensatory storage calculations in accordance with §602.5, §602.6, and §602.7 of this Ordinance-that shall include:; and
  - (7) <u>For development in the regulatory floodway, the following c</u>Calculations or analyses that shall be submitted to demonstrate compliance with §602.22 of this Ordinance: for development in the floodway.

- D. The **Wetland** Submittal specified in §305 of this **Ordinance** for any **development** associated with a **wetland** designated in §603 of this **Ordinance**, including:
  - (1) Schedule W, signed by a **Wetland Specialist**;
  - (4)(2) Copies of the following forms of correspondence from the Corps:
    - (a) <u>A Corps jJurisdictional dDetermination from the Corps indicating</u> that the impacted wetland is not under the jurisdiction of the <u>Corps; or</u>
    - (b) <u>A Letter of No Objection stating that no permit from the **Corps** is <u>necessary; and</u></u>
    - (c)(b) If required by the **Corps**, a Section 404 permit application, all associated correspondence, and a copy of the completed joint application form (NCR Form 426, "Protecting Illinois Waters") signed by the **co-permittee**applicant;
  - (5)(3) The isolated wetland submittal for a standard isolated wetland that includes contiguous isolated waters is less than one-tenth of an acre (0.10 acre) in aggregate; shall include the following:
  - (6)(4) The isolated wetland submittal for a high quality isolated wetland or a standard isolated wetland greater than or equal to or greater than onetenth of an acre (0.10 acre) in aggregate; shall contain the following:
  - (7) <u>An isolated wetland delineation report containing the following:</u>
  - (8) <u>A delineation of the **wetlands**</u> consistent with the requirements for **wetland** delineation provided in §603 of this **Ordinance**;, including
  - (9) <u>A statement indicating date of boundary verification by the **District**;</u>
  - (10)(5) <u>Aall Corps</u> "Routine Wetland Determination Data Form(s);" and
  - (11) <u>Mapping products in accordance with §308 of this **Ordinance**;</u>
  - (12)(6) If wetland mitigation is required, a wetland mitigation document shall be developed in accordance with §604 of this Ordinance.; and. This document shall include:
- E. The Riparian Environment Submittal specified in §306 of this Ordinance for any development associated with a riparian environment designated in §606 of this Ordinance, including;

- (13)(1) Either Schedule H or Schedule W, signed by a **Professional Engineer** or Wetland Specialist, respectively;
- (14)(2) A delineation of the riparian environments in accordance with §606.2 of this Ordinance;
- (15)(3) If mitigation is required, a riparian environment mitigation document must be developed in accordance with §607 and a plan in accordance with §303.2.N of this Ordinance.;
- (16)(4) For impacts to a Jurisdictional Waters of the U.S., provide a copycopies of oneany of the following forms of correspondence from the Corps:
  - (a) <u>A Jurisdictional Determination from the Corps indicating that the</u> <u>impacted waters are isolated;</u>
  - (b)(a) A Letter of No Objection stating that no permit is necessary; or
  - (c)(b) A Section 404 permit application from the Corps, all associated correspondence and a copy of the completed joint application form (NCR Form 426, "Protecting Illinois Waters") signed by the copermittee applicant or agent.;
- (17)(5) For channel relocation, include documentation indicating that the length of the mitigated channel is greater than or equal to or greater than the length of the disturbed channel.; and
- C.F. The Qualified Sewer Construction Submittal specified in §307 of this Ordinance for any development associated with qualified sewer construction, as designated in Article 7 of this Ordinance, including:
  - (1) Schedules A, B, and C;
  - (2) Schedule E and applicable supporting calculations for new, reconstructed, or modified public lift stations and/or forcemains;
  - (3) Schedules F and G and applicable supporting documentation for onsite treatment or pre-treatment of **industrial wastes**;
  - (4) Schedule J, signed and notarized by the applicant and Notary Public, respectively, for projects located in a municipality that has not adopted ordinances requiring overhead plumbing and prohibiting footing drain discharge into the sanitary sewer system. Said ordinances shall be filed with the District.

- (5) Schedule O for either of the following:
  - (a) Direct connections to **District** infrastructure; or
  - (b) New or reconstructed **outfalls** to **waterways** or Lake Michigan;
- (1) <u>All District required general notes, approved materials, and applicable</u> standard-qualified sewer construction details (or equivalent), available from the TGM;
- (2)(6) <u>All applicable **District** details</u>, technical requirements, and design guidelines for **qualified sewer** construction available from the **TGM**;
- (3)(7) Population Equivalency (PE) calculations for expected sewer flows based on new, existing, and/or expanded service area-development;
- (4)(8) <u>Service area and future service area exhibits along with supporting</u> <u>population calculations;</u>
- (5)(9) <u>A narrative description of any live sewer connection or live sewer bypass</u> protocol;
- (6)(10) A recorded maintenance agreement between all sewer system owners when a new connection to a privately-owned sewer is proposed; and
- (7)(11) Other calculations necessary to demonstrate compliance with this Ordinance.
- D.G. The Maintenance and Monitoring Plan Submittal, including: specified in §310 of this Ordinance, and
  - (1) Schedule R, signed and notarized by the **applicant** and Notary Public, respectively;
  - (1)(2) <u>A schedule of implementation of the erosion and sediment control plan;</u> <u>including, but not limited to:</u>
  - (3) A scheduled perpetual maintenance program for the following:
    - (a) <u>sStormwater management facilities, including major stormwater</u> <u>systems, volume control practices, stormwater detention facilities,</u> <u>native planting conservation areas, and other stormwater facilities;</u>
    - (a)(b) and cCompensatory storage facilities; including, but not limited to:

(c) Wetlands;

(d) Riparian environments; and

- 11. <u>If riparian mitigation is required, a riparian environment mitigation document shall be</u> <u>developed in accordance with §607 of this **Ordinance**. This document shall include:</u>
- 3. All applicable exhibits and plan sheetsmaps specified in §303 of this Ordinance., and;

#### § 303. Erosion and Sediment Control Submittal

- 1. The **Erosion and Sediment Control** Submittal shall include permit Schedule P and require the following when applicable:
  - A. Maps, exhibits, and plan sheet(s) in accordance with §308.4 of this **Ordinance**;
  - B. An erosion and sediment control plan that describes all measures appropriate for the development such that all the requirements of <u>Article 4</u> of this Ordinance are met. This plan shall include:
  - C. A narrative description of the existing land cover, hydrologic conditions of the proposed development, and areas adjacent to the development including a description of any flood protection areas, site discharge location(s), points of discharge to Jurisdictional Waters of the U.S., and soil survey data;
  - D. The **NPDES** ILR 10 permit number issued by **IEPA** to the **co-permittee** upon submittal of the ILR-10 Notice of Intent permit application or permit;
  - E. A narrative description of the proposed temporary erosion and sediment control practices, including a narrative describing how flood protection areas will be protected from erosion and sedimentation;
  - F. A schedule of construction activities including, but not limited to, clearing and grading, installation of stabilized construction entrances, disposal of construction waste, stockpiling, and inspection and maintenance of all erosion and sediment control practices;
  - G. A narrative describing how flood protection areas will be protected from erosion and sedimentation;

<sup>(</sup>b)(e) <u>A scheduled perpetual maintenance program for qQualified</u> sewer.-construction including, but not limited to:

- H. Data and calculations used to size, locate, design, and maintain all erosion and sediment control practices, and the design of temporary stream crossings; and
- A mechanism for ensuring that the erosion and sediment control installation and maintenance requirements for both temporary and permanent measures will be met, including the list of maintenance tasks and performance schedules that have been identified and/or required in the plan sheet(s) and specifications.

#### § 304. Stormwater Management Submittal

The Stormwater Management Submittal shall include the appropriate permit Schedule D and require the following when applicable:

- 1. Maps, exhibits, and plan sheet(s) in accordance with §308.1, §308.2, §308.3, and §308.5 of this **Ordinance**;
- 2. The site runoff plan for the development that describes all appropriate measures necessary to meet the requirements of §502 of this Ordinance. This plan shall include:

A. A narrative description of the existing drainage pattern that shall include:

- (1) The portion of the parcel(s) that is located in a separate sewer area;
- (2) The portion of the parcel(s) that is located in a **combined sewer area**;
- (3) The parcel(s) and site discharge point(s) to a storm sewer or waterway; and
- (4) The parcel(s) and site discharge point(s) to a **combined sewer**;
- B. A narrative description of the proposed **development** that shall include:
  - (1) Area in acres of existing **impervious areas**; and
  - (2) Area in acres of proposed impervious areas;
- C. A narrative description of the upstream tributary area to allow for evaluation of offsite impacts resulting from the proposed development;
- D. Stormwater calculations comprised of site runoff and upstream tributary runoff calculations. Such stormwater calculations must include the following as applicable:

		<del>(1)</del>	Documentation identifying the procedures, assumptions, and data used to calculate hydrologic and hydraulic conditions for sizing both major and minor stormwater systems;
		<del>(2)</del>	Time of concentration calculations as required in <u>Article 5</u> of this <b>Ordinance</b> ;
		<del>(3)</del>	Curve number calculations for existing and proposed conditions;
		<del>(4)</del>	Calculations for sizing storm sewer-systems;
		<del>(5)</del>	Delineation of areas tributary to each <b>stormwater facility</b> , overland flow route, and storage facility;
		<del>(6)</del>	Hydraulic grade line and water surface elevations under both design flow and <b>base flood</b> conditions;
		<del>(7)</del>	Calculations for sizing overland flow routes, ditches, channels, and swales;
		<del>(8)</del>	Cross section data for open channels;
		<del>(9)</del>	Profile drawings for open channels and sewers;
		<del>(10)</del>	Assumptions or calculations utilized to determine tailwater conditions for the site; and
		<del>(11)</del>	Other calculations necessary to demonstrate compliance with this Ordinance;
	<del>E.</del>		mination of the <b>BFE</b> and <b>FPE</b> , including the source of the determination, in lance with §601 of this <b>Ordinance</b> .
3.			ntrol-plan that describes-all-measures appropriate for the <b>development</b> in with §503 of this <b>Ordinance</b> . This plan shall include:
	A		ations of <b>impervious area</b> and the associated volume required for the recontrol practices;
	<del>B.</del>		tive description of likely water quality impacts based upon proposed spment land use;
	<del>C.</del>	- <del>Descri</del>	ption of soils that shall include:
		(1)	Infiltration rates;

(2) Percentage of clay; and

(3) Depth to water table, bedrock, or limiting layer.

- D. Narrative description of the utilization of the volume control practices hierarchy in §503.3.A C of this Ordinance, including use of retention based practices, offsite volume control practices, and flow through practices in §503.3.A and §503.3.B, and for impervious area reduction in §503.3.C of this Ordinance;
- E. Calculations of the quantifiable storage provided in each proposed retentionbased practice(s) in §503.3 of this **Ordinance** to verify adequate storage;
- F. Calculations to demonstrate that the chosen flow-through practice(s) in §503.3 of this **Ordinance** will treat the targeted water quality impacts; and
- G. Calculation of **impervious area** reduction in §503.3 of this **Ordinance**, if applicable.
- A detention facility plan that describes all measures appropriate for the development in accordance with §504 of this Ordinance. This plan shall include:
  - A. Documentation identifying the procedures, assumptions, and data used to calculate hydrologic and hydraulic conditions and to determine the postdevelopment allowable release rate and related storage volume;
  - B. Elevation versus storage area curve and associated calculations for detention facility;
  - C. Elevation versus discharge curve and associated calculations for the outlet works of the storage system;
  - D. Calculations demonstrating that the overflow structure and overflow path are sized in accordance with §504.11.C of this **Ordinance**; and
  - E. Assumptions or calculations utilized to determine tailwater conditions for the site in accordance with §504.13.B of this **Ordinance**.

#### § 305. Floodplain Submittal

The Floodplain Submittal shall describe all measures appropriate for the **development** in accordance with <u>Article 6</u> of this **Ordinance**. This submittal shall include permit Schedule H and the following when applicable:

1. Maps, exhibits, and plan sheet(s) in accordance with § of this **Ordinance**;

- A determination of the BEE, including the source of the determination, in accordance with <u>\$601.4 of this Ordinance;</u>
- A determination of the FPE, including the source of the determination, in accordance with <del>§601.9 of this Ordinance;</del>
- A narrative description of proposed development within the limits of the regulatory floodplain and regulatory floodway;
- A determination from the permittee of whether the development constitutes a substantial improvement;
- 6. A narrative discussion and details of floodproofing measures including material specifications, construction methods, and calculations;
- 7. Floodplain fill and compensatory storage calculations in accordance with §602.7, §602.8, and §602.9 of this Ordinance that shall include:
  - A. Cross section profiles of the **floodplain** fill and **compensatory storage**;
  - B. A plan view delineating the location of cross sections; and
  - C. Tabular summary showing fill below and above the existing 10-year flood elevation and cuts below and above the proposed 10-year flood elevation;
- Revisions to EIRM(s) including all hydrologic and hydraulic calculations, modeling, and all CLOMR/LOMR applications;
- 9. A copy of the Cook County FIS Floodway Data Table; and
- 10. For development in the regulatory floodway, the following calculations or analyses shall be submitted to demonstrate compliance with §602.25 of this **Ordinance**:
  - A. Existing and proposed hydrologic and hydraulic analysis (land use and stream systems);
  - B. Tabular summary of existing and proposed flows, flood elevations, and floodway velocities for the 2-year, 10-year, and 100-year storm event;
  - C. All calculations used in hydrologic and hydraulic modeling;
  - D. Input and output for hydraulic and hydrologic computer models;
  - E. Plan view drawing locating all cross sections utilized within the hydraulic and hydrologic computer models;

- F. **Flood** damage analyses for the replacement or modification of existing culverts, bridges, or impoundments;
- G. Hydraulic analyses of new, modified, or replacement bridges or culverts; and
- H. Transition sections as required in §602.28 of this **Ordinance**; and
- I. Analyses of hydrologically and hydraulically equivalent compensatory storage; and

11. Copies of any of the following forms of correspondence from the **OWR**:

- A. A letter of no objection stating that no OWR permit is necessary; or
- B. A copy of the completed joint application form (NCR Form 426, "Protecting Illinois Waters"), signed by the co-permittee, and all associated correspondence submitted to and received from OWR.

#### § 306. Wetland Submittal

The Wetland Submittal shall describe all measures appropriate for the **development** in accordance with <u>Article 6</u> of this **Ordinance**. This submittal shall include permit Schedule W and the following when applicable:

- 1. Maps, exhibits, and plan sheet(s) in accordance with §308.7 of this **Ordinance**;
- 2. The isolated wetland submittal for a standard isolated wetland that includes contiguous isolated waters less than one tenth of an acre (0.10 acre) in aggregate shall include the following:
  - A. An isolated wetland delineation report containing the following:
    - (1) A delineation of the wetlands consistent with the requirements for wetland delineation provided in §603 of this Ordinance;
    - (2) A statement indicating date of boundary verification by the **District**;
    - (3) All Corps "Routine Wetland Determination Data Form(s);" and
    - (4) Mapping products in accordance with §308 of this **Ordinance**;
  - B. Copies of the following forms of correspondence from the Corps:
    - (1) A jurisdictional determination from the Corps indicating that the impacted wetland is not under the jurisdiction of the Corps; or

- (2) A Letter of No Objection stating that no permit from the Corps is necessary; and
- (3) If required by the Corps, a Section 404 permit application, all associated correspondence, and a copy of the completed joint application form (NCR Form 426, "Protecting Illinois Waters") signed by the co-permittee;
- 3. The isolated wetland submittal for a high quality isolated wetland or a standard isolated wetland or a standard isolated wetland equal to or greater than one-tenth of an acre (0.10 acre) in aggregate shall contain the following:
  - A. An **isolated wetland** delineation report containing the following:
    - (1) A narrative describing the location, type, functions, and size of all **wetlands** and **wetland buffers** on the site;
    - (2) A statement indicating date of boundary verification by the **District**;
    - (3) A delineation of the **isolated wetlands** consistent with the requirements for **wetland** delineation provided in §603 of this **Ordinance**;
    - (4) A classification of each onsite isolated wetland as either a high quality isolated wetland or a standard isolated wetland, including a narrative detailing the results of the assessment of specific functions and values;
    - (5) All **Corps** "Routine Wetland Determination Data Form(s);"
    - (6) An assessment to determine the Swink and Wilhelm Floristic Quality Index (FQI) and mean coefficient of conservatism (ĉ), carried out within the growing season for all wetlands on the site;
    - (7) Photos of all **wetlands** and **wetland buffers** on the site;
    - (8) An Illinois Department of Natural Resources (IDNR) threatened and endangered species consultation;
    - (9) A United States Fish and Wildlife Service (USFWS) threatened and endangered species consultation; and
    - (10) Mapping products in accordance with §308 of this Ordinance;
  - B. Copies of the following forms of correspondence from the **Corps**:
    - (1) A jurisdictional determination from the Corps indicating that the impacted wetland is not under the jurisdiction of the Corps; or

- (2) A Letter of No Objection stating that no permit from the **Corps** is necessary; and
- (3) If required by the **Corps**, a Section 404 permit application, all associated correspondence, and a copy of the completed joint application form (NCR Form 426, "Protecting Illinois Waters") signed by the **co permittee**;
- E. For impacts to high quality isolated wetlands, documentation must be provided indicating that the proposed amount of impact represents the least amount of impact required to allow for an economically feasible use of the parcel, and documentation shall be provided indicating that:
  - (1) The presence of **high quality isolated wetlands** precludes all economically feasible uses of the site and no practicable alternative to **wetland** modification exists; and/or
  - (2) Avoidance of high quality isolated wetlands would create a hazardous road condition and no practicable alternative to wetland modification exists;
- D. For impacts to **standard isolated wetlands** with a total acreage greater than or equal to one-tenth of an acre (0.10 acre) in aggregate, documentation must be provided indicating that no practicable alternative to **wetland** modification exists;
- E. An evaluation of the indirect impacts to isolated wetlands on the site and wetlands 100 feet beyond the area of the development if not included within the site;
- For impacts to isolated wetland buffers, documentation must be provided that describes how the impacted buffer functions and how its values will be mitigated.
   Isolated wetland buffer impacts may be mitigated via replacement or enhancement of impacted functions and values, or through buffer averaging;
- G. If mitigation is required, a wetland mitigation document must be developed in accordance with §310.4 and a plan in accordance with §308.7 of this Ordinance; and
- H. If mitigation is to be provided via a **wetland mitigation** bank, a statement of obligation from the **wetland mitigation** bank showing mitigation acreage reserved for the project; and
- Prior to construction, the co-permittee shall submit all relevant federal, state, and local permits.

### § 307. Riparian Environment Submittal

The Riparian Environment Submittal shall describe all measures appropriate for the development in accordance with <u>Article 6</u> of this **Ordinance**. This submittal shall include either Schedule W or Schedule H and the following when applicable:

- 1. Maps, exhibits, and plan sheet(s) in accordance with §308.8 of this **Ordinance**;
- An inventory of the functions of the riparian environments in accordance with §606.1 of this Ordinance;
- 3. A delineation of the riparian environments in accordance with §606.2 of this Ordinance;
- 4. For impacts to riparian environments, documentation must be provided that describes the impacted riparian functions and how their values will be mitigated. Riparian environments impacts may be mitigated via replacement or enhancement of impacted functions;
- 5. For impacts to a Jurisdictional Waters of the U.S., provide copies of any of the following forms of correspondence from the Corps:
  - (1) A Jurisdictional Determination from the Corps indicating that the impacted waters are isolated;
  - (2) A Letter of No Objection stating that no permit is necessary; or
  - (3) A Section 404 permit application from the Corps, all associated correspondence and a copy of the completed joint application form (NCR Form 426, "Protecting Illinois Waters") signed by the co-permittee or agent;
- 6. For channel relocation, include documentation indicating that the length of the mitigated channel is equal to or greater than the length of the disturbed channel; and
- 7. If mitigation is required, a riparian environment mitigation document must be developed in accordance with §310.5 and a plan in accordance with §308.8 of this Ordinance.

### § 308. Sewer Construction Submittal

The Sewer Construction Submittal shall describe and delineate all measures appropriate for installing **qualified sewer** construction in accordance with <u>Article 7</u> of this **Ordinance**. In all cases permit Schedules A, B, and C should be submitted. This submittal shall include the following when applicable:

- 1. Maps, exhibits, and plan sheet(s) in accordance with § 308.1 and §308.6 of this Ordinance;
- All-District required general notes, approved material and applicable standard qualified sewer construction details available from the-TGM;
- All applicable District details, technical requirements, and design guidelines for qualified sewer construction available from the TGM;
- Population Equivalency (PE) calculations for expected sewer flows based on new or expanded development;
- 5. Service area and future service area exhibits along with supporting population calculations;
- 6. A narrative description of any live sewer connection or live sewer bypass protocol;
- 7. Characteristic of waste for onsite treatment or pre-treatment of industrial wastes including:

A. Completed Watershed Management Permit forms Schedule F & G; and

- B. Narrative of wastes being generated, treatment process, and flow loading;
- 8. **District** Direct Connection information, including:
  - A. Completed permit form Schedule O;
  - B. Clearly label all **District** owned sewers and **structures** on the plans;
  - C. Provide clearance distances for all proposed excavation within 15 feet of **District** sewers and **structures**;
  - D. Provide sewer construction notes associated with construction in proximity of
     District facilities (available from the TGM);
  - E. Provide required **District** direct connection detail (available from the **TGM**);
  - F. Provide narrative(s) of excavation protocol in proximity to **District structure**; and
  - G. Provide shoring calculations certified by a structural engineer for any deep excavation in proximity of **District** facilities;
- 9. Outfall Connection details including:

A. Completed permit form Schedule O;

B. Clearly label proposed outfall location on the plans;

C. Provide **District outfall** general notes (available from **TGM**);

D. Provide construction details for the proposed **outfall**; and

E. Provide construction details of stormwater quality interceptor; and

10. Other calculations necessary to demonstrate compliance with this Ordinance.

# <del>§ 309.<u>§</u> 303. <u>Maps, Plan Set and</u> Exhibits <del>and Plan Sheets</del> Submittal</del>

Depending on the complexity of the proposed **developmentproject**, combining plan sheets is desirable if information provided on all +plan sheets is clear, specific, and legible. The <u>Maps</u>, <u>Plan</u> <u>Set and</u> Exhibits, and Plan Sheets</u> Submittal shall include the following when applicable:

1. <u>All required topographic information shall be tied to the North American Vertical Datum</u> of 1988 (NAVD88)based on national map standard accuracy;-

2. The plan set being submitted under the **Watershed Management Permit** shall be comprised of the following plan sheets and exhibits, as applicable:

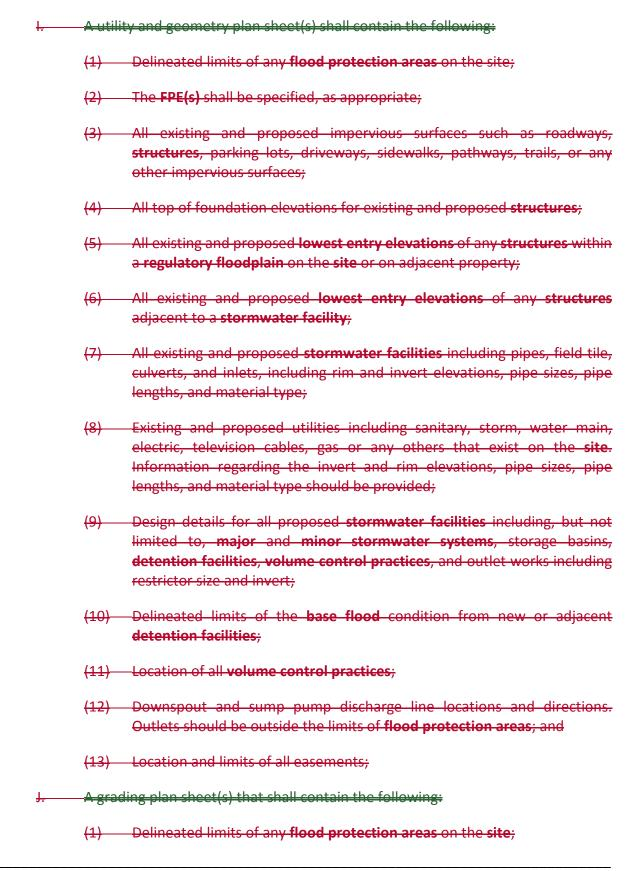
- A. <u>Cover or Title Sheet, including the following Mapping products, with the project</u> location indicated, shall include where applicable:
  - (1) <u>A Location map made to scale displaying the following:</u>
    - (a) The **project** location, and named streets, highways, railroads and waterways;
    - (a)(b) Delineation of the conveyance route and indication of the sewer system owner of the stormwater drainage from the project to the receiving waterway or combined sewer; and
    - (b)(c) Location map to scale displayingDelineation of the conveyance route and indication of the sewer system ownerownership of sanitary, storm, and/or combined sewers flow from the developmentproject through the local sewer system(s) to the receiving District interceptor or facility;
  - (2) The index of plan sheets that are included as part of the plan set; and
  - (3) Original seal and signature of the **Professional Engineer** of record.

- B. United States Geological Survey (USGS) topographic map;
- C. Natural Resources Conservation Service (NRCS) soils map noting hydric soils;
- D. Cook County FIRM;
- E. National Wetland Inventory (NWI);
- F. Aerial photo of the site;
- G. Aerial photo showing onsite wetland and offsite wetland boundaries and locations of delineation data points; and
- H. Historical aerial photographs, USGS hydrological atlas, or NRCS wetland inventory maps;
- 2. Plan sheet(s) and exhibits that shall contain the following:
  - A. North arrow;
  - B. Scale of at least one inch to 100 feet or less (e.g., one inch to 50 feet);
  - C. Legend;
  - D. Property and/or parcel lines; and
  - E. Date of original preparation and any revisions;
  - B. MWRD General Notes plan sheet;
  - C. Existing Conditions Plan;
  - D. **Demolition** Plan;
  - F.E. <u>A utility and Dimensional or Site gGeometry pPlan; sheet(s) shall contain the</u> <u>following:</u>
  - F. Paving Plan;
  - G. <u>A gGrading pPlan; sheet(s) that shall contain the following:</u>
  - H. <u>The uUtility pPlan; sheet(s) for qualified sewer construction shall include the</u> <u>following:</u>
  - I. <u>An eErosion and sSediment cControl pPlan; sheet(s) at the same scale as the</u> stormwater management plan sheet(s) that shall include:

### J. Construction Details;

- J. A drainage area exhibit; that shall include:
- K. A vicinity topographic map covering the entire upstream watershed that drains to or through the site and the entire watershed downstream to the point of known or assumed discharge and water surface elevation on the site;
- L. Top of foundation elevations and overland flow paths on properties located directly downstream of and adjacent to the proposed **site**; and
- M. A plan view drawing of existing and proposed **stormwater facilities** at the same scale as the vicinity topographic map that shall include:
- N. Watershed boundaries for areas draining through or from the development;
- O. The location of the development within the watershed planning area; and
- P. Soil types, vegetation, and land cover conditions affecting runoff upstream of the development site for any area draining through or to the site;
- 3. An erosion and sediment control plan sheet(s) at the same scale as the stormwater management plan sheet(s) that shall include:
  - A. Existing contours with drainage patterns and clearly delineated watershed boundaries tributary to the site;
  - B. Location of flood protection areas and vegetated areas for the development that are to be preserved or avoided;
  - C. Proposed contours, locations of waterways, and the location of erosion and sediment control practices;
  - D. The drainage area tributary to each erosion and sediment control practice delineated on the drawing;
  - E. A schedule of construction activities including, but not limited to, clearing and grading of the site, installation of stabilized construction entrances, disposal of construction waste, stockpiling, and maintenance of all erosion and sediment control practices;
  - F. Design details for proposed erosion and sediment control practices; and

- G. Identification of person(s) having legal responsibility for installation, maintenance, and removal of erosion and sediment control practices during construction and after development is completed;
- K. **<u>The sS</u>tormwater** <u>mM</u>anagement <u>Exhibit including:</u>
  - (1) **Development** Area Exhibit; and plan sheet(s) shall include the following:
  - (2) Tributary Area Exhibit.
- H. An existing conditions plan sheet(s) that shall contain the following:
  - (1) Benchmark location and information;
  - (2) A delineation of any pre-development regulatory floodplain and regulatory floodway on the site;
  - (3) A wetland delineation of all Jurisdictional Waters of the U.S., including wetlands, both on the site and extending one-hundred (100) feet beyond the site;
  - (4) A delineation of any **riparian environments** on the **site**;
  - (5) Existing contours on entire **site** and 50 feet beyond the **site**;
  - (6) Minimal contour intervals of one foot for both existing and proposed contours;
  - (7) Top of foundation, lowest floor, lowest entry elevation, and floodproofing elevations of all existing structures within 100 feet of the development area;
  - (8) Existing structures, parking lots, driveways, sidewalks, pathways, trails, and other impervious areas on the site;
  - (9) All existing stormwater facilities including pipes, field tile, culverts, and inlets on entire site and 50 feet beyond the site. Information regarding the invert and rim elevations, pipe sizes, pipe lengths, and material type shall be provided;
  - (10) Existing utilities including sanitary, storm, water main, or any other utilities that exist on the **site**. Information regarding the invert and rim elevations, pipe sizes, pipe lengths, and material type shall be provided; and
  - (11) Existing trees and vegetation areas on the site;



- (2) Existing and proposed contours of the entire site and 100 feet beyond the site;
- (3) Existing and proposed spot elevations demonstrating drainage patterns;
- (4) Major and minor stormwater systems that shall include:
  - (a) All existing and proposed stormwater facilities;
  - (b) All existing and proposed volume control practices;
  - (c) All existing and proposed **base flood** conditions for the **major** stormwater system;
  - (d) All existing and proposed overland flow routes;
  - (e) Stage-storage-discharge table for detention facilities;
  - (f) Design details for proposed stormwater facilities including, but not limited to, major and minor stormwater systems, storage basins, volume control practices, and outlet works including restrictor size and invert; and
  - (g) Drainage area to all proposed stormwater facilities;
- (5) A delineation of the pre-development and post-development regulatory floodplain and regulatory floodway in accordance with §601 of this Ordinance;
- (6) Topographic survey drawings of all existing and proposed structures located on or within 100 feet of the site including the lowest floor, lowest entry elevation, and floodproofing elevations;
- (7) Plan view of locations of cross sections utilized to compute compensatory storage; in addition, the cross sections should be plotted on the plans or in the stormwater management submittal at a scale such that the reviewer can verify quantities;
- (8) Location of cross sections and any other hydrologic or hydraulic computermodeled features;
- (9) **Volume control practices**; if native plantings are required this shall be shown on a separate planting plan;
- (10) Delineation of all unrestricted areas;

- (11) Delineation of all native planting conservation areas; and
- (12) Delineation of all **disturbed** areas;
- The utility plan sheet(s) for qualified sewer construction shall include the following:
  - K. A utility plan sheet(s) shall contain the following:
    - (1) Benchmark location and information;
    - (2) Existing structures, parking lots, driveways, sidewalks, pathways, trails, and other impervious areas on the site;
    - (3) All top of foundation elevations for existing and proposed structures;
    - (4) All proposed **qualified sewer construction** information including:
      - (a) Qualified sewer manhole, cleanout or other **structure** information including rim, and invert elevation (each labeled by compass direction), with a unique clearly labeled identifier;
      - (b) Qualified sewer pipe size, length, material, and slope, clearly labeled as proposed;
      - (c) At the upstream **building** connection, estimated sewer invert;
      - (d) At the downstream point of connection, estimated invert, size, slope, and flow direction of the existing sewer;
      - (e) Utility crossing information and call outs, including pipe-to-pipe clearance distance, for all water main and water service intersections along the proposed alignment; and
      - (f) Qualified sewer manhole, structure lid cover type where appropriate (within HWL or BFE);
    - (5) All existing **sanitary** and **combined sewer** pipe and **structure** information including pipe size, invert and rim elevation, flow direction, material type, and ownership;
    - (6) All existing sanitary and combined sewer pipe and structure to be demolished or abandoned, including septic systems;
    - (7) All existing and proposed water main and water service rim and invert elevations, and the location of all fire hydrants and valves;

- (8) Existing and proposed utilities including, electric, television cables, gas or any others that exist on the **site**. Information regarding the invert and rim elevations, pipe sizes should be provided;
- (9) All existing and proposed **stormwater facilities** including pipes, field tile, culverts, and inlets, including rim and invert elevations, pipe sizes, pipe lengths, and material type;
- (10) Location of all volume control practices and major stormwater systems;
- (11) All proposed and existing downspout and sump pump discharge line locations and directions except for residential subdivision development. Outlets should be located outside the limits of flood protection areas;
- (12) Delineated limits of any flood protection areas on the site;
- (13) The **BFE** and **FPE(s)** shall be specified in accordance with §601 of this **Ordinance**, as appropriate;
- (14) Location and limits of all easements; and
- (15) Locations of existing trees and vegetation areas along the alignment;
- L. The plan and profile for public qualified sewer main construction shall include the following (when applicable):
  - (1) Profile views or all proposed public qualified sewer main construction depicted on the same sheet as an accompanying plan view;
  - (2) Profiles shall follow the alignment of public qualified sewer main construction if substantially different from the centerline of a **right of way** alignment;
  - (3) Proposed size, length, slope, material and class of pipe for all proposed public qualified sewer main construction;
  - (4) A unique line type to distinguish between proposed and existing sewer systems;
  - (5) **Structure** rim and invert elevations (labeled by compass direction) for all proposed **qualified sewer construction** along with a unique identifier;
  - (6) Horizontal and vertical scale [exaggeration as appropriate to show detail];

- (7) Utility crossings with vertical distance between proposed qualified sewer and existing or proposed utility;
- (8) Existing ground profile (and bedrock when applicable);
- (9) Profile stationing to coincide with plan stationing;
- (10) Match line when profile covers more than one page; and
- (11) For large or complex projects, an insert map indicating immediate plan limits within the overall project.
- M. The lift station plan, profile, and schematic shall include the following (when applicable):
  - (1) Completed Watershed Management Permit form Schedule E;
  - (2) Lift station and wet well plan and profile, including:
    - (a) Critical pump operation elevations (pump off, pump on, etc.);
    - (b) Pump installation elevation;
    - (c) Structure rim Elevation; and
    - (d) Initial Check valve and air/vacuum relief valve;
  - (3) Force main profile, including:
    - (a) Location of check valve(s);
    - (b) Location of combination air/vacuum relief valve(s) along the alignment; and
    - (c) Stream or **waterway** crossing(s) and crossing provisions;
  - (4) Pump detail (manufacturer cut sheet) indicating specified horse power and impeller type;
  - (5) Lift station construction details;
  - (6) Lift station service area map;
  - (7) Calculations for lift station design including:
    - (a) Design population including average and peak flow;

- (b) Narrative for basis of lift station design population (service area or actual flow monitoring data);
- (c) Force main pipe friction and design head losses;
- (d) Wet well capacity, cycle time, detention time;
- (e) Narrative of alternative power source;
- (f) System curve and pump performance curve; and
- (g) The logic of the Programmable Logic Controller, including pump operation elevations.
- L. Floodplain plan sheet(s) including:
  - (1) Location of the existing and proposed **BFE** and **floodway**; and
  - (2) Cross section profiles of **floodplain** fill and **compensatory storage** with a tabular summary of cut and fill volumes below the 10-year **flood** elevation and between the 10-year and **100-year flood elevations**.
- N.M. The wWetland plan sheet(s), shall includinge:
  - In plan view, t<u>T</u>he location of wetland and wetland buffer on or within 100 feet of the siteproject, based upon a survey of the wetland delineation in accordance with §603 of this Ordinance;
  - (2) A<del>creage and a</del>rea of proposed impact to **wetland** or **wetland buffer**; and
  - (3) A proposed wetland mitigation <u>plan</u> that meets the requirements of §604 of this Ordinance, if <u>impacts to the</u> wetland or wetland buffer impacts are proposed.; the proposed wetland mitigation plan sheet(s) shall include the following:
    - (a) Location and acreage of proposed wetland mitigation;
    - (b) Soil locations and soil management activities;
    - (c) Planting zones, species, quantities, sizes, locations, specifications, methodologies, and details;
    - (d) Hydrology monitoring equipment locations;
    - (e) Schedule of earthwork, planting, maintenance, and monitoring;

- (f) Temporary and permanent access locations; and
- (g) Applicable maintenance and conservation easements granted or dedicated to, and accepted by, a governmental entity;
- O.N. The rRiparian Environment plan sheet(s), shall includinge:
  - Location of riparian environments located on site within the project, based upon a survey of the Ordinary High Water Mark (OHWM) of the channel or stream and associated riparian environment, in plan view;
  - (2) Acreage and area of proposed impact to **riparian environments** as defined in §607.3 of this **Ordinance**; and
  - (3) Proposed riparian environment mitigation plan that meets the requirements of §607 of this Ordinance, if <u>impacts to the</u> riparian <u>environment are proposed</u>-mitigation is required. The proposed riparian environment mitigation plan sheet(s) shall include the following:
- 4. A plan and profile of the existing and proposed channel showing the channel width, depth, sinuosity, and location of in-stream **structures**;
- 5. Proposed planting zones, species, quantities, sizes, locations, specifications, methodologies, and details;
- 6. Schedule of earthwork, planting, maintenance, and monitoring;
- 7. Temporary and permanent access locations; and
- 8. Applicable **maintenance** and conservation easements granted or dedicated to, and accepted by, a governmental entity; and
- 3. The Plat of Survey, Exhibit A, meeting the requirements of Section 1270.54 of Title 68 of the Illinois Administrative Code. When Exhibit A is submitted with Schedule L, it shall also meet the requirements of the Cook County Recorder of Deeds;
- 9.4. The recording plan sheet(s), <u>Exhibit R, meeting the requirements of the Cook County</u> <u>Recorder of Deeds</u>, shall include <u>the following</u>:
  - A. The common address, legal description, and property index number (PIN)-of the parcel;
  - B.The location of all existing and proposed systems indicated in §302.2.G(3) of thisOrdinance; and

- C. The type and schedule of **maintenance activities** to be performed on the existing and proposed systems as required under §302.2.G of this **Ordinance**.
- A. Location of all existing and proposed detention facilities to meet District stormwater storage requirements and to ensure they are permanently sustained and adequately maintained by future parcel owners;
- B. Location of any offsite, trade off detention facilities to meet District stormwater storage requirements not located on the parcel and to ensure they are linked to the permitted parcel development and permanently sustained and adequately maintained by future/alternate parcel owners;
- C. Location of all existing and proposed volume control practices to meet **District** volume control requirements and to ensure they are permanently sustained and adequately maintained by future parcel owners;
- D. Entire parcel area for phased development providing notice of stormwater detention storage requirements for undeveloped portions of a parcel now developed in part under the WMO;
- E. A sewer utility plan for parcels outside the territorial boundaries of a municipality delineating any qualified sewer construction to be maintained by the co-permittee in the event that the Township or County is unwilling or unable to do so;
- F. Location of all **wetland** and riparian mitigation areas provided to meet **District** mitigation requirements and to ensure they are permanently sustained and adequately maintained by future parcel owners;
- G. Location of all native or natural planting areas to ensure they are permanently sustained and remain as native or natural planting areas by future parcel owners; and
- H. Location of all qualified sewer construction for parcels in unincorporated areas, to ensure sewer systems are permanently sustained and adequately maintained by future parcel owners in the event the permittee (Cook County or other nonmunicipal entity) is unwilling or unable to do so.

## <u>§ 310.§ 304. Terms of Permit/Denial - Appeal</u>

- 1. <u>Upon receipt of a complete Watershed Management Permit application, either the</u> <u>District or an authorized municipality may:</u>
  - A. <u>Request clarifications or revisions from the **co-permittee**;</u>

- B. <u>Issue a Watershed Management Permit;</u>
- C. <u>Issue a Watershed Management Permit with special conditions in accordance</u> with this Ordinance; or
- D. <u>Deny the application for a Watershed Management Permit.</u>
- 2. <u>Any co-permitteeapplicant</u> aggrieved by the special conditions or denial of a Watershed <u>Management Permit may appeal said denial or special conditions as specified in</u> <u>Article-13 of this Ordinance.</u>

# § 311.§ 305. Construction Timeline Requirements and Approval of Plan Revisions

- 1. <u>Construction activities authorized under a Watershed Management Permit must be</u> initiated within one year following the date of permit issuance. If construction activity has not started within one year following the date of permit issuance and the **applicant** intends to pursue the permitted activity, then the **applicant** shall submit a written request for an extension. Upon receipt of such request, either the **District** or an **authorized municipality** may grant an extension to start the construction activities under the <u>Watershed Management Permit</u>. Failure to commence construction activities within one year following the date of permit issuance or by the granted extension date renders the <u>issued Watershed Management Permit</u> null and void.
- 2. <u>Construction activities authorized under a Watershed Management Permit must be</u> <u>completed within three years following the date of permit issuance.</u>
- 3.2. If construction activity has been started but is not completed within three years of the date of issuance of a Watershed Management Permit and the co-permittee applicant intends to pursuecontinue the permitted activity, then the co-permittee applicant shall submit a written request for an extension. Upon receipt of such request, either the District or an authorized municipality may grant an extension for construction activities under a Watershed Management Permit.
- 4.3. After issuance of a Watershed Management Permit, all material revisions to the plans require the approval of either the District or an authorized municipality. The copermitteeapplicant shall submit a written request for approval, the appropriate fee, and the revised plans to either the District or an authorized municipality. If either the District or authorized municipality determines that the revised plans are in compliance with the then current requirements of this Ordinance, an approval of the revised plans will be issued.

## § 312.§ 306. Record Drawings

- 1. <u>Upon completion of development the project, record drawings of all the site stormwater</u> plan sheet(s), volume control practices, detention facilities, and stormwater facilities shall be submitted to the District. <u>Record drawings shall consist of the following as necessary:</u>
  - A. <u>Record topography with one foot contours;</u>
  - B. <u>Record utility plans; and</u>
  - C. <u>Cross sections.</u>
- 2. <u>All record drawings shall contain benchmark information and reference a vertical datum.</u>
- 3. <u>Record drawing calculations shall be submitted to the District for the following: required</u> <u>showing th</u>
  - A. <u>aAs-built volume of constructed</u><u>compensatory storage</u> volume control practices, detention facilities, and compensatory storage; and.<u>As built compensatory</u> <u>storage volume calculations shall incrementally determine both cut and fill</u> <u>volumes within the regulatory floodplain as follows:</u>
  - A.B. Acreage of constructed **native planting conservation areas**, wetland mitigation areas, and **riparian environment** mitigation areas.
  - B. Below the 10 year flood elevation; and
  - C. <u>Between the 10 year flood elevation and BFE.</u>
- <u>Record drawing calculations shall be required showing the as built volume of the volume</u> <u>control practices.</u>
- 4. <u>Record drawing calculations shall be required showing the as-built volume of the</u> <u>detention facility.</u>
- 5.4. If the constructed grades, geometries, or-inverts, acreage, or volumes of constructed stormwater facilities, volume control practices, or-detention facilities, compensatory storage, native planting conservation areas, wetland mitigation areas, or riparian environment mitigation areas are not in conformance with the approved plans, the co-permittee applicant shall be responsible for any modifications required for compliance with this Ordinance.
- 6.5. Record drawings shall be prepared, signed, and sealed by a Professional Engineer or a Professional Land Surveyor. The record calculations shall be prepared, signed, and sealed by a Professional Engineer.

### § 313. <u>Record drawings of all qualified sewer construction with relevant dimensions</u> and elevations.

# <u>§ 314.§ 307.</u> Recordation and Obligations of a Watershed Management Permit

- The <u>Co-Permitteeapplicant</u> is responsible for ensuring <u>Schedule R, specified under</u> <u>§302.2.G</u>the recording of this <u>Ordinance</u>, together with Exhibit R specified under <u>§303.4</u>submittal defined in <u>§308.9</u> of this <u>Ordinance</u>, is recorded with the Cook County Recorder of Deeds.
- At the expense of the Co-Permitteeapplicant, the District may record Schedule R, the recording submittal specified under §302.2.G of this Ordinance, together with Exhibit R, specified under §303.4 of this Ordinance the appropriate permit form (Schedule R) with the Cook County Recorder of Deeds.
- 3. The **Director of Engineering** may record the **Watershed Management Permit** and any amendments thereto with the Cook County Recorder of Deeds.
- 3. Obligations imposed under a recorded Watershed Management Permit shall continue into perpetuity or until the property holding is redeveloped under a new Watershed <u>Management Permit</u>for the useful life of the subject development or qualified sewer construction.

## § 315.—Maintenance and Monitoring Plan Submittal

The **maintenance** and monitoring plan submittal shall describe all measures appropriate for the **development** during the construction phase such that requirements of <u>Article 4</u>, <u>Article 5</u>, <u>Article 6</u>, and <u>Article 7</u> are met, and for the post-construction phase such that all the requirements of <u>Article 9</u> of this **Ordinance** are met. Such submittal shall include the following when applicable:

- 1. A schedule of implementation of the **erosion** and **sediment** control plan including, but not limited to:
  - A. A statement that installation of **erosion and sediment control practices** will occur prior to any soil disturbance;
  - B. A schedule for construction activities, including stabilized construction entrance installation, **sediment** trapping facility installation, **site** clearing, stockpiling, grading, construction waste disposal, temporary and permanent **stabilization**, and removal of temporary **erosion and sediment control practices**;

- C. A schedule for inspection, reporting, and maintenance of all erosion and sediment control practices; and
- D. Contact information for the party responsible for implementation and maintenance of the **site** soil **erosion** and **sediment** control plan;
- A scheduled perpetual maintenance program for stormwater facilities, volume control practices, and compensatory storage including, but not limited to:
  - A. Planned maintenance tasks and frequency of each task such as removal of sediment, debris, mowing and pruning of vegetation, and restoration of eroded areas;
  - B. Identification of the responsible parties for performing the maintenance tasks; and
  - C. A description of applicable temporary and permanent access and maintenance easements granted or dedicated to, and accepted by, a governmental entity.
- A scheduled perpetual maintenance program for qualified sewer construction including, but not limited to:
  - A. Planned **maintenance** tasks and frequency of each task for the removal of objectionable wastes, fats, oils and grease, or any **other wastes** collected in private pre-treatment or separator **structures**;
  - B. Planned routine maintenance for all private lift station and pumping facilities;
  - C. Operation maintenance agreements for all private service sewers providing service to multiple owners;
  - D. Identification of the responsible parties for performing the maintenance tasks; and
  - E. A description of applicable temporary and permanent access and **maintenance** easements granted or dedicated to, and accepted by, a governmental entity.
- 4. If wetland mitigation is required, a wetland mitigation document shall be developed in accordance with §604 of this Ordinance. This document shall include:
  - A. Proposed wetland hydrology and an inundation and duration analysis;
  - B. Proposed soils and soil management activities;

- C. Proposed planting zones, species, quantities, sizes, locations, specifications, methodologies, and details;
- D. Proposed maintenance and monitoring plan with maintenance activities and performance criteria outlined;
- E. Schedule of earthwork, planting, monitoring, and maintenance;
- F. A plan for the continued management, operation, and maintenance of the wetland mitigation measures including the designation of funding sources and the person responsible for long term operation and maintenance; and
- G. A description of applicable temporary and permanent access and maintenance and conservation easements granted or dedicated to and accepted by a governmental entity; and
- 5. If riparian mitigation is required, a riparian environment mitigation document shall be developed in accordance with §607 of this Ordinance. This document shall include:
  - A. The proposed methods which will allow naturalizing to occur, such as meandering, pools, or riffles for relocated channels. Methods proposed are expected to be able to withstand all events up to the **base flood** without increased **erosion**;
  - B. The methods by which the normal flow within the channel will be diverted to construct the new or relocated channel;
  - C. The erosion and sediment control practices to be utilized to minimize and control sediment and degradation of downstream water quality;
  - D. The appropriate hydrologic and hydraulic methods analyzing the impacts on flood flows and flood elevations (to be provided in the floodplain and floodway submittal) meeting all other requirements in the Ordinance, including the floodplain/floodway requirements outlined in §601 and §602 of this Ordinance;
  - E. Proposed planting zones, species, quantities, sizes, locations, specifications, methodologies, and details;
  - F. Proposed **maintenance** and monitoring plan with **maintenance activities** and performance criteria outlined;
  - G. Scheduling of earthwork, planting, maintenance, and monitoring;

- H. A plan for the continued management, operation, and **maintenance** of the **riparian environment** mitigation measures, including the designation of funding sources and the **person** responsible for long-term operation and **maintenance**; and
- I. A description of applicable temporary and permanent access and maintenance and conservation easements granted or dedicated to, and accepted by, a governmental entity.

#### § 316. Record Drawings

- Upon completion of development, record drawings of the site stormwater plan sheet(s), volume control practices, detention facilities, and stormwater facilities shall be submitted to the District. Record drawings shall consist of the following as necessary:
  - A. Record topography with one foot contours;
  - B. Record utility plans; and
  - C. Cross sections.
- 2. All record drawings shall contain benchmark information and reference a vertical datum.
- 3. Record drawing calculations shall be required showing the as-built volume of compensatory storage. As-built compensatory storage volume calculations shall incrementally determine both cut and fill volumes within the regulatory floodplain as follows:
  - A. Below the 10 year flood elevation; and
  - B. Between the 10 year flood elevation and BFE.
- Record drawing calculations shall be required showing the as built volume of the volume control-practices.
- Record drawing calculations shall be required showing the as built volume of the detention facility.
- 6. If the constructed grades, geometries, or inverts of stormwater facilities, volume control practices, or detention facilities are not in conformance with the approved plans, the co-permittee shall be responsible for any modifications required for compliance with this Ordinance.

- 7. Record drawings shall be prepared, signed, and sealed by a Professional Engineer or a Professional Land Surveyor. The record calculations shall be prepared, signed, and sealed by a Professional Engineer.
- Record drawings of all qualified sewer construction with relevant dimensions and elevations.

#### § 317. Permit Fees

- The District shall establish a schedule of permit fees in accordance with the provisions of this Ordinance, which may be amended from time to time. The Schedule of permit fees is included in Appendix F of this Ordinance.
- An authorized municipality may establish a schedule of permit fees in accordance with the provisions of this Ordinance, which may be amended from time to time.
- Fees shall be based upon the costs either the District or authorized municipality incurs for all aspects of the permitting process, including, but not limited to, review of permit applications and inspections.
- 4. A co-permittee shall pay all relevant permit fees at the time of application for a Watershed Management Permit. Permit fees shall be refunded if the permit application is cancelled subject to the conditions of §1401.3 of this Ordinance. Base fees, and other completed review fees, are considered non-refundable. See <u>Appendix F</u> of this Ordinance for a schedule of permit fees.

#### § 318. Terms of Permit/Denial - Appeal

- 1. Upon receipt of a complete Watershed Management Permit application, either the District or an authorized municipality may:
  - A. Request clarifications or revisions from the co-permittee;
  - B. Issue a Watershed Management Permit;
  - C. Issue a Watershed Management Permit with special conditions in accordance with this Ordinance; or
  - D. Deny the application for a Watershed Management Permit.
- 2. Any co-permittee aggrieved by the special conditions or denial of a Watershed Management Permit may appeal said denial or special conditions as specified in <u>Article</u> <u>13</u> of this Ordinance.

### § 319. Construction Timeline Requirements and Approval of Plan Revisions

- 1. Construction activities authorized under a Watershed Management Permit must be initiated within one year following the date of permit issuance. Failure to commence construction activities within one year following the date of permit issuance renders the issued Watershed Management Permit null and void.
- Construction activities authorized under a Watershed Management Permit must be completed within three years following the date of permit issuance.
- 3. If construction activity has been started but is not completed within three years of the date of issuance of a Watershed-Management Permit and the co-permittee intends to pursue the permitted activity, then the co-permittee shall submit a written request for an extension. Upon receipt of such request, either the District or an authorized municipality may grant an extension for construction activities under a Watershed Management Permit.
- 4. After issuance of a Watershed Management Permit, all material revisions to the plans require the approval of either the District or an authorized municipality. The co-permittee shall submit a written request for approval, the appropriate fee, and the revised plans to either the District or an authorized municipality. If either the District or authorized municipality determines that the revised plans are in compliance with the then current requirements of this Ordinance, an approval of the revised plans will be issued.

# **ARTICLE 4. REQUIREMENTS FOR EROSION AND SEDIMENT CONTROL**

# § 400. Erosion and Sediment Control General Requirements

- 1. All projects shall incorporate erosion and sediment control practices. The erosion and sediment control practices of Aany development project requiring a Watershed Management Permit as specified in §201 of this Ordinance shall comply with the requirements of Article 4 of this Ordinance.
- 1.2. All co-permitteesapplicants shall submit the documents specified in \$302Article 3 of this Ordinance to demonstrate compliance and must develop an erosion and sediment control planto verify compliance with the requirements in Article 4 of this Ordinance.
- All-developments that are subject to National Pollutant Discharge Elimination System (NPDES) Permit ILR-10 shall meet the submittal and approval requirements of ILR-10.
- 3. All developments shall incorporate erosion and sediment control practices into the initial site plan. Primary emphasis should be placed on erosion control practices as they are preventative source controls, while sediment control practices are secondary measures designed to contain eroded soil after it is in transport.
- 4.3. For all developments projects that discharge directly to Jurisdictional Waters of the U.S., the hydraulic and hydrologic design of the erosion and sediment control plan shall be designed for a storm event equal to or greater than a 25-year, 24-hour storm event.
- 5.4. All developments projects that are subject to National Pollutant Discharge Elimination System (NPDES) Permit ILR-10 shall meet the submittal and approval requirements of ILR-10.
- 6.5. Design criteria and specifications for erosion and sediment control practices shall be taken from the Illinois Urban Manual, as amended.
- **7.6.** Where criteria and specifications are not provided in the **Illinois Urban Manual**, the design criteria and specifications shall be taken from the **TGM**.
- 8.7. Other erosion and sediment control practices that are equally effective as those in the Illinois Urban Manual may be used if either the District or an authorized municipality provides prior written approval.
- 9.8. Erosion and sediment control practices shall be functional before disturbances are made to the site.

# § 401. Temporary Erosion <u>and Sediment</u> Control Requirements

- 1.All waste generated as a result of site-developmentprojects including, but not limited to,<br/>any building waste, concrete truckor mortar washout, chemicals, litter, sanitary waste, or<br/>any other waste shall be properly<br/>legally disposed of and shall be prevented from being<br/>transported offsite by either wind or water.
- 2. Flood protection areas shall be protected with a minimum of a double-row silt fence or equivalent measure.
- 3. Soil stockpiles or other construction materials shall not be located within flood protection areas or their buffers.
- 4. Temporary stream crossings used during construction shall be designed to convey a 2year, 24-hour flood event without overtopping unless either the District or an authorized municipality approves a more frequent design event. In addition, the following conditions shall be met:
  - A. Temporary stream crossings shall not reduce the carrying capacity of the channel;
  - B.The entire crossing shall be designed to withstand hydrodynamic, hydrostatic, and<br/>erosive forces up to the base flood event without washing out;
  - C. Upon completion of construction, the temporary stream crossings shall be entirely removed and the stream bed and banks restored to a stable non-erosive condition that incorporates native vegetation where appropriate; and
  - D.Erosion and sediment control practices shall be implemented and maintainedduring installation, maintenance, and removal of temporary stream crossings.
- 5. Temporary erosion control practices shall meet the following:
  - A. Existing vegetation shall be preserved where practicable to minimize the area of soil disturbance.
  - B. Selection of appropriate <u>temporary</u> erosion control practices shall consider:
    - (1) Seasonal, topographic, and maintenance limitations;
    - (2) The susceptibility of soils to **erosion**; and
    - (3) Proximity to flood protection areas.

- C. Temporary erosion control practices are stabilization measures that include, but are not limited to, protection of existing vegetation or establishment of new vegetation, such as seeding and sod stabilization, mulches and soil binders, geotextiles, erosion control blankets, plastic covers and mats, wind and dust control measures, stormwater conveyance channels, and velocity dissipation measures.
- D.C. Appropriate erosion control practices shall be incorporated Areas where the existing ground cover does not consist of appropriate stabilizing vegetation in the portions of the site-property holding not under current development where the existing ground cover does not consist of appropriate stabilizing vegetation so as to protect against discharges from upstream areas, or discharges to downstream areas.shall incorporate appropriate erosion control practices.
- **E.D.** Temporary **eErosion control practices** shall be maintained on a year-round basis during construction and any periods of construction shutdown until permanent stabilization is achieved.
- F.E. For **projects** involving phased construction, the portions of the site-project area where construction activities have temporarily or permanently ceased must have stabilization practices completed within seven (7) days, except:
  - (1) Where precluded by snow cover, **erosion control practices** shall be completed as soon as practicable; or
  - (2) Where construction activity resumes on that portion of the site-project within fourteen (14) days from when activities ceased.
- G.F. If a soil stockpile is to remain dormant or undisturbed:
  - (1) For time periods between thirty (30) days and twelve (12) months, temporary stabilization shall be completed within seven days of the formation of the stockpile; or
  - (2) For time periods of more than twelve (12) months, permanent stabilization of the stockpile shall be completed within seven days of the formation of the stockpile.
- H. Any trenches, holes, or other excavations required for utility installation shall be protected at the end of each workday.

I. Development sites shall incorporate appropriate erosion control practices that reduce the potential for wind erosion.

- J.G. Velocity dissipation measures shall be placed at discharge locations and along the length of any **outfall** channel, as necessary, to provide a non-erosive velocity flow so that the natural, physical, and biological characteristics and functions of the channel are maintained and protected.
- K. Erosion control practices shall be functional before disturbances are made to the site.
- **Earthen embankment side slopes shall not exceed 3:1 (horizontal to vertical) and shall be stabilized with an erosion** control blanket.
- 2.6. Temporary sediment control practices Requirements shall meet the following:
  - A. Selection of appropriate **sediment control practices** shall consider:
    - (1) Seasonal, topographic, and **maintenance** limitations;
    - (2) Amount of tributary drainage area; and
    - (3) Proximity to flood protection areas.
  - B. Sediment control practices include, but are not limited to, silt fences, fiber rolls and berms, storm drain inlet controls such as barriers and inserts, entrance and exit controls, sediment traps, basins, and check dams. Straw bales shall not be used as sediment control practices.
  - C. Perimeter sediment control practices shall be installed and functioning prior to soil disturbance.
  - **D.B.** Sediment control practices shall be <u>continuously</u> maintained on a year-round basis during construction and any periods of construction shutdown until permanent stabilization is achieved.
  - **E.C.** Sediment control practices shall intercept all runoff from disturbed areasprojects before runoff leaves the site under the following conditions:
    - (1) **Disturbed areas**<u>Projects</u> draining less than one acre shall be protected by silt fence or equivalent; or
    - (2) Disturbed areasProjects draining one or more than one acre shall be protected by a silt fence and a sediment basin or equivalent, which shall be:
      - (a) Sized to intercept the 2-year, 24-hour **runoff** volume from the **tributary drainage area**; and

- (b) Located at the lowest point of the disturbance.
- F.D. All storm<u>water facilities</u> drain inlets draining disturbed areas the project area shall be protected with an appropriate sediment control practice.
- G.E. A stabilized construction entrance/exit shall be provided-to prevent soil from being tracked or deposited onto public or private roadways. Any soil reaching a public or private roadway shall be removed immediately and transported to a controlled **sediment** disposal area.
- F. If a soil stockpile is created on the **site**, pPerimeter **sediment** controls <u>are required</u> for anyshall be placed around the stockpiles created for the **project**-immediately.
- H.G. Construction dewatering operations shall be designed and operated so that water discharged from a siteproject will meet the requirements set forth by the State of Illinois water quality standards, as set forth in Title 35, Subtitle C, Chapter I, Part 302, Subpart B, of the Illinois Administrative Code.

### § 402. Construction Site Management Requirements

- All waste generated as a result of site development including, but not limited to, any building waste, concrete truck washout, chemicals, litter, sanitary waste, or any other waste shall be properly disposed of and shall be prevented from being transported offsite by either wind or water.
- 2.<u>1-</u>Flood protection areas shall be protected with a minimum of a double-row silt fence or equivalent measure.
- 3.<u>1.</u>Soil stockpiles or other construction materials shall not be located within flood protection areas or their buffers.
- 4.<u>1.</u> Temporary stream crossings used during construction shall be designed to convey a 2 year, 24 hour flood event without overtopping unless either the District or an authorized municipality approves a more frequent design event. In addition, the following conditions shall be met:
  - A. Temporary stream crossings shall not reduce the carrying capacity of the channel;
  - B.<u>A.</u> The entire crossing shall be designed to withstand hydrodynamic, hydrostatic, and erosive forces up to the **base flood** event without washing out;
  - C.<u>A.</u> Upon completion of construction, the temporary stream crossings shall be entirely removed and the stream bed and banks restored to a stable non-erosive condition that incorporates native vegetation where appropriate; and

D.<u>A. Erosion and sediment control practices shall be implemented and maintained</u> during installation, maintenance, and removal of temporary stream crossings.

## **§ 403. § 402.** Permanent Erosion Control Requirements

- 1. Permanent **erosion control practices** shall be initiated within seven days following the completion of soil disturbing activities.
- 2. All temporary **erosion** and **sediment control practices** shall be maintained until permanent stabilization practices are achieved by at least one of the following:
  - A. The establishment of a uniform (e.g., evenly distributed, without large bare areas) perennial vegetative cover with a density of 70 percent on all unpaved areas and areas not covered by permanent **structures**; and
  - B. Installation of riprap, gabions, or other non-vegetative practices.
- All temporary erosion and sediment control practices shall be removed within thirty (30) days after permanent stabilization is achieved in accordance with §403.2 of this Ordinance.

# **ARTICLE 5. REQUIREMENTS FOR STORMWATER MANAGEMENT**

# § 500. General Site Development and Stormwater Management Information

- 1. All **developments** shall meet the requirements specified for general site development specified in §501, Article 4, and Article 5 of this **Ordinance**, and shall also meet any applicable requirements of Article 6, and Article 7 of this **Ordinance**.
- 2. All <u>co-permitteesapplicants</u> shall submit the documents specified in <u>Article 3</u> to verify compliance with the requirements in <u>Article 5</u> of this **Ordinance**.
- 3. Development in combined sewer areas shall collect, route and discharge stormwater to the waterway as required in §502.19 of this Ordinance.
- Analysis, design, and performance standards of all stormwater facilities required for development shall be consistent with the TGM for the Ordinance.
- **5.3. Stormwater facilities** constructed under the provisions of this **Ordinance** shall be maintained according to the criteria and guidelines established in <u>Article 9</u> of this **Ordinance**.
- 6.4. Stormwater facilities shall meet the <u>Aanalysis</u>, design, and performance standards requirements of all stormwater facilities required for development shall be consistent with the TGM for the specified in Article 5 of this Ordinance and the TGM.
- 7.5. For all **developments**, **sStormwater facilities** shall be designed to comply with Illinois drainage law in addition to the requirements of this **Ordinance**.
- 8.6. For any development subject to an intergovernmental agreement listed in <u>Appendix G</u> of this Ordinance, the terms of the intergovernmental agreement shall prevail over any conflicting requirements of <u>Article 5</u> of this Ordinance.

### § 501. General Site Development and Stormwater Management Requirements

- 1. **Development** shall not:
  - A. Increase flood elevations or decrease flood conveyance capacity upstream or downstream of the area under the ownership or control the property holding of the co-permittee;
  - B. Pose any increase in **flood** velocity or impairment of the hydrologic and hydraulic functions of streams and **floodplains** unless a **water resource benefit** is realized;
  - C. Unreasonably or unnecessarily degrade surface or ground-water quality; and

- D. Result in any new or additional expense to any **person** other than the **applicant** as <u>a result of **stormwater** discharge; and</u>
- **D.**<u>E.</u> Violate any provision of this **Ordinance** either during or after construction.
- 2. **Development** shall meet the **site**-stormwater management requirements of <u>Article 5</u> as summarized in Table 2 of this **Ordinance**.
- 3. <u>Development that incorporates in-kind replacement with green infrastructure may be</u> <u>considered non-gualified development.</u>
- 4. The **District** or an **authorized municipality** may issue a<u>A</u> **Watershed Management Permit** may be issued without the **co-applicant** providing **stormwater**-detention **facilities**-for the undeveloped area within the entire **parcel property holding**, and <del>place a special condition</del> on-the **Watershed Management Permit** will require Schedule L per §302.2.B(6) of this **Ordinance**.requiring **stormwater detention** facilities to be provided by the **co-applicant** for future **development** on the parcel. The **co-applicant** shall submit Schedule L with the **Watershed Management Permit**, which shall be recorded with the Cook County Recorder of Deeds, as an encumbrance against the entire **parcel**.

. . . .

Table 2. Summary of <del>Site</del> Stormwater Management Requirements <sub>1.2</sub>					
Summary	1	• •			
<b>Development Type</b> (See <u>Appendix A</u> for definitions)	§502	§503	§504		
	Runoff	Volume Control	Detention		
	Requirements	Requirements <sub>2</sub>	Requirements <sub>2</sub>		
Single-Family Home	Exempt	Exempt	Exempt		
Residential Subdivision on property holdings	Parcels	Parcels	Parcels		
	≥	2	≥		
	1 acre	1 acre	5 acres		
Multi-Family Residential on property holdings	Parcels	Parcels	Parcels		
	2	2	≥		
	0.5 acre	0.5 acre	3 acres <sup>‡</sup>		
Non-Residential on property holdings	Parcels	Parcels	Parcels		
	≥	2	≥		
	0.5 acre	0.5 acre	3 acres <sup>‡</sup>		
Open Space on property holdings	<u>≥ 0.5 acre</u>	Not Applicable	Not Applicable		
Right-of-Way when new impervious area	New Impervious Area	New Impervious Area	New Impervious Area		
	≥	2	≥		
	1 acre	1 acre <sup>+</sup>	$1 \operatorname{acre}^{\dagger}$		

	Parcels				
Open Space	≥	Not Applicable	Not Applicable		
	<del>0.5 acre</del>				
<sup>1</sup> Site s <u>S</u> tormwater management requirements <u>do not apply to</u> are not required for <u>demolition or</u> maintenance activities as defined in Appendix A of the WMO.					
<sup>2</sup> Requirements are applicable when a Watershed Management Permit is required under §201 of the WMO this Ordinance.					
<sup>†</sup> Where practicable.					
<sup>*</sup> Starting the effective date of the WMO this Ordinance, any new development on within the parcel property holdings that totals either individually or in the aggregate to greater than or equal to more than one-half (0.5) of an acre.					
NOTE: The term "parcel" includes all ce	ntiquous ownership or interest, as a	l <del>efined in Appendix A</del>			

### § 502. Site Runoff Requirements

- 1. The requirements of this section shall apply to any of the following when a Watershed Management Permit is required under §201 of this Ordinance:
  - A. **Residential subdivision development** on **parcels** <u>property holdings</u> totaling greater than or equal to one (1) acre-or more;
  - B. **Multi-family residential development** on **property holdings** parcels totaling greater than or equal to one-half of an acre (0.5 acre)-or more;
  - C. **Non-residential development** on **property holdings parcels** totaling greater than or equal to one-half of an acre (0.5 acre)-or more;
  - D. <u>Open space development on parcels-property holdings totaling-greater than or</u> equal to one-half of an acre (0.5 acre)-or more.; and
  - E. **Right-of-way development** with new impervious area totaling greater than or equal to one (1) acre-or more of new impervious area, where practicable; and
  - F. Open space development on parcels totaling one-half of an acre (0.5 acre) or more.
- 2. Transfers of waters between **watersheds** shall be prohibited except when such transfers will-do not violate any of the provisions of §501.1 of this **Ordinance**.
- 3. Concentrated discharges from **stormwater facilities** must enter conveyance systems that are:
  - A. <u>Contained within public a rights-of-way or a public easements.; or</u>

B. Capable of <u>carrying-conveying</u> the **design runoff rate** without increasing **flood** or erosion damages downstream or on adjacent property for the 2-year, 10-year, and 100-year storm events using the methodology provided in §502.9 of this <u>Ordinance.; or</u>

C. Contained within public rights-of-way or public easements.

- 4. <u>Minor stormwater systems shall be sized to convey runoff from the tributary area under</u> <u>fully developed conditions consistent with the design requirements of the local</u> <u>jurisdiction or existing stormwater systemfacility</u>.
- 5. <u>Major stormwater systems shall be sized to convey the design runoff rate of the 100-year storm event using the methodology providedspecified in §502.9 of this Ordinance. The design runoff rate for any major stormwater systems shall include the calculated flowsrunoff from all the tributary areas upstream of the point of design without increasing flood or erosion damages downstream or on adjacent properties.</u>
- 6. <u>Major stormwater systems shall be located within a right-of-way or a public easements</u> <u>or rights-of-way</u> explicitly providing public access for maintenance of such facilities.
- 7. Upstream tributary flows mustshall be considered for all developments and safely routed around or through or around the siteproject in the following manner depending on whether detention is required per §504.1 of this Ordinance:
  - A. <u>Where siteWhen detention is not required in §504.1 of this Ordinance</u>, the copermitteeapplicant shall demonstrate that the development will not increase velocities or flows downstream or on adjacent properties for the 2-year, 10-year, and 100-year storm events, at a minimum, using critical duration analysis and the methodology provided specified in §502.9 of this Ordinance; and
  - B. <u>Where site When detention is required in §504.1</u>, the requirements of §504.11 of this Ordinance apply.
- 8. The runoff or and flood water storage function of depressional storage on the site-shall be preserved. For developments where the When depressional storage is altered, the depressional storage mustshall be compensated in the following manner depending on whether site-detention is required per §504.1 of this Ordinance:

- A. <u>Where siteWhen detention is not required, the co-permitteeapplicant shall demonstrate that the proposed-development does not increase velocities, flows, or flood elevations downstream nor on adjacent properties for the 2-year, 10-year, and 100-year storm events of a 24-hour duration.— The analysis shall utilizeuse the methodology described specified in §502.9 of this Ordinance and shall include the upstream tributary flow-areas to the existing depressional storage area; and</u>
- B. <u>Where site When detention is required, the requirements of §504.6 of this</u> <u>Ordinance shall apply.</u>
- 9. <u>The **Ddesign runoff rates** for major stormwater systems</u>-shall be calculated by using <u>an</u> event hydrograph methods with a critical duration analysis. <u>The Ee</u>vent hydrograph methods must-shall be HEC-1-(SCS runoff method)</u>, HEC-HMS<sub>7</sub> or TR-20 using NRCS curve number methodology, or a method approved by the District. <u>A critical duration analysis</u> is required for all methods. <u>The Ee</u>vent hydrograph methods shall incorporate the following assumptions:
  - A. Antecedent Moisture Runoff Condition II;
  - Bulletin 70 (1989) northeast\_northeast-sectional frequency distributionsrainfall statistics shall be used for rainfall depths of rainfall for Watershed Management
     Permit applications accepted by the District prior to January 1, 2020; and or
  - C. Bulletin 70 (2019) northeast—sectional frequency distributions of rainfall for Watershed Management Permit applications accepted by the District on or after January 1, 2020; and
  - C.D. Appropriate Huff rainfall time distributions of rainfall shall be used when performing the critical duration analysis.
- 10. Minor stormwater systems shall be sized to convey runoff from the tributary area under fully developed conditions consistent with the design requirements of the local jurisdiction or existing stormwater system.
- 11. Major stormwater systems shall be sized to convey the design runoff rate of the 100year storm event using the methodology provided in §502.4 of this Ordinance. The design runoff rate for major stormwater systems shall include the calculated flows from all the tributary areas upstream of the point of design without increasing flood or erosion damages downstream or on adjacent properties.

- 12.10. Drain tiles that are is found on the site during design or construction of the development shall be removed or replaced and the conveyed flow shall be incorporated into the development's new site drainage plan system or removed and incorporated into the new site drainage system, based upon their existing capacity and capability to properly convey low flow groundwater and upstream flows in a manner that shall not cause damage to upstream and downstream structures, land uses, or existing stormwater facilities. The co-permittee shall ensure that:
  - A. The new site drainage plan shall not cause damage to upstream and downstream structures, land uses, or existing stormwater facilities;
  - B. Drain tiles that receive **upstream tributary flows** shall maintain drainage service during construction until the new **stormwater** system can be installed for a permanent connection;
  - C. Replaced drain tile shall be properly reconnected to the downstream system and located within a public right-of-way or dedicated easement and marked on the record drawings; and
  - D. Drain tiles are not tributary to either a sanitary sewer or combined sewer.
- 13. Major stormwater systems shall be located within easements or rights of way explicitly providing public access for maintenance of such facilities.
- 14. Upstream tributary flows must be considered for all developments and safely routed through or around the site in the following manner:
  - A. Where site detention is not required in §504.1 of this Ordinance, the co-permittee shall demonstrate that the development will not increase velocities or flows downstream or on adjacent properties for the 2-year, 10-year, and 100-year storm events, at a minimum, using critical duration analysis and the methodology provided in §502.4 of this Ordinance; and
  - B. Where site detention is required in §504.1, the requirements of §504.10 of this
     Ordinance apply.
- 15. The runoff or flood water storage function of depressional storage on the site shall be preserved. For developments where the depressional storage is altered, the depressional storage must be compensated in the following manner depending on whether site detention is required per §504.1 of this Ordinance:

- A. Where site detention is not required, the co-permittee shall demonstrate that the proposed development does not increase velocities, flows, or flood elevations downstream nor on adjacent properties for the 2 year, 10 year, and 100 year storm events of a 24-hour duration. The analysis shall utilize the methodology described in §502.4 of this Ordinance and include the upstream tributary flow areas to the existing depressional storage; and
- B. Where site detention is required, the requirements of §504.5 of this Ordinance shall apply.
- 16. All developments shall provide a separate sanitary sewer and a separate storm sewer within the property lines of the development.
- 17.11. The Mmaximum stormwater runoff inundation depths on roads and parking lots for all development shall not exceed twelve (12) inches. Maximum flow depths on roads for all development shall not exceed twelve (12) inches during the base flood condition.
- 18. Maximum detention depths on new parking lots shall be designed for protection against damages caused by stormwater detention inundation, which shall not exceed twelve (12) inches. The inundation hazard below the 100 year high water elevation shall be clearly posted.
- 19. For developments adjacent to a floodplain, the lowest floor in new buildings or additions to existing buildings shall be:
  - A. Elevated to the FPE as determined by §601.9 of this Ordinance; or
  - B. Floodproofed or otherwise protected to prevent the entry of surface stormwater or floodwater below the FPE and such that the lowest entry elevation of the building is at or above the FPE; and
  - C. Floodproofing devices should be operational without human intervention. If electricity is required for protection against flood damage, there shall be a backup power source that will activate without human intervention.
- 12. The lowest floor in new buildings, or added foundation expansions to existing buildings, shall be elevated, floodproofed, or otherwise protected to at least one (1) foot above the following elevations to prevent the entry of surface stormwater:
  - A. The design elevation associated with the **design runoff rate** of an adjacent to a **major stormwater system** as sized in §502.5 of this **Ordinance**;

- D.B. The lowest floor in new buildings, or added to existing buildings, The design elevation associated with the 100-year high water elevation of an adjacent to a detention facility as designed inper §504.13 of this Ordinance-shall be elevated, floodproofed, or otherwise protected with a minimum of one foot of freeboard for the base flood condition to prevent the entry of surface stormwater;
- C. The design elevation associated with or a **detention facility** the overflow path of an adjacent **detention facility** as designed in per §504.13.D of this **Ordinance**; and shall be elevated, **floodproofed**, or otherwise protected to at least one foot above the design elevation associated with the **design flow rate** to prevent the entry of surface **stormwater**.
- D. The **BFE** or any other tailwater conditions shall be incorporated into the design elevations of §502.12.A-C of this **Ordinance**.
- 20. The lowest floor in new buildings, or added to existing buildings, adjacent to a detention facility as designed in §504.11 of this Ordinance shall be elevated, floodproofed, or otherwise protected with a minimum of one foot of freeboard for the base flood condition to prevent the entry of surface stormwater.
- 21. To the extent practicable, all **runoff** from rooftops and parking lots that does not discharge into a **detention facility** shall be directed onto pervious surfaces.
- 22.13. Proposed developments that discharge When stormwater discharge is proposed into a private sewer stormwater facility, the applicant shall obtain written permission from the sewer facility owner.
- 23.14. <u>Proposed developments that propose offsite</u><u>When construction is proposed on private</u> <u>property and outside the property holdings</u>, the <u>applicant</u> shall obtain written permission from the property <u>owner</u> and obtain any required easements.
- 24.15. To the extent practicable, all **runoff** from rooftops and parking lots that does not discharge into a **detention facility** shall be directed onto pervious surfaces.
- 25.16. <u>All developments shall provide a</u> A separate sanitary sewer and a separate storm sewer shall be provided within the property holding lines of the development.
- 26.17. <u>Development in When located within the combined sewer areas, stormwater shall be</u> collected, routed, and discharged stormwater into either a waterway or storm sewer a stormwater facility tributary to a waterway when<u>if</u>:
  - A. <u>Any boundary of the **developmentproject** is within one-eighth (1/8) of a mile of either a **waterway** or **storm sewer**; or</u>

- B. <u>Any boundary of the **development project** is within one-fourth (1/4) of a mile of either a **waterway** or **storm sewer** if practicable.</u>
- <u>18.</u> The co-permitteeapplicant shall procure any required federal, state, or local permits for stormwater discharges to a waterway.
- 27. Development-in-combined sewer areas shall collect, route and discharge stormwater-to either a waterway or storm sewer-if:
  - A. Any boundary of the **development** is within one-eighth (1/8) of a mile of either a waterway or storm sewer; or
  - B. Any boundary of the development is within one-fourth (1/4) of a mile of either a waterway or storm sewer if practicable.
- 28. Proposed developments that propose offsite construction on private property shall obtain written permission from the property owner and obtain any required easements.
- 29. Watertight connections are required for any storm sewer, sanitary sewer, or combined sewer, excluding underdrains, tributary to a combined sewer. Watertight connections per sanitary sewer standards are required between sewer segments and all manholes, inlets, and structures.
- 30. **Underdrains** shall not be tributary to a **combined sewer**, unless:
  - A. Separation is provided upstream of the receiving **combined sewer**;
  - B. The **underdrain** is intended to protect a **building** or **structure** foundation and cannot discharge to a **storm sewer**; or
  - C. The **underdrain** is used in conjunction with green infrastructure and conforms to §701.2.H of this **Ordinance**.

-Underdrains shall not be directly connected to any sewer tributary to a combined sewer without backflow prevention.

#### § 503. Site Volume Control Requirements

- 1. The requirements of this section shall apply to any of the following when a **Watershed Management Permit** is required under §201 of this **Ordinance**:
  - A. **Residential subdivision development** on <u>property holdings parcels totaling</u> <u>greater than or equal to one (1)</u> acre or more;

- B. **Multi-family residential development** on **property holdings parcels** totaling greater than or equal to one-half of an acre (0.5 acre) or more;
- C. **Non-residential development** on **property holdings parcels** totaling greater than or equal to one-half of an acre (0.5 acre) or more; and
- D. **Right-of-way development** with new impervious area totaling greater than or equal to one (1) acre or more of new impervious area, where practicable.
- 2. The first inch of **runoff** from the **impervious area** of **development** on the **site** shall be the **volume control storage**.
- 2.3. Volume control storage practices is are required to capture the volume control storage for all development with impervious area greater than or equal to 0.10 acre. Development with impervious area less than 0.10 acre shall provide volume control storage practices where practicable.
- 3.4. Volume control practices shall provide treatment of the volume control storage. The vVolume control practices shall be designed provided according to the following hierarchy:
  - A. **Retention-based practices** with quantifiable storage capacity shall be the primary form of water quality treatment. **Retention-based practices** shall be provided onsite and shall:
    - (1) Be sized to retain and infiltrate <u>or reuse</u> the **volume control storage**;
    - (2) Include, but not be limited to: infiltration trenches, infiltration basins, porous pavement, bio retention systems, dry wells, open channel practices fitted with check dams, retention storage below the outlet of a detention facility, and constructed wetlands that have quantifiable storage; and
    - (2) Provide pretreatment measures to protect the functionality of retention-based practices where necessary. Flow-through practices included in §503.3.C of this Ordinance may be used to meet the pretreatment requirement where appropriate;
    - (3) <u>Be designed to incorporate a backflow prevention device when discharging</u> into a **combined sewer** system or a **storm sewer** system that is tributary to **District water reclamation facilities**; and
    - (4) Be located outside of the **regulatory floodway**.

- B. If all means of providing volume control storage retention-based practices onsite are technically infeasible and documented, offsite volume control practicesretention-based practices may be constructed utilized if all of the following conditions are met:
  - (1) The co-permitteeapplicant demonstrates that site constraints prevent the development from providing <u>retention-based practices</u> onsite to retain the full volume of the volume control storage onsite;
  - (2) The **parcel** area is less than ten (10) acres;
  - (3)(2) When <u>Runoff</u> from the development <u>site</u> utilizing offsite <u>volume</u> <u>controlretention-based</u> practices <u>is tributary to a waterway</u>, including when located within the <u>combined sewer area</u>, must be routed through a <u>onsite</u> flow-through practices <u>shall</u> be provided located on the <u>parcel</u> for <u>sites</u> and sized to treat the <u>volume control storage</u> as it passes through the practice; and <del>in</del> which <u>runoff</u> is tributary to a <u>waterway</u>; and
  - (4)(3) Volume control storage is traded and provided in a retention-based practice, partially or fully offsite, and located within the same subwatershed. The traded offsite volume controlretention-based practice utilized shall be located within the same watershed planning area as the development and meet all of the following conditions:
    - (a) Be approved under a **Watershed Management Permit** meeting all of the requirements of this <u>Article 5</u> of this **Ordinance**;
    - (b) Provide sufficient volume storage for the associated traded development, above and beyond any volume storage required for by the offsite development retention-based practice's permit and any of the offsite retention-based practice's storage that was utilized by any other traded developments utilizing the volume control storage;
    - (c) Capture equivalent impervious stormwater runoff from a parcel that is not tributary to an existing volume controlretention-based practice;
    - (d) Be functional before <u>the applicant requests final inspection of the</u> <u>utilization toward meeting the volume control storage</u> <u>requirements of any</u> associated <u>traded\_development\_with a site</u> <u>constraint;</u>

- (e) Provide a trade agreement for perpetual maintenance of the offsite volume control practice between all parties that have an interest in the offsite volume control practice and obligates the parties' successors and assigns to perpetually maintain the offsite volume control practice; and
- (f) Record the recording submittal specified in §307 of this **Ordinance** with Cook County to ensure perpetual existence, function, trade agreement, and **maintenance**.
- C. If all means of providing onsite and **offsite retention-based practices** are technically infeasible and documented, and <u>the **applicant**</u> demonstrates that a qualifying site constraints exists that prevents the use of <u>onsite</u> retention-based practices to retain the <u>full</u> volume control storage in full, the following compliance alternatives shall be applicable:
  - The co-applicant may reduce the volume control storage may be reduced by twenty-five percent (25%) for every one five-percent (1%) (5%) of reduced existing impervious area reduced;
  - (2) Sites-When tributary to a combined sewers system or a storm sewer system that is tributary to District water reclamation facilities, shall provide detained detention volume equivalent to the required volume control storage, shall be provided in the following manner depending on whether detention is required per §504.1 of this Ordinance the following:
    - (a) <u>Sites in which When detention is not required, shall provide a</u> <u>detention facility shall be provided for the required volume</u> <u>control storage.</u>
    - (b) Sites When detention is required to provide detention under §504 of this Ordinance, of the WMO must provide detention volume equivalent to the volume control storage shall be provided in addition to the required detention volume required; and
  - (3) Sites in which detention is not required shall provide a detention facility for the required volume control storage.
  - (4)(3) When Sites-tributary to a waterway, including those-when located within the combined sewer area, <u>flow-through practices</u> shall be required to provided and flow-through practices Be-sized to filter pretreat the volume <u>control storage</u> as it passes through the structure practice.; and
  - (5) . Flow-through practices shall:

#### (a) Be sized to filter the volume control storage as it passes through the structure; and

- (b) Include, but not be limited to: vegetated filter strips, bio swales, constructed **wetlands**, catch basin inserts, and oil and grit separators.
- 4.5. Excess volume control storage-practices may be installed to capture the volume control storage for from future anticipated impervious area of a future development. A concept plan must be provided to appropriate volume control the storage toward the anticipated impervious area development, and is subject to the following:-
  - A. Future **development** will be subject to the volume control requirements in effect as of the date the future <u>complete Watershed Management pP</u>ermit application is <u>submittedaccepted by the District</u>; and.
  - B. If the excess volume control storage practices does not sufficiently meet the then existing requirements for the complete future development, then additional volume control practices volume control storage will be required to make up for the difference of the volume control storage under the future development permit.

#### § 504. Site Detention Requirements

- 1. The requirements of this section shall apply to any of the following when a **Watershed Management Permit** is required under §201 of this **Ordinance**:
  - A. **Residential subdivision development** on **property holdings** parcels totaling greater than or equal to five (5) acres-or more;
  - B. Multi-family residential development on property holdings parcels totaling greater than or equal to three (3) acres or more with new development on the parcel that totals either individually or in the aggregate to more than greater than or equal to one-half of an acre (0.5 acre) after the effective date of this Ordinance;
  - C. Non-residential development on <u>property holdings parcels totaling greater than or</u> <u>equal to</u> three (3) acres or more with new development on the parcel that totals either individually or in the aggregate to more than is greater than or equal to one-half of an acre (0.5 acre) after the effective date of this Ordinance; and
  - D. **Right-of-way development** totaling one (1) acre or more of new **impervious area**, where practicable.

- 2. The area of **development** shall be used to calculate the **development's** gross allowable release rate.
- 3. The <u>gross</u> allowable release rate for a <u>development</u> shall be determined at the time a complete Watershed Management Permit application is accepted by the District and shall be:
  - A. 0.30 cfs/acre of development for the storm event having a one percent probability of being equaled or exceeded in a given year (100 year storm event) until June 5, 2019; and
  - Based on a the watershed specific release rate after and including June 6, 2019 as specified in <u>Appendix B</u> of this Ordinance The watershed specific release rate shall not be less than 0.15 cfs/acre of development; and
  - **<u>C.B.</u>** In compliance with §504.<u>12-6</u> of this **Ordinance**.
- 4. The release rate from the **detention facility** in addition to any **unrestricted flow** shall not exceed the **allowable release rate** for the **development**.
- 4. The **net allowable release rate** shall be calculated by deducting the **unrestricted flow** from the **gross allowable release rate**.
- 5. For sites where depressional storage exists and where the existing runoff rate for the development is less than the allowable release rate provided in §504.3 of this Ordinance, then the allowable release rate and the corresponding detention facility volume shall be based on the existing runoff rate. The existing runoff rate shall be calculated using the methods described in §504.9 of this Ordinance.
- 6.5. When all **runoff** from a **dDevelopment** is not captured in the **detention facility**, the with **unrestricted flow** shall be addressed by:
  - A. Demonstrateing that the unrestricted flow does not cause offsite damage; and
  - B. Mitigat<u>eion of the unrestricted flow</u> by one of the following methods:
    - (1) Diverting an equivalent upstream tributary area where detention is not provided to the detention facility;
    - (2)(1) Calculateing the unrestricted flow rate using the methodsmethodology specified in §504.10 of this Ordinance and reducing the required site runoff release rate such that the total developed release rate from the development site equals the allowable release rate; or

- (2) Planting the unrestricted flow area with native deep-rooted vegetation approved by either the District or an authorized municipality. Unrestricted flow areas, and the area shall be placed in an easement and maintained as a native planting conservation area in perpetuity. The gross allowable release rate for the development shall be based on <u>subtracting</u> the native planting conservation area from the development area tributary to the detention facility; or.
- (3) <u>Diverting an equivalent upstream tributary area, within the property</u> holding, where detention is not provided to the detention facility.;
- 7.6. For sites wWhere depressional storage exists and where the existing runoff rate for the development is less than the gross allowable release rate provided in §504.3 of this Ordinance, then the net allowable release rate and the corresponding detention facility volume-shall be based on the existing runoff rate minus any unrestricted flow. The existing runoff rate shall be calculated using the methods methodology described specified in §504.10 of this Ordinance.
- 8.7. The actual release rate from the detention facility in addition to any unrestricted flow shall not exceed the net allowable release rate for the development.
- 9.8. Detention facility volume The required detention volume shall be calculated using the actual release rate of the detention facility with either an event hydrograph routing method the methodology specified in §504.10 of this Ordinance or the nomograph relating percent impervious to unit area asmethod presented in the TGM. The nomograph method shall not be used in any of the following scenarios:
  - A. The gross allowable release rate is affected by depressional storage on the site as described in §504.4-6 of this Ordinance;
  - B. The gross allowable release rate is affected by unrestricted flow as described in §504.5.B(1) or §504.5.B(2) of this Ordinance;
  - C. When there are **upstream tributary flows** to the **detention facility** described in §504.11\_of this **Ordinance**; or
  - D. When <u>the BFE there are or any other tailwater conditions on affect</u> the <u>control</u> <u>structure for the</u> detention facility-outlet <u>structure</u>.
- <u>10.9.</u> The <u>required</u> detention <u>facility</u> volume calculated in §<u>504.8</u> of this Ordinance can be reduced by:

- A. The volume of the retention-based <u>practices volume control storage</u> provided in §503.4.A of this Ordinance that is located <u>on within</u> the same site property holdings as the detention facility; and
- B. The volume of any **retention-based practice** listed in §503.3.A.(2) of this Ordinance in excess of the **volume control storage** if <u>all</u> of the following conditions are met:
  - (1) The storage volume of the retention based practice is quantifiable;
  - (2)(1) The storage volume of the **retention-based practice** is accessed <del>under</del> <u>during</u> the 100-year **storm event**; <u>and</u>
  - (3)(2) The development complies with the allowable actual release rate specified in §504.7 of this Ordinance.;
  - (4) Maintenance responsibilities for the retention-based practice are delineated in the maintenance plan required in <u>Article 9</u> of this Ordinance; and
  - (5) The volume control practice and detention facility are located on the same site.
- 11.10. The Eevent hydrograph methods shall be HEC-1, HEC-HMS, or TR-20 using NRCS curve number methodology and an outlet control routing option, or a method approved by the District, using SCS curve number methodology and an outlet control routing option. The Eevent hydrograph methods shall incorporate the following assumptions:
  - A. Antecedent Moisture Runoff Condition II; and
  - B.
     Bulletin 70 (1989) northeast-sectional frequency distribution of rainfall for the

     100-year storm event with a 24-hour duration for Watershed Management

     Permit applications accepted by the District prior to January 1, 2020, as specified

     in Bulletin 70 northeast sectional rainfall statistics; or and
  - C. Bulletin 70 (2019) northeast--sectional frequency distribution of rainfall for the 100-year storm event with a 24-hour duration for Watershed Management Permit applications accepted by the District on or after January 1, 2020; and
  - **B.**<u>D.</u> **a**<u>A</u>ppropriate Huff time distributions of rainfall of heavy storm rainfall.</u>
- 12.<u>11.</u> **Developments** that have **uUpstream tributary flow** to the **site**-shall provide <u>be addressed</u> by one of the following **site runoff**-measures:

- A. Provide <u>the required</u> detention <u>facility</u> volume for the development at the <u>allowable\_development's actual</u> release rate while bypassing <u>the</u> upstream tributary flows described in §502.7 of this Ordinance (bypass flow);
- B. Provide <u>the required</u> detention <u>facility</u> volume to accommodate both for the runoff for the development and the upstream tributary flow area on the site at the site's allowable development's actual release rate; or
- C. Provide sufficient detention facility volume to accommodate for the runoff from the development and the upstream tributary flow area at an actual release rate that ensures that no adverse offsite impacts will occur. The co-permittee shall consider runoff from all tributary areas and demonstrate the impacts for the 2-year, 10-year, and 100-year storm events, at a minimum, using a critical duration analysis and the methodology provided specified in §504.10 of this Ordinance. The minimum required detention facility volume required shall be based on the site allowable development's actual release rate as determined in §504.6, and §504.7, and §504.12 of this Ordinance.
- 13.12. Detention facilities in areas outside of the regulatory floodway, but within the regulatory floodplain, affected by the BFE or any other tailwater conditions shall calculate:
  - A. <u>Conform to all applicable requirements specified in Article 6 of this **Ordinance**; and The actual release rate assuming no tailwater effect (free-flow release) due to the nearby effective BFE, by elevation, not delineation, which shall not exceed the net allowable release rate; and</u>
  - B. <u>Store the site runoff from the development such that the required post</u> <u>development release rate is not exceeded.</u> The required detention volume at the <u>actual release rate</u> assuming a zero release rate below the tailwater effect (submerged release) due to the nearby effective BFE, by elevation, not delineation.

**<u>14.13</u>**. The **<u>Dd</u>etention facilityies** shall be designed and constructed to:

- A. <u>Be accessible and maintainable; and</u>
- B. Function with a gravity outlet wherever possible;
- C. Function without human intervention and under tailwater conditions—with minimal maintenance;
- D. Provide an overflow structure and overflow path that can safely pass convey a the design runoff rate using the methodology specified in §502.9 of this Ordinance and no less than of at least 1.0 cfs/acre of tributary area to the detention facility;

- D.E. Maximum detention depths on new parking lots shall be designed forshall not exceed twelve (12) inches, and protection against damages caused by stormwater detention inundation, which shall not exceed twelve (12) inches. The inundation hazard below the 100-year high water elevation shall be clearly posted.;
- E.F. Provide side slope stabilization; and
- F.G. Provide earth stabilization and armoring with riprap, concrete, or other durable material when high erosive forces could lead to soil **erosion** or washout. Examples of where armoring may be required include:
  - (1) **Storm sewer** flared end sections; and
  - (2) Emergency overflows.

G. Be accessible and maintainable; and

15.14. The outlet control structure device for the detention facilityies shall be:

- A. Located within the property boundary when possible;
- B. Durable and permanent;
- C. Visible and accessible for **maintenance**;
- D. Located on the outlet side of a manhole **structure**;
- E. Designed to be self-cleaning; and
- F. Designed to incorporate a backflow prevention device if <u>discharging</u> when connecting to athe combined sewer system or a storm sewer system tributary to District water reclamation facilities.

16.15. Stormwater detention is The required detention volume shall be provided onsite. If all means of providing the required detention volume onsite is technically infeasible and documented, an offsite detention facility may be utilized in accordance with the following hierarchy:

Fully onsite in a detention facility;

A. Offsite in a **detention facility** where the **development** conveys the 100-year **storm event** to the **detention facility**;

- A.B. Partially onsite in a detention facility with supplemental storage offsite-in an offsite detention facility according toper §504.15.C and through §504.15.D of this Ordinance;
- B. <u>Offsite in an offsite detention facility where the development conveys the</u> <u>100 year storm event to the offsite detention facility;</u>
- C. <u>Offsite in In an offsite detention facility in a location that is upstream or</u> hydrologically equivalent to the **development** in the same **subwatershed planning area**; or
- D. <u>Offsite in In an offsite detention facility within the same subwatershed planning</u> area:
- 17. Detention facilities in areas outside of the regulatory floodway, but within the regulatory floodplain, shall:
  - A. Conform to all applicable requirements specified in <u>Article 6</u> of this Ordinance; and
  - B. Store the site runoff from the development such that the required post development release rate is not exceeded, assuming a zero release rate below the nearby effective BFE, by elevation, not delineation.
- <u>18.16.</u> If it is not practicable to provide **detention facility** onsite, Detention volume provided by an **offsite detention facility** may be <u>utilized to meet the detention requirements for the</u> <u>development constructed</u> if <u>all</u> of the following conditions are met:
  - A. The co-permitteeapplicant demonstrates that site limitations prevent the development from providing the full volume of the detention facility onsite;
  - A.B. The development complies with the site runoff requirements in §502 and the volume control storage requirements requirements in §503 of this Ordinance are satisfied;
  - B.<u>A.</u> The **co-permittee** demonstrates that site limitations prevent the **development** from providing the full volume of the **detention facility** onsite;
  - C. The **parcel** area is less than ten (10) acres;
  - D. Stormwater detention is provided in accordance with the following hierarchy:
    - (1) Partially onsite in a detention facility with supplemental storage offsite in an offsite detention facility according to §504.15.C(2) through § 504.14.D(4) of this Ordinance;

- (2) Offsite in an offsite detention facility where the development conveys the 100 year storm event to the offsite detention facility;
- (3) Offsite in an offsite detention facility in a location that is upstream or hydrologically equivalent to the development in the same subwatershed;
- (4) Offsite in an offsite detention facility within the same subwatershed;
- E.C. The offsite detention facility shall meet all of the following conditions:
  - (1) Meet all of the requirements of this <u>Article 5</u> of this **Ordinance**;
  - (2)(1) ObtainBe approved under a Watershed Management Permit separate from the developmentmeeting all of the requirements of Article 5 of this Ordinance;
  - (3)(2) Provide <u>one hundred percent (100%)</u> of the deficient onsite volume for the associated **development**;
  - (4)(3) Capture stormwater runoff from a parcel property holding that is not tributary to an existing stormwater detention facility;
  - (4) Be functional before the <u>applicant</u>co-permittee requests final inspection of the associated <u>traded</u>development;
  - (5) Provide a trade agreement for perpetual **maintenance** of the **offsite detention facility** between all parties that have an **interest** in the **offsite detention facility** and obligates the parties' successors and assigns to perpetually maintain the **offsite detention facility**.
  - (6) Record the recording submittal specified in §307 of this **Ordinance** with the Cook County Recorder of Deeds to ensure perpetual existence, function, trade agreement, and **maintenance**.
- F. A **co-permittee** may collaborate with either the Cook County Land Bank Authority or the South Suburban Land Bank and Development Authority referenced in §300.8 of this **Ordinance** to provide **offsite stormwater detention facilities**.
- 19. Detention facilities shall be functional before occupancy permits are issued for residential and non-residential subdivisions or sanitary sewers are placed in service.
- 20. **Detention facilityies** shall be functional for **developments** before **building** construction or impervious paving begins.

- 21.17. The **detention facility** shall be constructed prior to or concurrently with other construction on the **project** and shall be completed and functional prior to occupancy or **sanitary sewers** being placed in service, and prior to the Request for Final Inspection (RFI).
- 22.18. A development is not required to comply with the site detention requirements of per §504.1 of this Ordinance if the development satisfies all of the following conditions are met:
  - A. The development discharges stormwater to a storm sewerstormwater facility that is tributary to Lake Michigan;
  - B. The downstream receiving storm sewerstormwater facility has adequate capacity as determined by the governing municipality;
  - C. The **development** complies with the site-volume control requirements of §503 of this **Ordinance**; and
  - D. The **development** intercepts and treats all <u>onsite</u> **stormwater runoff** <del>onsite</del> to improve water quality prior to discharge <u>from the **development**</u>.

#### § 505. Allowances for Redevelopment and Development <u>and Redevelopment Subject</u> to Legacy Sewerage System Permits<u>Tributary to Existing Detention Facilities</u>

- 1. <u>Incidental disturbance to an **existing detention facility** to provide the new required additional detention volume may be considered **non-gualified development**.</u>
- 2. For redevelopment of a site tributary to an existing detention facility that will only require a marginal increase in the new total storage required in the same existing detention facilityRedevelopment may utilize an existing detention facility to provide the required detention volume if all of the following conditions are met:
  - A. The existing **control structure** is verified (or is further modified as part of the current work) to meet the release rate requirements in effect at the time the **control structure** was constructed under either this **Ordinance** or the **Sewer Permit Ordinance**, based on a recent survey, signed and sealed by a **Professional Engineer**;
  - A.B. Actual-storage detention volume is verified (or is further modified as part of the current work) to meet or exceed the required detention volume in effect at the time the existing detention facility was constructed under either this Ordinance or the Sewer Permit Ordinance, based on a recent survey, signed and sealed by either a Professional Engineer or Professional Land Surveyor;-and

- B. The marginal increase in incremental required storage volume is less than one-tenth (0.10) of an acre-foot or within two percent (2%) of the existing total storage.
- C. <u>The redevelopment provides aAdequate capacity is provided to convey</u> <u>stormwater runoff from the redevelopment</u> to the <u>existing detention facility</u> for <u>all storms up to and including the 100-year storm event</u>;
- D. <u>The redevelopmentVolume control practices are provideds to treatment of the</u> volume control storage as required in §503 of this Ordinance.; and
- 3. Incidental disturbance to an existing detention facility to provide the new required additional detention volume may be considered non-qualified development.
- 3. Watershed Management Permit applications accepted by the District prior to January 1, 2020 with redevelopment tributary to an existing detention facility may be granted the following allowances:
  - A. If the **redevelopment** is tributary to an **existing detention facility** approved under a **Watershed Management Permit** or constructed on or after the effective date of this **Ordinance**, it shall comply with the requirements of §504 of this **Ordinance**;
  - A.B. If the redevelopment's composite runoff coefficient does not exceed the design composite runoff coefficient of the existing detention facility as designed and intended under the original permitSewerage System Permit, additional stormwater detention volume is not required;
  - B.C. If the redevelopment's composite runoff coefficient exceeds the design composite runoff coefficient of the existing detention facility as designed and intended under the original permitSewerage System Permit, additional stormwater detention volume shall be provided for the redevelopment. In such situations, the modified rational method using Bulletin 70 (1989) rainfall data may be used to calculate the additional required storage volume. The gross allowable release rate for the redevelopment will be based as follows:
    - For redevelopment of areas within a permitted parcel-property holding intended to be tributary to an existing detention facility, the existing approved <u>actual</u> release rate and restrictor may be retained;

- (2) For redevelopment of areas within a permitted parcel-property holding that was never intended to be tributary to an existing detention facility, but will become tributary to such detention facility upon redevelopment, the original gross allowable release rate for the basin will be recalculated based on a pro-rated area amount. The total new required storage detention\_volume will be updated based on the new required\_actual release rate and the restrictor may need to be replaced. For redevelopment of a parcel-property holding never planned to be tributary or that does not contain an existing detention facility permitted under a sewerage system permit, the redevelopment shall be subject to the standard stormwater management requirements described in §500 through §504 of this Ordinance.
- C.D. Allowances noted below may be granted for <u>If</u> the redevelopment of a parcel that contains a<u>is tributary to an</u> <u>existing</u> detention facility within the parcel that was constructed prior to the effective date of this Ordinance and never permitted under a <u>sSewerage sSystem pPermit</u>, the following allowances may be granted:
  - (1) If the **redevelopment** meets <u>all</u> of the following conditions:
    - (a) Actual detention volume is verified (or is further modified as part of the current work) to meet or exceed the <u>required detention</u> volume calculated according to the standards set under the <u>Legacy</u> Sewer Permit Ordinance, and signed and sealed by either a Professional Engineer or Professional Land Surveyor;
    - (b) Actual release rate from the existing control structure is verified (or is further modified as part of the current work) to be less than the requirements set under the Sewer Permit Ordinance, and the calculations are signed and sealed by a Professional Engineer;
    - (c) The **redevelopment** provides treatment of the **volume control storage** as required in §503 of this **Ordinance**; and
    - (d) The **redevelopment** provides adequate capacity to convey **stormwater runoff** to the **detention facility** for all storms up to and including the 100-year **storm event**.
  - (2) Then, the following **redevelopment** allowances may be granted:
    - (a) If the redevelopment's proposed impervious area does not exceed the existing or anticipated impervious area, additional stormwater detention volume is not required;

- (b) If the redevelopment's proposed impervious area exceeds the existing or anticipated impervious area, additional stormwater detention volume shall be provided for the redevelopment. In such situations, the modified rational method using Bulletin 70 (1989) rainfall data may be used to calculate the additional required storage volume. The release rate for the redevelopment will be based on a pro-rata share of redevelopment's portion of the actual release rate of the control structure.
- 4.Watershed Management Permit applications accepted by the District on or after January 1,<br/>2020 with redevelopment tributary to an existing detention facility shall comply with the<br/>following requirements:
  - A. Redevelopment tributary to an existing detention facility shall provide detention volume based on the lesser of the watershed specific release rate specified in Appendix B of this Ordinance or the actual release rate of the existing detention facility. The required detention volume for the redevelopment shall be calculated as follows:
    - (1) The modified rational method using **Bulletin 70 (2019)** rainfall data, or a method approved by the **District**, shall be used when:
      - (a) The redevelopment is tributary to an existing detention facility approved under a Sewerage System Permit; or
      - (b) The redevelopment is tributary to an existing detention facility that was constructed prior to the effective date of this Ordinance and was never approved under a Sewerage System Permit.
    - (2) The methodology specified in §504.8 of this **Ordinance** shall be used when:
      - (a) The redevelopment is tributary to an existing detention facility approved under a Watershed Management Permit; or
      - (b)The redevelopment is tributary to an existing detention facility<br/>that was constructed on or after the effective date of this<br/>Ordinance and was never approved under a Watershed<br/>Management Permit.
- 4. Allowances noted below may be granted for the **redevelopment** of a **parcel** that was planned to be tributary or contains within the **parcel** an **existing detention facility** permitted under a **sewerage system permit**:

A. If the **redevelopment** meets <u>all</u> of the following conditions:

- (1) The design of the **existing detention facility** is documented and approved under an existing **sewerage system permit** (commonly referred to as Schedule D);
- (2) Actual storage volume is verified (or is further modified as part of the current work) to meet or exceed the required detention volume under the permit based on a recent survey, signed and sealed by either a Professional Engineer or Professional Land Surveyor;
- (3) The redevelopment provides treatment of the volume control storage as required in §503 of this Ordinance; and
- (4) The redevelopment provides adequate capacity to convey stormwater runoff to the existing detention facility for all storms up to and including the 100 year storm event;
- B. Then, the following **redevelopment** allowances may be granted:
  - B.The redevelopment shall modify the control structure of the existing detentionfacility to meet the new composite net allowable release rate specified in§505.4.C of this Ordinance when any redevelopment:
    - (1) Is greater than or equal to twenty-five percent (25%) of the **detention service area**;
    - (2) Results in the aggregate **development** of the **detention service area** to <u>exceed the following milestones:</u>
      - (a) Forty percent (40%);
      - (b) Results in the aggregate **development** of the **detention service area** to exceed eighty percent (80%); or
      - (c) Results in the aggregate **development** of the **detention service area** to equal one-hundred percent (100%).
  - C. When the existing **control structure** is modified, as required in §505.4.B of this Ordinance, the new composite **net allowable release rate** shall be recalculated based on the **redevelopment's watershed** specific release rate specified in Appendix B of this **Ordinance** and the pro-rated share of the existing release rate for the remaining non-redeveloped area.

[This page is intentionally blank.]

### **ARTICLE 6. REQUIREMENTS FOR FLOOD PROTECTION AREAS**

#### § 600. Flood Protection Areas

- 1. Flood Protection Areas include floodplains, wetlands, wetland buffers, and riparian environments. Requirements for determining floodplains are specified in §601 of this Ordinance. Requirements for delineating wetlands are specified in §603 of this Ordinance. Requirements for determining riparian environments are specified in §606 of this Ordinance.
- 2.1. Any dDevelopment within a the flood\_protection arealain shall comply with the requirements of \$601 and \$602 and the requirements of <u>Article 4</u>, <u>Article 5</u>, <u>Article 6 of this Ordinance</u>, and shall also meet any applicable requirements of <u>Article 9</u> of this Ordinance.
- 3.2. <u>AnyAll</u> development projects within a wetlandsflood protection area shall comply with the requirements of §603, §604, and §605 and the requirements of Article 4, Article 5, and Article 9 of this Ordinance.
- Any development within riparian environments shall comply with the requirements of §606 and §607 and the requirements of <u>Article 4</u>, <u>Article 5</u>, and <u>Article 9</u> of this Ordinance.
- 5.3. All co-permitteesapplicants shall submit the documents specified in <u>Article 3</u> of this Ordinance-to verify compliance with the requirements in <u>Article 6</u> of this **Ordinance**.
- 6.4. Compliance with <u>Article 6</u> of this **Ordinance** does not excuseshall not preclude the copermitteeapplicant from meeting all applicable federal, state, and local requirements including, but not limited to, the local **NFIP** regulations.
- 7.5. Any human-induced change in improved or unimproved real estate within the regulatory floodplain not considered to be development under this Ordinance, including substantial improvements, shall meet the requirements of the local jurisdiction's NFIP or other stormwater ordinance. Compliance with §601 and §602 of this Ordinance does not excuse the co-permitteeapplicant from meeting all local requirements for participation in the NFIP.

#### § 601. Requirements for Floodplain, Regulatory Floodway, and Flood Protection Elevation Determination

For purposes of this §601 and §602, the floodplain shall be the area determined in of the regulatory floodplain (§601.3 and §601.4) and any inundation areas resulting from the 100-year flood elevation determined in §601.5 of this Ordinance. The 100-year flood elevation in this §602 of this Ordinance is the highest of the BFE or the project specific 100-year flood elevation.

#### 2. **Development** within **floodplains** shall not:

- A. Result in any new or additional expense to any **person** other than the **copermitteeapplicant** for **flood** protection or for lost environmental stream uses and functions; and
- B. <u>Violate §501.1 of this Ordinance.</u>Increase flood elevations or decrease flood conveyance capacity upstream or downstream of the area not under the ownership or control of the co-permittee;
- C. Pose any increase in **flood** velocity or impairment of the hydrologic and hydraulic functions of streams and **floodplains** unless a **water resource benefit** is realized;
- D. Unreasonably or unnecessarily degrade surface or ground water quality; or
- E. Violate any provision of this **Ordinance** either during or after construction.
- 3. Any co permittee proposing development shall identifyDetermination shall be made of the elevation\_BFE, andthe boundary of the regulatory-floodplain, and the limits of the regulatory floodway-within the development site.The regulatory floodplain shall be determined by the base flood elevation (BFE) as\_determined byshown on the effective Cook County Flood Insurance Study (FIS) for Cook County and the regulatory floodplain shown on the associated FIRMs, including any Letter of Map Change (LOMC) or LOMA that has been issued by\_the Federal Emergency Management Agency (FEMA).
- 3. The co-permittee is responsible for utilization of the current applicable FIRM and any associated LOMC. A list of FIRMs for Cook County is provided in the TGM. FIRMs are available at FEMA's Map Service Center; a web link to FEMA's Map Service Center is provided in the TGM.
- 4. Determination of the **BFE** in<u>a</u> **Special Flood Hazard Areasfloodplain** shown on the **FIRM** associated with the effective **FIS** shall be determined for:
  - A. AE Zones by using the 100-year profile-at the **development site**;

- B. AH Zones by using the elevation noted on the applicable **FIRM**;
- C. AO Zones by using the **highest adjacent grade** plus the depth number shown on the applicable **FIRM**, or two feet above the **highest adjacent grade** if no depth number is provided; and
- D. For areas shown as A Zones on the effective FISFIRM, a BFE shall be determined by a project-specific floodplain study acceptable to approved by either the District or an authorized municipality. This study shall be approved by OWR in cases where both:
  - (1) The drainage area is one (1) square mile or greater; and
  - (2) The **development** is associated with a permit that will be issued by **OWR**.
- 5. When a known flood hazard is not identified as a Special Flood Hazard Area on the FIRM, the District or an authorized municipality may require the co-permitteeapplicant to perform a project-specific floodplain-study to determine the project-specific 100-year flood elevation. If the study determines the presence of floodplain or floodway areas, it This study shall be approved by OWR in cases where both:
  - A. The drainage area is one square mile or greater; and
  - B. The **development** is associated with a permit that will be issued by **OWR**.
- 6. **Project**-specific **floodplain** studies shall be performed by a **Professional Engineer** using the appropriate models when applicable:
  - A. TR-20, HEC-1, or HEC-HMS hydrologic model;
  - B. HEC-2 or HEC-RAS hydraulic model; or
  - C. A model or technique approved by the **District** and **OWR**.
- 7. The **co-applicant** shall observe the **regulatory floodway** as designated by **OWR**, which is delineated on the effective **FIRM**. If a **floodway** is not designated on the **FIRM** then the following shall apply:
  - A. When the drainage area is greater than one square mile, then the regulatory floodway shall be deemed to be the limits of the regulatory floodplain and subject to all floodway requirements of this Ordinance with the exception of the appropriate use criteria in §602.27 of this Ordinance; or
  - B. When the drainage area is less than one (1) square mile, then a **floodway** designation is not required.

- 8. The regulatory floodway may be re-designated by the <u>co-permitteeapplicant</u>. For floodways where the drainage area is greater than one square mile, approval of the re-designation shall be required by FEMA, through a Conditional Letter of Map Revision (CLOMR) and/or Letter of Map Revision (LOMR). OWR concurrence is also required by FEMA where a regulatory floodway is re-designated.
- The co-permitteeapplicant shall determine the flood protection elevation (FPE). The FPE, which shall be two feet above the highest 100-year flood elevation as determined by:
  - A. The **BFE** associated with the effective **Cook County FIS**, including any **LOMC** that has been issued by **FEMA**; or
  - B. **Project**-specific **100-year flood elevation** developed in §601.5 of this **Ordinance**.

#### § 602. Requirements for Development within the Floodplain and Residential Buildings within 100-feet of the Floodplain

- 1. For purposes of this §602, the **floodplain** shall be the area of the **regulatory floodplain** (§601.3 and §601.4) and any inundation areas resulting from the **100-year flood elevation** determined in §601.5 of this **Ordinance**. The **100-year flood elevation** in this §602 of this **Ordinance** is the highest of the **BFE** or the project-specific **100-year flood elevation**.
- 2.1. For a new buildings, additions- or a foundation expansion of anto existing buildings that increases the building footprint by the lesser of either twenty percent (20%) or 2,500 square feet, in aggregate, and substantial improvements to single family homes, the proposed lowest floor shall be elevated to at least the FPE in accordance with the requirements specified in §602.8, §602.9, and-§602.10, and the local municipality's NFIP ordinance. A non-residential new building or a foundation expansion to an existing building that increases the building footprint by the lesser of either twenty percent (20%) or 2,500 square feet may be unless floodproofed protected in accordance with -§602.2 of this Ordinance the municipality's NFIP ordinance.
- 3.2. New building, additions or foundation expansions to existing buildings, that increases the building footprint by the lesser of either twenty percent (20%) or 2,500 square feet, in aggregate, or substantial improvements to single-family homes with the lowest floor below the BFE, shall comply with the following:
  - A. The **lowest** <u>entry elevation</u> <del>opening in the foundation wall</del>, shall be at or above the **FPE**;
  - B. Provide **compensatory storage** per §602.5 and §602.6 of this **Ordinance**;

- C. Demonstrate that a **building**, **building** site, and foundation below the **BFE** are reasonably safe from **flooding** per design standards requirements in Technical Bulletin 10-01 issued by **FEMA**; and
- D. Obtain a Letter of Map Revision Based on Fill (LOMR-F) if the building site is in the regulatory floodplain.
- 4. Substantial improvements to buildings in the floodplain may be floodproofed. Floodproofing shall meet the requirements listed in §602.10 or §602.12 of this Ordinance and shall be operational without human intervention.
- 5.3. New accessory structures in the floodplain shall be regulated by the relevant municipality under its NFIP ordinance.
- 6.4. New parking lots built below the **100-year flood elevation** shall clearly post the potential **flood** hazard.
- **7.5. Compensatory storage** shall be required for any fill, **structure**, or other material above grade in the **regulatory floodplain** that temporarily or permanently displaces **floodplain** storage volume. In addition, **compensatory storage** shall:
  - A. Equal at least 1.1 times the volume of **flood** storage lost below the **BFE**;
  - B. Be operational prior to placement of fill, **structures**, or other materials temporarily or permanently placed in the **regulatory-floodplain**;
  - C. Be provided in the immediate vicinity of the **flood** storage lost, where practicable;
  - D. Be provided in addition to the site-required detention volume; and
  - E. Drain freely and openly to the **waterway**.

**<u>8.6.</u> Compensatory storage** shall be provided incrementally as follows:

- A. All regulatory floodplain storage lost between the normal water level and below the existing regulatory 10-year flood elevation shall be replaced below the proposed regulatory 10-year flood elevation and above the normal water level;
- B. All regulatory floodplain storage lost above-between the existing regulatory 10year flood elevation and the regulatory 100-year flood elevation shall be replaced above-below the proposed regulatory 100-year flood elevation and above the regulatory 10-year flood elevation; and
- C. The additional **compensatory storage** required beyond a one to one (1:1) ratio may be placed above or below the proposed regulatory 10-year **flood** elevation.

- 9.7. Compensatory storage is not required for the floodproofing of existing buildings for the floodplain volume displaced by the building.
- 10.8. New structures that are elevated, existing structures that are floodproofed, or substantial-foundation expansionsimprovements shall:
  - A. Be anchored to prevent flotation, collapse, or lateral movement;
  - B. Use **flood** resistant materials below the **FPE**;
  - C. Use construction methods and practices that do not increase the potential for increases in **flood** damage;
  - D. Elevate electrical, heating, ventilation, plumbing, air conditioning equipment, and other service facilities to the **FPE** or higher;
  - E. Provide adequate access and drainage; and
  - F. Provide a backup power source that will activate without human intervention if electricity is required.
- <u>11.9.</u> Any fill required to elevate a **building** must:
  - A. Extend ten feet beyond the foundation before the grade slopes below the 100-year flood elevation for buildings, unless it is demonstrated that the building and building site are is reasonably safe from flooding per design standard requirements in Technical Bulletin 10-01 issued by FEMA;
  - B. Be placed in layers no greater than six inches deep before compaction; and
  - C. Provide **compensatory storage** per §602.5 and §602.6 of this **Ordinance**.

<u>12.10.</u> When a **structure** is elevated by means other than filling:

A. The **lowest floor** of any **building** and all electrical, heating, ventilating, plumbing, and air conditioning equipment of any **structure** shall be located at or above the **FPE**<sub>-2</sub>

- B. Elevation can be accomplished using stilts, piles, walls, or other foundations. Walls, stilts, piles, and other foundations below the lowest floor that are subject to flooding shall be designed so that hydrostatic forces on exterior walls are automatically equalized. An adequate drainage system must be installed to remove floodwaters from the area interior to the structure foundation by non-mechanical means within a reasonable period of time after the floodwaters recede; and; and by allowing for the entry and exit of floodwaters and shall be anchored and aligned in relation to flood flows and adjoining structures so as to minimize exposure to known hydrodynamic forces such as currents, waves, ice, and floating debris. Designs for meeting this requirement shall be prepared, signed, and sealed by a structural engineer or licensed architect in the State of Illinois and meet or exceed the following minimum criteria:
  - (1) A minimum of two (2) openings having a total net area of not less than one (1) square inch for every square foot of enclosed area subject to flooding;
  - (2) The bottom of all openings shall be no higher than one (1) foot above grade;
  - (3) Openings may be equipped with screens, louvers, valves, or other coverings, provided that such coverings do not impede the automatic entry and exit of floodwaters;
  - (4) The grade interior to the foundation of the **structure** shall not be more than two feet below the lowest adjacent exterior grade;
  - (5) An adequate drainage system must be installed to remove floodwaters from the area interior to the structure foundation within a reasonable period of time after the floodwaters recede; and
  - (6) All materials and **structures** below the **FPE** shall be resistant to **flood** damage.
- C. **Compensatory storage** for elevation of **structures** allowed in §602.10 of this **Ordinance** shall not be required.
- 13.11. All CLOMR, LOMR, and LOMR-F applications require the approval of the governing municipality and shall be submitted to either the District or an authorized municipality concurrently with the application to FEMA.

- 14.12. No filling, grading, dredging, excavating, or other proposed development within the regulatory floodplain that results in an increase to the FIS effective BFE or a modification to the regulatory floodway boundary shall take place until a CLOMR is issued by FEMA and a floodway construction permit is issued by OWR.
- 15.13. If a LOMR is required by FEMA, <u>the RFI will not be issued</u> no building construction shall take place until the approved LOMR is issued by FEMA.
- 16.14. Stormwater facilities within the regulatory floodplain, such as culverts, bridges, and impoundments that have an associated backwater shall not be removed, replaced, or modified unless all of the following apply:
  - A. All **structures** and their associated **lowest entry elevations** within the backwater of the existing **stormwater facility** are identified;
  - B. Hydraulically equivalent compensatory storage is provided to mitigate any potential increases in flow or flood elevations upstream or downstream of the stormwater facility; and
  - C. A water resource benefit is provided.
- <u>17.15.</u> All proposed sanitary **structures** shall have above ground openings located above the **FPE** or be constructed with bolted watertight **structure** lids.
- 18. Lift station facilities (including mechanical and electrical equipment)
  - A. Existing lift station facilities to be repaired or rehabilitated shall have all above ground equipment elevated above the FPE. Where possible, ground openings and vents shall be adjusted above the FPE or be constructed with lock type, watertight structure lids to protect against the base flood.
  - B. New lift station facilities shall be located above the FPE and outside the limits of the regulatory floodplain. New lift stations facilities shall also be carefully located to ensure maintenance access at all times during the base flood.
- <u>19.16.</u> New and replacement water supply systems and wells shall either have all above ground openings above the **FPE** or be watertight.
- 20.17. New waste disposal systems on the site-property holding shall not be constructed within the floodplain.
- 21.18. Construction of **District** required **volume control practices** and **detention facilities** within the **regulatory floodway** is strictly prohibited.

- 22.19. Detention facilities located outside of the regulatory floodway but within the floodplain shall:
  - A. Store the required site-runoff under all stream flow and backwater conditions up to the 100-year flood elevation, assuming a zero release rate below the 100-year flood elevation; and
  - B. Not allow design release rates to be exceeded under any stream elevation less than the **100-year flood elevation**.
- 23.20. New or modified storm sewer outfalls shall meet the requirements of §702.3.F of this Ordinance and shall comply with Illinois Department of Transportation's (IDOT) minimum standards. Relevant IEPA and NPDES permits shall be required for all new outfalls to waterways and Lake Michigan. Copies of all such permit applications for outfalls located within the City of Chicago should be provided concurrently to the District.
- 24.21. Temporary or permanent storage of items susceptible to **flood** damage is prohibited unless elevated or **floodproofed** to the **FPE**.
- 25.22. Development shall preserve effective regulatory floodway conveyance such that there will be no increases in flood elevations, flow rates, or regulatory floodway velocity, unless these increases are contained in a public flood easement, a water resource benefit is provided, and a CLOMR is issued by FEMA prior to any work in the regulatory floodway.
- 26.23. For any proposed **development** within the **regulatory** floodway the **co-permittee** shall provide either the **District** or an **authorized municipality** with an evaluation of the hydrologic and hydraulic impacts of the **development**:
  - A. Using the **regulatory floodplain** model, if available, or a study as directed by the **District** using the methodology provided in §601.6 of this **Ordinance**;
  - B. For the 2-year, 10-year, and 100-year **storm events** for the 24-hour event, at a minimum; and
  - C. For existing and any future planned **watershed** conditions as directed by either the **District** or an **authorized municipality**.
- 27.24. Within the regulatory floodway, any proposed development shall meet the requirements of Parts 3700 or 3708 of Title 17 of the Illinois Administrative Code and §602 of this Ordinance. and only the following appropriate Appropriate uses or specific construction approved by IDNR-OWR shall be considered for permits;

- A. **Flood** control **structures**, dikes, **dams**, and other public works or private improvements relating to the control of drainage, **flooding**, or **erosion** or water quality or habitat for fish and wildlife that provides a **water resource benefit**;
- B. Structures or facilities relating to the use of, or requiring access to, the water or shoreline, such as pumping and treatment facilities, and facilities and improvements related to recreational boating, commercial shipping, and other functionally dependent uses;
- C. Storm and sanitary sewer outfalls;
- D. Underground and overhead utilities;
- E. Recreational facilities such as playing fields and trail systems including any related fencing built parallel to the direction of **flood** flows;
- F. Detached garages, storage sheds, or other non-habitable accessory structures to existing buildings that will not block flood flows. This does not include the construction or placement of any other new structures, fill, building additions, buildings on stilts, fencing (including landscaping or plantings designed to act as a fence), and the storage of materials;
- G. Bridges, culverts, roadways, sidewalks, railways, runways and taxiways, and any modification thereto;
- H. Parking lots built at or below existing grade where either:
  - (1) The depth of **flooding** at the **BFE** will not exceed one (1) foot; or
  - (2) The parking lot is for short term outdoor recreational use facilities where the **co-permittee** agrees to restrict access during overbank **flooding** events and agrees to accept liability for all damage caused by vehicular access during all overbank **flooding** events. Signs shall be posted to clearly identify the **flooding** hazard.
- I. Aircraft parking aprons built at or below ground elevation where the depth of **flooding** at the **BFE** will not exceed one (1) foot;
- J. Regulatory floodway re-grading without fill to create a positive slope toward the watercourse;
- K. Floodproofing activities to protect existing structures including, but not limited to, constructing water tight window wells and elevating;

- L. The replacement, reconstruction, or repair of a damaged **building**, provided that the outside dimensions of the **building** are not increased, and provided that, if the **building** is damaged to fifty (50) percent or more of the **building**'s market value before it was damaged, the **building** will be protected from **flooding** to or above the **FPE**; and
- M. Modifications to an existing **building** that would not increase the enclosed floor area of the **building** below the **BFE**, and would not block **flood** flows to including, but not limited to, fireplaces, bay windows, decks, patios, and second story additions.
- N. Specific construction approved by IDNR-OWR.
- 28.25. Transition sections are required for the calculation of effective **regulatory floodway conveyance** due to the modification or replacement of existing bridge and culvert **structures** or to compensate for lost conveyance for other appropriate uses <u>approved by IDNR-OWR</u>. The following expansion and contraction ratios shall be assumed to determine transition sections:
  - A. Water will expand at a rate no faster than one foot horizontal for every four feet of flooded stream length;
  - B. Water will contract at a rate no faster than one foot horizontal for every one foot of flooded stream length; and
  - C. Water will not expand or contract faster than a rate of one foot vertical for every ten feet of flooded stream length.

# § 603. Requirements for Wetland Boundary, Quality, and Buffer Width Determination

- 1. **Wetlands** provide any or all of the following functions:
  - A. Facilitate hydrologic functions, including infiltration, evaporation, and evapotranspiration;
  - B. Reduce **flood** flow rates, velocities, and volumes;
  - C. Provide **flood** control by storing **stormwater**;
  - D. Prevent **erosion** and promote bank stability of streams, lakes, and ponds;
  - E. Control **sediment** from **upland** areas reducing the impact of urbanization on stream habitat and water quality by filtering and assimilating nutrients discharged from surrounding **uplands**;

- F. Serve as important areas for de-nitrification, which reduces growth of algal blooms and subsequent depressed levels of dissolved oxygen in-stream; and
- G. Provide an effective mechanism for treatment of contaminated surface **runoff**.
- Any co-permitteeapplicant proposing development shall investigate the site-property holding for the presence of wetlands. The co-permitteeapplicant shall use the following sources and methods to determine if wetland areas may exist-on the site:
  - A. Onsite **wetland** investigation;
  - B. National Wetland Inventory (NWI) Maps from the United States Fish and Wildlife Service (USFWS);
  - C. National Resource Conservation Service (NRCS) wetland inventory maps; and
  - D. Wetlands identified in current and historical aerial photographs, United States Geological Survey (USGS) hydrological atlas, soil survey of **Cook County**, and USGS topographic maps.
- 3. The **co-permitteeapplicant** shall identify the boundaries, extent, function, and quality of all **wetland** areas on the **siteproperty holding**. The presence and extent of **wetland** areas on the **site**-shall be determined as the result of an onsite **wetland** delineation according to the following:
  - A. All onsite **wetland** delineations are required to use procedures in accordance with the current **Corps Wetland Delineation Manual**; or
  - B. Farmed wetlands located on the site in agricultural areas which are in production and which are not determined to be wetlands through the federal wetland methodology shall be delineated through the current National Food Security Act Manual methodology;
  - C. Agricultural areas that have been abandoned for five (5) consecutive years shall be delineated in accordance with the **Corps Wetland Delineation Manual**.
- 4. The **co-permitteeapplicant** shall request a **Corps jurisdictional determination** of any identified **wetland** areas <u>within the **project** area or within 100-feet of the **project**on the proposed site.</u>

- 5. The approximate location, extent, and quality of offsite wetlands within 100 feet of the site-project shall be identified. Offsite wetlands shall be delineated using the Corps Wetland Delineation Manual, or if delineation is unavailable or cannot be performed, the approximate limits of wetlands shall be identified using one or more of the following resources:
  - A. **NWI** Maps from the United States Fish and Wildlife Service (USFWS);
  - B. **NRCS wetland** inventory maps; and
  - C. **Wetlands** identified in current and historical aerial photographs, USGS hydrological atlas, soil survey of **Cook County**, and USGS topographic maps.
- 6. Any offsite **wetland** that cannot be accessed in the field by a **wetland specialist** shall be considered a **high quality isolated wetland** and shall be subject to the **wetland buffers** of §603.10.C of this **Ordinance**.
- 7. The following **isolated wetland** areas are exempt from the **wetland** requirements of this **Ordinance**:
  - A. **Wetlands** in roadside ditches created by excavation in **upland** areas;
  - B. Wetlands created by excavation or by other unfinished development activities in upland areas;
  - C. **Wetlands** created by artificial hydrology including, but not limited to, irrigation or **detention facility** outlets which would revert to **upland** areas if irrigation was to cease;
  - D. **Wetlands** created by the construction of **stormwater facilities** in **upland** areas, provided that the facility was not created for the purpose of **wetland mitigation**; and
  - E. **Wetlands** created by the construction of ponds in **upland** areas.
- 8. Either the **District** or an **authorized municipality** shall verify all onsite **isolated wetland** determinations and delineations.
- 9. The co-permitteeapplicant shall provide an assessment of any identified isolated wetland and classify it as either a high quality isolated wetland or a standard isolated wetland using the criteria described below. Either the District or an authorized municipality will make the final determination of wetland status. A high quality isolated wetland satisfies any one of the criteria listed below. An isolated wetland that does not meet any of the following criteria can be classified as a standard isolated wetland. The criteria to receive a high quality isolated wetland status are as follows:

- A. It has a **Swink and Wilhelm Floristic Quality Index (FQI)** value greater than or equal to 20 during a single season assessment or a native mean C-value of 3.5 or higher as calculated by the Swink and Wilhelm methodology; or
- B. It is known to possess a federal- or state-listed threatened or endangered species based upon consultation with the Illinois Department of Natural Resources (IDNR) and the United States Fish and Wildlife Service (USFWS).
- 10. Wetland buffers for isolated wetlands shall be determined according to the classification of the wetland as determined in §603.9 of this Ordinance. Minimum isolated wetland buffer widths shall be as follows and as summarized in Table 3 of this <u>Article 6</u> of this Ordinance:
  - A. Thirty feet from the boundary of **standard isolated wetlands** greater than or equal to one-tenth of an acre (0.10 acre) and less than one-half of an acre (0.5 acre) in area;
  - B. Fifty feet from the boundary of **standard isolated wetlands** greater than or equal to one-half of an acre (0.5 acre) in area; or

Table 3. Wetland Buffer Determination for Isolated Wetlands				
Wetland Quality	Acreage	§603.10.A	§603.10.B	§603.10.C
Standard Isolated Wetland	≥ 0.10 acre and < 0.50 acre	30 ft		
	≥ 0.50 acre		50 ft	
High Quality Isolated Wetland	No minimum			100 ft

C. One-hundred feet from the boundary of **high quality isolated wetlands**.

11. The **Wetland Buffer** width for **isolated wetlands** may be varied to a minimum of the greater of one-half the required buffer width or thirty (30) feet, upon approval of either the **District** or an **authorized municipality**.

## § 604. Requirements for Development Affecting the Function of Wetlands and Wetland Buffers

 Requirements for **development** affecting the function of **wetlands** are summarized in Table 4 of this <u>Article 6</u> of this **Ordinance**.

- 2. **Development** that impacts onsite **Corps jurisdictional wetlands** shall be prohibited unless a permit for all regulated activities is obtained from the appropriate federal and state authorities.
- 3. **Development** that impacts onsite **high quality isolated wetlands** shall be prohibited unless documentation is submitted that demonstrates:
  - A. That the presence of **high quality isolated wetlands** precludes all economic use of the site and that no practicable alternative to **wetland** modification exists; or
  - B. That avoidance of **high quality isolated wetlands** would create a hazardous road condition and that no practicable alternative to **isolated wetland** modification exists.

Based upon a review of the submitted documentation and any other available resources, either the **District** or an **authorized municipality** will make the final determination as to whether the proposed **high quality isolated wetland** modification represents the least amount of **wetland impact** required to allow economic use of the **parcel**-property or to mitigate the road hazard, and a determination as to whether a permit should be granted.

Table 4. Wetland Impact Matrix					
Wetland Type	Wetland Area	§604.2	§604.3	§604.4	§604.5
Corps Jurisdictional Wetland	Any	x			
Standard	<0.10 acre				х
Isolated Wetland	≥0.10 acre			х	
High Quality Isolated Wetland	Any		x		

- 4. **Development** that impacts onsite **standard isolated wetlands** that are equal to or greater than one-tenth of an acre (0.10 acre) in aggregate shall be prohibited unless documentation is submitted which demonstrates that no practicable alternative to **wetland** modification exists. Based upon a review of the submitted documentation and other available resources, either the **District** or an **authorized municipality** will make a determination as to whether the proposed **wetland** modifications will be permitted.
- 5. **Development** that impacts onsite **standard isolated wetlands** with a total acreage less than one-tenth of an acre (0.10 acre) in aggregate, including **contiguous <u>li</u>solated Waters** less than one-tenth of an acre (0.10 acre), does not require documentation showing that no practicable alternatives to **wetland** modification exist.

- 6. Development will be permitted only when the indirect environmental impacts to onsite and offsite wetlands can be sufficiently evaluated, minimized, and mitigated as specified in §604 and §605 of this Ordinance. The designed hydrology should be maintained as close to 100 percent of the existing hydrology as possible. An indirect wetland impact shall be assumed if the development activity causes the wetland hydrology to fall below 80 percent, or to exceed 150 percent, of the existing condition storm event runoff volume to the wetland for the 2-year, 24-hour storm event.
- 7. Detention facilities are permissible in standard isolated wetlands. Detention facilities are not permissible in high quality isolated wetlands. Detention facilities are not permissible in Corps Jurisdictional Wetlands when prohibited by the Corps. When detention is provided in a standard isolated wetland:
  - A. The **wetland** hydrology should be maintained as close to 100 percent of the existing hydrology as possible;
  - B. The wetland hydrology shall not fall below 80 percent, nor exceed 150 percent, of the existing condition storm event runoff volume to the wetland up through the 2-year, 24-hour storm event; and
  - C. The **isolated wetlands** shall not be inundated with more than twelve inches of water above the **isolated wetland's** normal water elevation for longer than twenty four hours during **storm events** up to and including the 100-year, 24-hour **storm event**.
- 8. **Stormwater** outlets discharging into an **isolated wetland** will only be allowed provided that appropriate **volume control practices** and **erosion control practices** are proposed and the outlets discharge through proper energy dissipation and scour protection, such as a level spreader or vegetated swale.
- Mitigation for developments that impact an isolated wetland shall provide for the replacement of the lost wetland environment in accordance with Table 5 of this <u>Article 6</u> of this Ordinance:
  - A. Impacts to **standard isolated wetlands** less than one-tenth of an acre (0.10 acre) in aggregate do not require mitigation;
  - B. Impacts to standard isolated wetlands more than or equal to one-tenth of an acre (0.10 acre) in aggregate shall be mitigated at a minimum ratio of one-and-one-half acre of creation for each acre impacted (1.5:1);
  - C. **High quality isolated wetlands** impacts shall be mitigated at a minimum ratio of three acres of creation for each acre impacted (3:1);

- D. **Isolated wetland impacts** initiated after the effective date of this **Ordinance** and prior to issuance of a **Watershed Management Permit**, or other unauthorized impact shall be mitigated at a minimum ratio of three acres of creation for each acre impacted (3:1); and
- E. The **District**, federal, state, and local authorities may require a greater compensation ratio where unique **wetland** functions are threatened.

Table 5. Isolated Wetland Mitigation Requirement Ratios					
Wetland Quality	Area	§604.9.A	§604.9.B	§604.9.C	§604.9.D
Standard	<0.10 acre	None			
Isolated Wetland	≥0.10 acre		1.5:1		
High Quality Isolated Wetland	Any			3:1	
Impacts Prior to I	ssuance of Permit				3:1

- 10. When **development** impacts an **isolated wetland**, mitigation of said impacts shall be accomplished through one or more of the following options:
  - A. Payment into a **Corps** approved **wetland mitigation bank** <u>in accordance with</u> <u>§605.1</u>within the same **Watershed Planning Area** as the impact;
  - B. Payment into a **Corps** approved **wetland mitigation bank** that is closest to the **development** within the same **Corps** Watershed Service Area as the impact as shown in <u>Appendix D</u> of this **Ordinance**;
  - C. Enhancement of an existing onsite isolated wetland from a standard isolated wetland to a high quality isolated wetland, subject to §604 of this Ordinance;
  - D. Expansion of an existing onsite isolated wetland;
  - E.B. Onsite wetland mitigation that meets one of the following:; and
    - (1) <u>Enhancement of an existing onsite isolated wetland from a standard</u> isolated wetland to a high quality isolated wetland, subject to §604 of this Ordinance;
    - (2) Expansion of an existing onsite isolated wetland;

## (2)(3) Creation of a new wetland that meets the requirements of §604.13.

F.C. Offsite wetland mitigation within the same Watershed Planning Area as the impact.

- 11. Wetland mitigation for impacts to Corps jurisdictional wetlands shall not be credited toward wetland mitigation for impacts to isolated wetlands.
- 12. Mitigated **isolated wetlands** shall be designed to duplicate or improve the hydrologic and biologic features of the original **isolated wetland**.
- 13. Creation of **wetlands** for the mitigation of **development** impacts, within or affecting a **wetland**, may take place only within areas that are not currently **wetlands** and where there is reasonable expectation that **wetland mitigation** will succeed.
- 14. Either the **District** or an **authorized municipality** may allow an existing **isolated wetland** that is **contiguous** to a proposed **isolated wetland mitigation** <u>site area</u> to be enhanced in quality from a **standard isolated wetland** to a **high quality isolated wetland** in exchange for a partial reduction in the mitigation area required. In no case shall there be a loss of **wetland** function. Either the **District** or an **authorized municipality** may reduce the total **wetland mitigation** area required by 0.75 acre for every one acre of such **wetland** enhancement; however, the area of creation of new **wetlands** to compensate for unavoidable **wetland** loss shall not be allowed to fall below a ratio of one acre of creation for each acre impacted (1:1).
- 15. An **isolated wetland mitigation** plan shall be developed by the **co-permittee**<u>applicant</u>. This plan shall include design, construction, monitoring, and **maintenance** of the mitigation measures and shall meet the requirements of <u>Article 9</u> of this **Ordinance**. Cumulative impacts with a total acreage less than one-tenth of an acre (0.10 acre) to all onsite **standard isolated wetlands** do not require a mitigation plan.
- 16. **Development** in or affecting an **isolated wetland** shall be initiated only after the mitigation plan has been approved by either the **District** or an **authorized municipality**.
- 17. The design, analysis, and construction of all **wetland mitigation** shall comply with all applicable federal, state, and local regulations.
- 18. Either the **District** or an **authorized municipality** will require that the **copermitteeapplicant** provide annual monitoring reports on the status of the constructed mitigation measures for five years, or until such time that the performance criteria have been met. Either the **District** or an **authorized municipality** may also require the **copermittee** to undertake remedial action to bring the area into compliance with the mitigation plan.
- 19. **Development** within an **isolated wetland buffer** shall not, without mitigation:

- A. Adversely change the quantity, quality, or temporal and areal distribution of flows entering any adjacent **wetlands** or waters;
- B. Adversely affect any **groundwater** infiltration functions; or
- C. Destroy or damage vegetation that stabilizes **wetland** fringe areas or provides overland flow filtration to **wetlands**. The removal of invasive vegetation is not considered to be destruction or damage of vegetation.
- 20. Impacts to <u>wetland</u> buffer areas shall be mitigated through the replacement or enhancement of impacted functions.

## § 605. Wetland Banking

- 1. **Isolated wetland mitigation** provided through a **wetland mitigation bank** shall abide by the following hierarchy unless the method is not available, or unless the next method is justified through avoidance and minimization sequencing:
  - A. Payment into a **Corps** approved **wetland mitigation bank** in the same **watershed planning area**; or
  - B. Payment into a **Corps** approved **wetland mitigation bank** that is closest to the **development** within the same **Corps Watershed** Service Area as the impact as shown in <u>Appendix D</u> of this **Ordinance**.
- 2. The payment amount made into a **wetland mitigation bank** will be determined by multiplying the acres of required mitigation by the appropriate banking cost.
- 3. **Wetland mitigation bank** credits applied toward impacts to **Corps jurisdictional wetlands** may not be applied simultaneously to mitigate impacts to **isolated wetlands**.
- 4. Wetland mitigation banks shall be approved by the Corps.

#### § 606. Riparian Environments Requirements

- 1. **Riparian environments** provide any or all of the following functions:
  - A. Reduce **flood** flow rates, velocities, and volumes;
  - B. Prevent **erosion** and promote bank stability of streams, lakes, ponds, or **wetland** shorelines;

- C. Control **sediment** from **upland** areas, reducing the impact of urbanization on stream habitat and water quality by filtering and assimilating nutrients discharged from surrounding **uplands**;
- D. Insulate and moderate daily and seasonal stream temperature fluctuations by maintaining cooler in-stream temperatures for areas with overhanging vegetation;
- E. Serve as important areas for de-nitrification which reduces growth of algal blooms and subsequent depressed levels of dissolved oxygen in-stream; and
- F. Provide an effective mechanism for treatment of contaminated surface **runoff**.
- 2. Any **developments** involving **riparian environments** shall identify the boundaries of those **riparian environments** within the buffer area by using the following documents or procedures at the time of the **development** and which are summarized in Table 6-of this <u>Article 6</u> of this **Ordinance**:
  - A. For any **Jurisdictional Waters of the U.S.** that does not qualify as a **wetland**, the **riparian environment** shall be 50 feet from the **OHWM**.
  - B. For any **Isolated Waters** that does not qualify as a **wetland**, the **riparian environment** shall be 30 feet from the **OHWM**.
  - C. For any Jurisdictional Waters of the U.S. or for any Isolated Waters that do not qualify as a wetland, and which have a BSC of "A" or "B", the riparian environment shall be 100 feet from the OHWM.
  - D. For any **Jurisdictional Waters of the U.S.** or **Isolated Waters** that do not qualify as a **wetland** identified as a **BSS**, the **riparian environment** shall be 100 feet from the **OHWM**.

Table 6. Riparian Environment Determination         Buffer					
Biological Stream Characterization	Waters Classification	§606.2.A	§606.2.B	§606.2.C or §606.2.D	
	Jurisdictional Water of the U.S.	50 feet from the <b>OHWM</b>			
All Other Streams	Isolated Waters		30 feet from the <b>OHWM</b>		
BSC of "A" or "B" or BSS Streams	Jurisdictional Water of the U.S.			100 feet from the <b>OHWM</b>	

Isolated Waters		100 feet from the <b>OHWM</b>
-----------------	--	----------------------------------

- 3. The following are not considered to be **riparian environments** and shall be exempt from the **riparian environment** requirements of this **Ordinance**:
  - A. Roadside ditches created by excavation for the purposes of **stormwater** conveyance;
  - B. Channels or bodies of water created by unfinished **development** activities; or
  - C. Channels or bodies of water created by the construction of **stormwater facilities** for the purposes of **stormwater** management.

# § 607. Requirements for Development <u>That AffectAffecting</u> the Function of Riparian Environments

- 1. **Development** that impacts **Jurisdictional Waters of the U.S.** or <u>Corps</u> **Jurisdictional Wetlands** on the **development site** shall be prohibited unless a permit for the regulated activities is obtained from the appropriate federal and state authorities.
- 2. To the extent practicable, the existing functions of a **riparian environment** as defined by §606.1 of this **Ordinance** shall be protected.
- 3. Adverse impacts to **riparian environment** functions shall be defined as:
  - A. Modification or relocation of streams and channels;
  - B. Significant changes to quantity, quality, or distribution of flows draining to any adjacent **wetlands** or waters; or
  - C. Damage to vegetation that overhangs, stabilizes, and provides overland flow filtration, or shades stream channels, **wetlands**, or impoundments that normally contain water. The removal of invasive vegetation is not considered to be destruction or damage of vegetation. The removal of vegetation and downed trees impeding drainage is not considered to be damage to vegetation when included as part of a **District** recognized program or **project** for stream **maintenance**, or stabilization, restoration, or enhancement.
- 4. Adverse impacts to the existing functions of a **riparian environment** shall be mitigated and a mitigation plan shall be prepared.
- 5. The following requirements pertain to channel relocation and stabilization practices:
  - A. When practicable, impacts to natural streams and channels should be avoided;

- B. If a channel is completely or partially relocated, the newly created portion shall be constructed in a manner which will allow naturalizing to occur including, but not limited to, meandering, pools, or riffles;
- C. New or relocated channels shall be built under dry conditions through the diversion of the normal flow within the channel. All items of construction (including establishment of vegetation) shall be completed prior to diversion of water into the new channel;
- D. If a channel is modified, an approved and effective erosion and sediment control practice to minimize and control suspended sediment and degradation of downstream water quality must be installed before excavation begins. The installed means must be maintained throughout the construction period and conform to the requirements of <u>Article 4</u> of this Ordinance;
- E. The length of any new or relocated channel shall be greater than or equal to the length of the disturbed channel;
- F. Any channel modifications shall meet all other requirements in the **Ordinance**, including the **floodplain** and **floodway** requirements described in §601 and §602 of this **Ordinance**;
- G. The **co-permittee** shall provide a plan and profile of the existing and proposed channel and supporting calculations for the channel width, depth, sinuosity, and riffle locations. Impacts on **flood** flows and **flood** elevations shall be evaluated using appropriate hydrologic and hydraulic methods;
- H. Streams and channels shall be expected to withstand all events up to the **base flood** without increased **erosion**. Hard armoring of banks with concrete, bulkheads, riprap, and other man-made materials shall be avoided where practicable. Hard armoring shall be used only where **erosion** cannot be prevented by use of bioengineering techniques or gradual slopes. Such armoring shall not have any adverse impact on other properties, nor shall it have an adverse impact upon the existing land use; and
- I. All **disturbed areasproject** areas must be replanted for stability with native vegetation where appropriate. The **TGM** provides examples of native vegetation that is appropriate in **riparian environments**.
- 6. Re-vegetation of **disturbed areas**-within **riparian environments** shall take place as soon as possible. In accordance with §402.1 of this **Ordinance**, stabilization practices shall be initiated as soon as practicable in portions of the **site**-where construction activities have temporarily or permanently ceased.

- 7. **Stormwater** outlets discharging into a channel will only be allowed provided that appropriate **volume control practices** are implemented and that they discharge through proper energy dissipation, such as a level spreader or vegetated swale.
- 8. A riparian mitigation plan in accordance with §302.2.E(2) and §303.2.N of this **Ordinance** shall be developed. Mitigation of **riparian environment** impacts shall include design, construction, and continued monitoring and **maintenance** of the mitigation measures and shall meet the requirements of <u>Article 9</u> of this **Ordinance**.
- 9. The design, analysis, and construction of all **riparian environment** mitigation measures shall comply with all applicable federal, state, and local regulations.
- 10. **Development** in or affecting a **riparian environment** shall be initiated only after a mitigation plan has been approved by either the **District** or an **authorized municipality**.
- **11.** Either the **District** or an **authorized municipality** will require that the **co-permittee** provide annual reports monitoring the status of the constructed mitigation measures for five years, or until such time that the performance criteria has been met. Either the **District** or an **authorized municipality** may also require the **co-permittee** undertake remedial action to bring the area into compliance with the mitigation plan.

#### § 608. Requirements for Outfalls

- All new and reconstructed outfalls to any waterways within Cook County, including Lake Michigan, require a Watershed Management Permit. For new and reconstructed outfalls to waterways located in the City of Chicago, a facility connection authorization is required.
- 2. All new and reconstructed **outfalls** must provide an appropriate energy dissipation structure. **Outfalls** constructed within riparian environments will be subject to the requirements of §607 of this **Ordinance**.
- All new and reconstructed **outfalls** to Lake Michigan must provide a water quality device to pre-treat all discharge into the lake.
- 4. Neither erosion nor downstream flooding shall result from discharge from a new or reconstructed outfall. In accordance with <u>Article 4</u> of this Ordinance, stabilization practices shall be initiated as soon as practicable in portions of the site where construction activities have temporarily or permanently ceased.
- 5.<u>11.</u> All new and reconstructed **outfalls** within **Cook County** for which a **Watershed Management Permit** is required shall comply with the details, technical requirements, and design guidelines contained in the **TGM**.

[This page is intentionally blank.]

# **ARTICLE 7. REQUIREMENTS FOR SEWER CONSTRUCTION**

#### § 700. General Sewer Construction Requirements

- The intent of <u>Article 7</u> of this **Ordinance** is to supersede requirements of the repealed Sewer Permit Ordinance and the Manual of Procedures, as described in §104 of this Ordinance, as these prior ordinances related to the regulation, permitting, and enforcement of qualified sewer construction.
- 2.1. A Watershed Management Permit is required for qualified sewer construction as defined in §701 of this Ordinance.
- **3.2** A **Watershed Management Permit** is not required for non-qualified sewer construction, as defined in §701.2 and §701.3 of this **Ordinance**.
- 3. All **permittees** and **co-permittees** applicants shall submit the documents specified in <u>\$307Article 3</u> to verify compliance with the requirements in Article 7 of this **Ordinance**.
- 4.<u>1- All qualified sewer construction shall meet the requirements specified under Article 7 of this Ordinance.</u>
- <u>All qQualified sewer-construction</u> shall meet the requirements specified <u>under\_in</u> Article
   <u>7 of this Ordinance</u> and the analysis, design, and performance standards specified in the <u>TGM</u>.
- 5. Any qQualified sewer construction that is planned in conjunction with general site development shall also meet the requirements specified under in Article 4, and Article 5 of this Ordinance, and any applicable requirements of Article 6 of this Ordinance where applicable. Qualified sewer that conveys stormwater shall not:
  - A.- Result in any new or additional expense to any person other than the co-permittee as a result of stormwater discharge;
  - B.<u>A.</u>Increase flood elevations or cause an adverse impact to stormwater conveyance capacity upstream or downstream of the area under the ownership or control of the co-permittee;
  - C.<u>A.</u> Pose any increase in flood velocity or impairment of the hydrologic and hydraulic functions of streams and floodplains unless a water resource benefit is realized;
  - D.<u>A. Unreasonably or unnecessarily degrade surface or groundwater quality; and</u>
  - E.A. Violate any provision of this Ordinance either during or after construction.

- 6.<u>1.</u> All permittees and co-permittees shall submit the documents specified in §307 to verify compliance with the requirements in Article 7 of this Ordinance.
- 7. Design and performance standards of all **qualified sewer construction** shall be consistent with the **TGM**.
- 8.6. Qualified sewer construction installed under the provisions of this Ordinance shall be maintained according to the criteria and guidelines established in <u>Article 9</u> of this Ordinance.
- 9.<u>1. Qualified sewer construction shall be designed to comply with all Federal, State, and local</u> laws and engineering standards pertaining to sewer construction, including but not limited to:
  - A. The District's Sewage and Waste Control Ordinance;
  - B.A.\_\_\_\_Title 35 of the Illinois Administrative Code;
  - C.<u>A.</u>Illinois Pollution Control Board Technical Releases and other applicable rules and regulations issued;

D.<u>A. Illinois Recommended Standards for Sewage Works;</u>

E.A. Standard Specifications for Water & Sewer Construction in Illinois; and

F.<u>A.</u>Recommended Standards for Wastewater Facilities.

- 10.7. The District may enter into service agreements, the area of which is subject to the requirements specified in Article 7 of this Ordinance to provide an outlet for sanitary sewer service, for the following service areas types:
  - A. **Cook County municipalities** that are **contiguous** to the <u>District</u> corporate limits-of the <u>District</u>; or
  - B. **Multi-\_county municipalities**, provided that the **municipality** is located partly within the corporate limits of the **District**.

When the area to be served by the service agreement is not within the corporate limits of the **District**, the terms and conditions of <u>Article 7</u> of this **Ordinance** apply to the area to be served.

11.8. Connection impact fees, as indicated in Appendix F of this Ordinance, for annexing areas into the District are required for the following areas annexing into the District corporate limits:-

- A. Any permittee and co-permitteeapplicant that have has not previously paid a connection impact fee for any permit project area that annexed into the District on or after July 9, 1998, shall pay a connection impact fee to the District at a time that such when said area or a portion thereof is the subject of a Watershed Management Permit.
- B. **Connection impact fees** are not required for:
  - (1) Publicly owned facilities performing a local governmental function that discharge only domestic sewage into the District's collection facility water reclamation facilities; or
  - (2) Real estate tax-exempt facilities that discharge only domestic **sewage** into the **District's** collection facility water reclamation facilities.

C. Connection impact fees are contained in <u>Appendix F</u> of this **Ordinance**.

#### § 701. Qualified Sewer Construction

- 1. Qualified sewer construction is considered all-public and private new sewers and new sewer connections, exterior to a building envelope, including sewer repair and sewer replacement. Qualified sewer construction includes any of the following all new and replacement service sewer, sanitary sewer, combined sewer, and storm sewer when located within the combined sewer area or when tributary to District water reclamation facilities, including any of the following:
  - A. New and replacement sewers including:
    - (1) Sanitary sewer (public and private);
    - (2) Sanitary service sewer (exterior to building envelope);
    - (3) Combined sewer;
    - (4) Storm sewer within combined sewer areas;
    - (5) Storm sewer tributary to a combined sewer and/or a District collection or water reclamation facility;
  - B.A. Structures and appurtenances to sewers listed above;
  - C.B. Pump station and Fforce main, including modification and pump replacement conveying any flows from sewer listed above;
    - (1) Repair of an existing lift station or sewer listed above;

(2)(1) \_\_Reinstatement of an existing unpermitted sewer as listed above;

- D.C. Cured-In-Place-Pipe-Lining (CIPP) rehabilitation of existing public sewers; and
- E.D. Alterations to the conveyance capacity of a sewer system, as listed above.;
- E. Reinstatement of an existing unpermitted sewer-as-listed above;
- F. <u>New and replacement sSewer connections at the **building** foundation, or within the **right-of-way** or public easement;<del>, including:</del></u>
  - (1) Building connections at the building envelope;
  - (2) Public sewer connections in the right of way;
  - (1) Direct connection to a **District** facility; and
  - (3) Direct connections to District interceptors or interceptor structures, (except for within the City of Chicago);
  - (4) Direct connections to **District TARP structures** or tunnels (except for within the City of Chicago);
  - (5) Direct connections to **District**-owned reservoirs, properties or facilities (pump stations, **water reclamation facilities**, etc., except for within the City of Chicago); and
  - (6)(2) Outfalls to <u>a</u> waterways or Lake Michigan (except for within the City of Chicago).
- <u>G.</u> <u>Treatment and pretreatment facilities, includinge, but are not limited to,</u> <u>treatment processes, private treatment plants, oxidation ponds, and similar</u> <u>facilities.</u>
- G. For direct connections and outfalls noted above, §701.1.B.(3–6), within the City of Chicago, refer to Facility Connection Authorization in §703 of this Ordinance.
- 2. Non-qualified sewer-construction includes any of the following:
  - <u>A.</u> <u>Service sewer or storm sewer for Private a single-family home, storm drain or</u> <u>service sewer (less than three (3) units) including when located within a</u> <u>residential subdivision, provided the service sewer;</u>
    - (1) Does not run parallel within the **right-of-way** or public easement;

- (2) Does not require an extension of the receiving system within the **right-of-way** or public easement to provide service; and
- (1)(3) Conveys domestic **sewage** only and complies with §702.2.C of this **Ordinance**.
- B. Plumbing internal to any **building-envelope**;
- C. Storm sewer tributary to a waterway when located within the separate sewer areas;
- D. Septic systems and associated sewers that do not discharge effluent to District water reclamation facilities;
- E. Sewers and sewer connections constructed outside of <u>the</u> **District** corporate limits or service agreement areas, at the time of permit application;
- F. <u>Sewers and sewer connections for Pp</u>rivate grey water, reclamation, or water harvesting <u>systems sewers and associated connectionswhen</u> located <u>within the</u> **separate sewer areas** and not tributary to **District water reclamation facilities**;
- G. **Structure** fFooting drains to protect a **building** or **structure** foundation; and
- H. Within combined sewer areas, perforated uUnderdrains solely associated with green infrastructure improvements or volume control practices when located within the combined sewer area that meets the following conditions:
  - (1) <u>Discharge is</u> **‡**tributary to a **waterway**; or
  - (2) Conform with §502.22 of this Ordinance and tThe groundwater separation design guidelines contained in the TGM.
- 3. Sewer mMaintenance and inspections of sewers and associated structures and appurtenances is are considered non-qualified sewer construction and includes any of the following:
  - A. Cured-In-Place-Pipe-Lining (CIPP) <u>rehabilitation</u> of <u>a service sewer</u> described in §701.2.A of this **Ordinance** or <u>existing</u> previously permitted private sewers;
  - B. Grouting of existing sewers; and
  - C. Jetting, cleaning, and root-treating-of existing sewers.

#### § 702. Qualified Sewer Construction Requirements

1. **Qualified sewer** construction shall not:

- A. Pollute public potable water supply systems, (water mains), or water service lines;
- B. Pollute **waterways**, water bodies, or **groundwater**;
- C. Discharge sanitary sewage without treatment:
  - (1) Onto the ground; or
  - (1)(2) Into a storm sewer systemstormwater facility in a separate sewer area tributary to a waterway; or

#### (2)(1) Onto the ground; or

- (3) Into a receiving waterway;
- D. <u>Convey-Discharge</u> industrial wastes that qualify for<u>without</u> pre-treatment<u>when</u> required;
- E. Drain clean clear groundwater into a collection system tributary to a water reclamation facility;
- Result in any new or additional expense to any person other than the copermittee as a result of stormwater discharge;
- Increase flood elevations or cause an adverse impact to stormwater conveyance capacity upstream or downstream of the area under the ownership or control of the co-permittee;
- Pose any increase in flood velocity or impairment of the hydrologic and hydraulic functions of streams and floodplains unless a water resource benefit is realized:
- Unreasonably or unnecessarily degrade surface or groundwater quality; and
- Violate any provision of this Ordinance either during or after construction.
- E. Violate §501.1 of this **Ordinance** when **stormwater** is conveyed;
- F. Allow stormwater to enter a sanitary- sewer-systems in separate sewer areas:
- <u>G.</u> Allow excessive-infiltration and inflow in excess of one-hundred (100) gallons per twenty-four (24) hours per mile per inch-diameter of the sewer for any section of the system and at any time during its service life that is into a collection system tributary to **District water reclamation facilities**:

- F.H. Increase basement backups, sanitary sewer overflows, or combined sewer overflows-by disproportionally decreasing sewage capacity within the existing sanitary sewer system and/or combined sewer system; and
- G.<u>A.</u>Allow excessive infiltration and inflow into a collection system tributary to water reclamation facilities;
- H.A.\_\_Allow stormwater to enter sanitary sewer systems in separate sewer areas;
- I. Combine storm sewer flow with sanitary sewage within a parcel (including within Combined Sewer Areas). Complete separation of sewers shall be provided within a parcel, and sewage may only be combined at the property line, immediately prior to the public combined sewer main connection; and
- J.\_\_\_\_Violate any provision of this **Ordinance** either during or after construction.
- 2. Qualified sewer construction requirements by project typeshall:
  - A. Qualified sewer construction shall b Be designed and constructed to comply with all Federal, State, and local laws, and engineering standards pertaining to sewer construction, including, but not limited to:
    - (1) The District's Sewage and Waste Control Ordinance;
    - (2) Title 35 of the Illinois Administrative Code, including Part 370, Illinois Recommended Standards for Sewage Works:
    - (3) Illinois Pollution Control Board IPCB Technical Releases and other applicable rules and regulations issued;
    - Illinois Recommended Standards for Sewage Works;
    - (4) Standard Specifications for Water & Sewer Construction in Illinois, published by the Illinois Society of **Professional Engineers**; and
    - (5) Recommended Standards for Wastewater Facilities, published by the Great Lakes-Upper Mississippi River Board of State and Provincial Public Health and Environmental Managers.
  - B. Be constructed with <u>Wwatertight</u> material, joints, and connections to sewers, <u>structures</u>, or appurtenances. <u>connections</u> are required for any storm sewer, <u>sanitary</u> sewer, or combined sewer, excluding underdrains, tributary to a combined sewer. Watertight connections per sanitary sewer standards are required between sewer segments and all manholes, inlets, and structures.<u>When</u>

a **structure** or appurtenance is subject to surface water inundation, a bolt-down watertight frame and cover shall be provided unless the **structure** is:

- (1) Elevated to at least the **FPE** when located within or adjacent to a **floodplain**; or
- (2) Elevated to at least one (1) foot above the 100-year high water elevation associated with a **stormwater detention facility**.
- <u>C.</u> <u>All developments shallBe designed to</u> provide a separate **sanitary sewer** and a separate **storm sewer** within the **property** <u>holding</u>s <u>lines of the developmentand</u> <u>all of the following shall apply-:</u>
  - (1) Floor drains located within the **building** shall connect to the **sanitary sewer** system;
  - (2) The following shall discharge onto the ground, or connect to the storm sewer system or stormwater facility, and shall not connect to the sanitary sewer system:
    - (a) Downspouts, roof drains, or window well drains;
    - (b) Footing drains used to protect a **building** or **structure** foundation; and
    - (c) Sump pumps or any drains used to collect and discharge groundwater or stormwater.
  - (3) Underdrains shall discharge onto the ground, or connect to the storm sewer system or stormwater facility, and shall not connect to the sanitary sewer system. Underdrains shall not be tributary connect to a the combined sewer system or a storm sewer system that is tributary to District water reclamation facilities, unless:
    - (a) Separation is provided upstream of the receiving **combined sewer** system or **storm sewer** system; or
    - (b) The underdrain is intended to protect a building or structure foundation and cannot discharge to a storm sewer; or The underdrain is used in conjunction with green infrastructure or volume control practices, and conforms to \$701.2.H of this Ordinance the groundwater separation design guidelines contained in the TGM and Underdrains shall not be directly connected to any sewer tributary to a combined sewer without a backflow prevention device is provided.

- D. <u>Development in combined sewer areas shall c</u>Ollect, route, and discharge stormwater to the <u>a</u> waterway when located within the <u>combined sewer area</u> as required in §502.17 of this Ordinance.
- E. Discharge into a receiving system that drains by gravity or by permanent pump, and shall not connect to a system that promotes septic conditions or deposition of solids.
- F. A sewer bypass system shall be provided during construction, as necessary, and shall:
  - (1) Be capable of maintaining the full capacity of the sewer system such that service for all facilities connected to the affected sections of the sewer system is not disrupted and maintained at all times; and
  - (2) Not be installed within or discharge into any waterway, creek, canal, channel, ditch, river, pond, storm sewer, stormwater facility, floodplain, riparian environment, wetland, or any other system used to drain and convey groundwater or stormwater from land.

A. A. Single-Family Home

- (1) Private single-family residential service sewer (less than three (3) units) is exempt from these Ordinance requirements, provided that:
  - (a) An extension of public **qualified sewer** construction is not required to obtain service access; and
  - (b) Wastes consist of domestic sewage only.
- (2) Single family residential service sewer shall not run:
  - (a) Parallel to the right of way; or
  - (b) Extend beyond the ends of the right-of-way frontage.
- B. Residential Subdivision
  - (1) Any extension of public **qualified sewer** construction within a residential subdivision **development** requires a **Watershed Management Permit**.
  - (2) An application submittal for a **Watershed Management Permit** shall include a plan and profile of all public sewers.

- (3) Each residential single-family **service sewer** meeting conditions specified under §700.1 of this **Ordinance** can be considered exempt from these requirements.
- (4) Refer to Table 2 in <u>Article 5</u> of this **Ordinance** to determine **site stormwater** management requirements.
- C. Multi Family Residential Sewer
  - (1) Residential service sewer for a building with three (3) units or more requires a Watershed Management Permit.
  - (2) A multi-family residential service sewer may require an inspection manhole prior to the public right-of-way. The appropriate District inspection manhole detail is available from the TGM and shall be provided on the plans, when appropriate.
- D. Refer to Table 2 in <u>Article 5</u> of this **Ordinance** to determine **site stormwater** management requirements.
- E. Non-Residential Service Sewer
  - (1) Non-residential service sewer requires a Watershed Management Permit.
  - (2) All **non-residential service sewers** require inspection manholes prior to the public **right-of-way**. The appropriate **District** inspection manhole detail is available from the **TGM** and shall be provided on the plans.
  - (3) Refer to Table 2 in <u>Article 5</u> of this **Ordinance** to determine **site stormwater** management requirements.
  - (4) Refer to the **TGM** for further design guidelines.
- 3. **Qualified sewer** construction shall incorporate the following items:
  - A. An inspection manhole shall be constructed on all **non-residential** sanitary service sewers, and on **multi-family residential** sanitary service sewers when applicable, within the **property holding** and prior to discharging into the sewer main. The inspection manhole shall not convey any stormwater or groundwater.
    - (5) Objectionable Wastes. When the use of a non-residential building is such that it will produce objectionable wastes or heavily-loaded discharges, (e.g. auto service, garage, car wash), the co-permittee shall comply with all of the following requirements:

- (a) Provide a triple basin, or similar settling **structure**, to treat all nondomestic flow, prior to discharging into the sewer main;
- (b) Perform regularly scheduled maintenance to remove and properly dispose of all collected objectionable wastes; and
- (c) Provide a detail of the triple basin (or settling **structure**) on the plans.
- (6) Fats, Oils and Grease. When the use of a non-residential building is such that Fats, Oils, and Grease are expected to be produced and discharged (e.g. restaurants), the co-permittee shall comply with all of the following requirements:
  - (a) Provide a grease separator, or similar device, to treat all non-domestic flow, except the discharge from an automatic dishwasher, prior to discharging to the sewer main;
  - (b) Perform regularly scheduled maintenance to remove and properly dispose of all collected fats, oils, and grease; and

F. Provide a detail of the grease separator on the plans.

- (1) Industrial Waste Potential. When the use of a non-residential building does not involve processes or operations that will produce industrial wastes (e.g. warehouse), the co-permittee shall:
  - (a) Provide a statement on the **owner**'s letterhead describing the use of the **building**; and
  - (b) Certify that no **industrial waste** will be allowed to discharge into the sewer system.
- (2) Industrial Waste Present. When the use of a non-residential building involves processes or operations that will produce industrial wastes (e.g. chemical plating, industrial food processing, etc.), the co-permittee shall submit:
  - (a) A statement on the **owner**'s letterhead describing the use of the **building** and the processes used;
  - (b) The additional appropriate permit forms, disclosing the planned effluent characteristics of wastes;
  - (c) The additional appropriate permit forms for documenting the onsite treatment / pre-treatment facilities planned;

- B. When the use of a **building** is such that it will produce non-domestic or industrial waste, the following shall be provided within the property holding and prior to discharging into the sewer main:
  - (1) Grease separator, or similar separation appurtenance, when fat, oil, or grease is produced (e.g. restaurant);
  - (2) Triple basin, or similar settling appurtenance, when objectionable waste or heavy-loaded discharges are produced (e.g. auto service, carwash); or
  - (3) Treatment or pretreatment facility when **industrial waste** is produced (e.g. chemical plating, industrial food processing).
- G.C. Public-Lift Station / Force Main\_pump stations and force mains, shall comply with the following:
  - (1) Gravity sewers shall be used whenever practicable. <u>LiftPump</u> stations and force mains <u>may shall</u> only be used after all other alternatives have been exhausted;.
  - (2) The pump station and force main shall be designed and incorporate the following:
    - (a) Lift station pPumping capacity shall be designed and justified on the basis of dry weather flow <u>at the time of permit application</u>. The <u>design flow shall be expected</u><u>calculated</u> from the population <u>equivalent to be served</u><u>of the service area with an appropriate</u> <u>peaking factor</u> at the time of permit **development**, or derived from actual flow monitoring data or derived from actual water use data-<u>i</u>
    - (b) Additional pumping capacity accommodations may be made for reasonable future build-out of undeveloped / underdeveloped areas within the tributary sewer shed. In such situations, a future service area exhibit and flow estimate must be provided to justify final lift station capacity.
    - (b) Lift stations shall be designed to operate with standby pumping capacity available for system redundancy in the event of a pump failure. Multiple pumps shall be provided and have capacity such that, with any pump out of service, the remaining pumps will have capacity for the calculated design flow. When only two (2) pumps are provided, they shall be the same size;

- (c) <u>Automatically alternate the pumps in use; Pumps will be designed</u> to alternate operation to evenly distribute wear and to ensure the standby pump is regularly exercised. Double pumping (dual discharge of design flow rated pumps) in excess of the calculated peak capacity is prohibited.
- (d) Pumping in excess of the calculated design flow is prohibited; and Unjustified excessive lift station capacity (including existing facilities under rehabilitation) is prohibited.
- (e) Emergency pumping capability shall be provided and shall be accomplished by connection of the pump station to at least two (2) independent power sources, by portable or in-place electric generation equipment, or by portable pumping equipment with sufficient capacity to maintain the capacity of the pump station.
- (3) Flood protection provisions shall be provided for<u>Lift pump stations</u>, <u>facilities (including mechanical and electrical equipment</u>,) flood protection <u>requirements are distinguished</u> based on the following type of work:
  - (a) New pump stations shall be located outside the limits of the regulatory floodplain, elevated to at least the FPE, or floodproofed to protect against the base flood. New pump stations shall also be designed and located such that it is accessible to provide maintenance at all times during the base flood.
  - (b) Existing liftpump stations facilities to be repaired or rehabilitated shall have all above-ground equipment elevated above to at least the FPE, or floodproofed to protect against the base flood. Where possible, ground openings shall be adjusted above to at least the FPE, or be floodproofed to protect against the base flood and constructed with watertight bolt down watertight bolt-down structure covers/lids to protect against the base flood.-
    - New lift station facilities shall be located above the FPE and outside the limits of the regulatory floodplain. New lift stations facilities shall also be carefully located to ensure maintenance access at all times during the base flood.
- (2) Discharge of force mains directly into another lift station is discouraged and is only allowed when it is impracticable to discharge into a gravity sewer. Where a force main or a lift system is designed to discharge into another

lift station, a detailed report is required to justify such design and shall include:

- (a) A written statement that other methods were considered and exhausted;
- (b) A written recommendation of the design supported by engineering considerations;
- (c) Written approval of the **owner** of the receiving lift station acknowledging the risks and the need for additional **maintenance**; and
- (d) A maintenance and operation agreement between the co-permittee and owner specifying the responsibilities of each in case of failure of either lift station.
- (3) Completion of the appropriate additional permit schedule for documentation of lift station design and capacity.
- (4) Refer to the **TGM** for further design guidelines.
- D. Stream crossings shall comply with the following:
  - (1) The top of all sewers entering or crossing the stream shall be at a sufficient depth below the natural bottom of the stream bed to protect the sewer. The following cover requirements shall be provided:
    - (a) One foot of cover when the sewer is located in rock;
    - (b) Three feet of cover when the sewer is located in other material; or
    - (c) In a paved channel, the top of the sewer shall be located below the bottom of the channel pavement.
  - (2) Less cover may be approved only if the proposed sewer crossing will not interfere with future modifications to the stream channel and additional provisions are provided to protect the sewer; and
  - (3) Sewers entering or crossing a stream shall be constructed of ductile iron pipe with mechanical joints, or other material capable of absorbing pipe movement and joint deflection while remaining intact and watertight.
- H.E. When a District Interceptor, TARP and other Ddirect Connections to a District Facilities facility is proposed, the **applicant** shall:

- (1) Excluding the City of Chicago, dDirect connections to District facilities require a Watershed Management Permit. For direct connections within the City of Chicago refer to Facility Connection Authorization in §703 of this Ordinance.
- (2) Refer to §701.1.B of this **Ordinance** for a list of **District** facilities requiring a permit for direct connection.
- (3)(1) Preliminary coordination with the **District** is recommended prior to submitting a permit application for proposed connections to **District** facilities. The **co-permittee shall** formally petition the **Director of Engineering**, or his/her designee, in writing to schedule a coordination meetingContact the **District** to obtain **record drawings** of the **District** facility, and-
- (4)(2) Obtain Wwritten approval from the **District** shall be obtained prior to entering any **District**-facilities (including **TARP** and interceptor manholes) facility.
- (5) The appropriate District direct connection details, specification for connection, and proper construction requirements are available from the TGM and shall be provided on the plans. Refer to the TGM for further design guidelines.
- (6) Complete the appropriate additional permit schedule for documentation of direct connections to **District** facilities.
- +F. New or reconstructed **Oputfalls**-Connections to a **waterway** or Lake Michigan shall comply with the following:
  - (1) Excluding the City of Chicago, a<u>A</u>ll new and reconstructed **outfalls** to waterways and Lake Michigan within Cook County require a Watershed Management Permit. For outfalls within the City of Chicago refer to Facility Connection Authorization in §703 of this Ordinance.
  - (2) New and reconstructed **outfalls** shall comply with the requirements of §608 of this **Ordinance**.
  - (3) All new and reconstructed **outfalls** within **Cook County** shall comply with the details, technical requirements, and design guidelines contained in the **TGM**.
  - (4) Complete the appropriate additional permit schedule to document the **outfall** connections location.

- (1) All new and reconstructed outfalls to any waterways within Cook County, including Lake Michigan, require a Watershed Management Permit. For new and reconstructed outfalls to waterways located in the City of Chicago, a facility connection authorization is requiredAll new and reconstructed outfalls must shall provide an appropriate energy dissipation structuredevice;-
- (2) All new and reconstructed outfalls to Lake Michigan must shall provide a water quality device to provide pre-treatment of all discharge into the lake;
- (5)(3) All **Ooutfalls** constructed within <u>a</u>riparian environments <u>will beare</u> subject to the requirements of §607 of this **Ordinance**; and
- (4) Neither **erosion** nor downstream **flooding** shall result from <u>the</u> discharge from a new or reconstructed of the **outfall**. In accordance with <u>Article 4</u> of this **Ordinance**, **stabilization** practices shall be initiated as soon as practicable in portions of the **site** where construction activities have temporarily or permanently ceased.All new and reconstructed **outfalls** within **Cook County** shall comply with the details, technical requirements, and design guidelines contained in the **TGM**.
- . Treatment and Pretreatment Facilities
  - (1) Treatment and pretreatment facilities include, but are not limited to, treatment processes, private treatment plants, oxidation ponds, and similar facilities.
  - (2) Preliminary coordination with the **District** is recommended prior to submitting a permit application for proposed treatment facilities. The co-applicant shall formally petition the **Director of Engineering**, or his/her designee, in writing to schedule a coordination meeting.
  - (3) Refer to the **TGM** for further design guidelines.
- K.G. The removal or abandonment of a <u>Septic</u> <u>Systems</u> shall comply with the <u>following</u>:
  - (1) The District does not regulate the design, construction, or maintenance of septic systems for sewage disposal serving a single-family home or building. When proposing septic systems, the co-permittee shall obtain permits from all relevant local and state authorities.

- (2) Septic systems shall not discharge effluent to a sewer tributary to the **District**'s interceptors or **water reclamation facilities**.
- (1) When septic systems are disconnected and a sanitary service connection is made, The existing septic systems shall be removed or abandoned. - by completely filling the tank Abandoned septic tanks shall be removed or filled with granular material:-
- (2) Connections and piping to the new sanitary service sewer system shall be watertight and made upstream of the septic tank; and. All existing septic systems and tank connections to be abandoned shall be plugged with nonshrink mortar or cement.
- (3) The **applicant** shall conduct an internal and external inspection of the **buildings** and premises to be connected to the new sanitary **service sewer** to identify infiltration and inflow (I/I) sources due to faulty, illegal, and improper connections. The sanitary **service sewer** shall not be put in service until all I/I sources are eliminated.
- (4) Non-residential projects on septic systems or private treatment plant systems that propose connection to a sanitary sewer system shall provide stormwater detention for all proposed development. Refer to Table 2 in <u>Article 5</u> of this Ordinance to determine site stormwater management requirements.
- (5) Refer to the **TGM** for further design guidelines.
- H.When a private-to-private sewer connection within private property is proposed,<br/>the applicant shall submit written permission from the private owner and a<br/>recorded maintenance agreement to the District.
- L. Sewer Construction in Floodplain
  - (1) All proposed sanitary **structures** shall have above ground openings located above the **FPE** or shall be constructed with watertight bolt down **structure** covers/lids.
  - (2) Refer to <u>Article 6</u> of this **Ordinance** for further requirements regarding **development** within **flood protection areas**.
  - (3) Refer to the **TGM** for further design guidelines.

- (4)<u>(1)</u>Lift station facilities (including mechanical and electrical equipment) **flood** protection requirements are distinguished based on the following type of work:
  - (a) Existing lift station facilities to be repaired or rehabilitated shall have all above ground equipment elevated above the FPE. Where possible, ground openings shall be adjusted above the FPE or be constructed with watertight bolt down structure covers/lids to protect against the base flood.
  - (b)<u>(a)</u>New lift station facilities shall be located above the FPE and outside the limits of the **regulatory floodplain**. New lift stations facilities shall also be carefully located to ensure **maintenance** access at all times during the **base flood**.

#### § 703. Facility Connection Authorization

- Within the City of Chicago, a facility connection authorization application is necessary to track the following types of connections to District owned, operated, and maintained facilities, and for impact to District owned or leased property:
  - A. District Interceptor, TARP and other Direct Connections to District Owned Sewer Collection Facilities
    - (1) Preliminary coordination with the **District** is recommended prior to submitting a facility connection authorization application for proposed connections to **District** facilities. The co-applicant shall formally petition the **Director of Engineering**, or his/her designee, in writing to schedule a coordination meeting.
    - (2) Written approval from the **District** shall be obtained prior to entering any **District** facilities including **TARP** and interceptor manholes.
    - (3) The appropriate District direct connection details, specification for connection, and proper construction requirements are available from the TGM and shall be provided on the plans. Refer to the TGM for further design guidelines.

B. District Property Impact

(1) All impacts, including new planned improvements, on **District** owned or leased property within **City of Chicago** must first obtain a **facility connection authorization**.

- (2) Preliminary coordination with the **District** is recommended prior to submitting a **facility connection authorization** application for proposed improvements to **District** property or facilities. The co-applicant shall formally petition the **Director of Engineering**, or his/her designee, in writing to schedule a coordination meeting.
- (3) Written approval from the **District** shall be obtained prior to entering any **District** facilities including **TARP** and interceptor manholes.
- C. Outfall connections to the Chicago Area Waterway System and Lake Michigan
  - (1) All new and reconstructed **outfalls** connections either direct or indirect to the Chicago Area Waterway System or Lake Michigan within the City of Chicago must first obtain a **facility connection authorization**.
  - (2) New and reconstructed **outfalls** structures shall comply with the requirements of §608 of this **Ordinance**.
  - (3) All new and reconstructed outfalls shall comply with the details, technical requirements, and design guidelines contained in the **TGM**.

[This page is intentionally blank.]

# **ARTICLE 8. INFILTRATION / INFLOW CONTROL PROGRAM**

#### §800. Introduction

The separate sanitary sewers within the District's service area are designed and intended to receive and convey only domestic and industrial wastewaters together with a limited amount of groundwater infiltration. Stormwater runoff and excessive groundwater infiltration, however, have in many cases been entering and overloading sanitary sewers through deficiencies in the sewer systems such as open pipe joints, cracked or broken pipes, leaking manholes, and illegal connections (i.e., direct or indirect stormwater/groundwater connections to separate sanitary sewers). Sewer overloading arising from such deficiencies may cause health hazards, financial losses, and inconvenience to area residents. These detrimental conditions occur as a consequence of water pollution from treatment plant bypasses and sewage overflows into streams, and also as a result of backups of **sewage** into **buildings** and onto streets and yards. Excessive extraneous clear water flows also result in additional sewage treatment costs to the public. Since the enactment of the 1985 Sewer Summit Agreement (SSA), many communities have invested in rehabilitation efforts yet the sewer systems still have excessive stormwater inflow and groundwater infiltration (I/I) requiring further reduction. Many communities still need to establish on-going maintenance programs and budgets that continually renew local systems. The Illinois Environmental Protection Agency (IEPA) has imposed a special condition as part of the District's National Pollutant Discharge Elimination System (NPDES) Permits that requires the owners and/or operators of separate sanitary sewer systems (satellite entities) that discharges directly and/or indirectly to the into District's facilities (satellite entities) to implement measures in addition to those required under the SSA if excessive I/I causes or contributes to sanitary sewer overflows (SSOs) and/or basement backups (BBs). In order to address the requirements set forth in the NPDES Permits and other federal, state and local regulations, it is the intent of this Article to set forth a regionally applied Infiltration/Inflow Control Program (Program) for the rehabilitation and correction of sanitary sewer system deficiencies, and for the continuation of adequate long-term sanitary sewer management and maintenance programs by the satellite entities that are tributary to the District's facilities.

#### § 801. Scope and Goals

- 1. The purpose of this Program is to provide a framework for asset management of separate **sanitary sewer** systems to meet the following goals:
  - A. Maintain infrastructure to prevent sanitary sewer overflows<u>SSOs</u> and basement backups due to sewer surcharging and other adverse sewer system conditions;

- B. Comply with the **District's NPDES** Permits and all other applicable federal, state, and local laws and regulations-; and
- C. Minimize extraneous flows transported to the **District's** facilities due to defective system components or illegal connections.

## § 802. Applicability

1. This Article applies to all **satellite entities** that own and/or operate a **sanitary sewer** system that discharges directly and/or indirectly to the **District's** facilities.

## § 803. General Requirements

- 1. All **satellite entities** shall implement and complete all Short Term Requirements as described in §804 of this **Ordinance** within five (5) years of July 10, 2014, the effective date of this Article or, for **satellite entities** that connect to the **District's** sewer system after the effective date of this Article, five (5) years from the date of connection.- **Satellite entities** that have been notified by the **District** as being in compliance with the Short Term Requirements described in §804 of this **Ordinance** will be subject only to the requirement of the **Long Term Operation and Maintenance (O&M) Program** described in §805 of this **Ordinance**.
- 2. All **satellite entities** shall implement a **Long Term O&M Program** as described in §805 of this **Ordinance**.
- 3. All **satellite entities** shall submit annual reports of their progress and plans relative to their Short Term Requirements and **Long Term O&M Program** to the **District** as described in §806 of this **Ordinance**.
- 4. All **satellite entities** shall comply with the **SSA** and applicable federal, state, and local laws and regulations.
- 5. All **satellite entities** shall prioritize corrective action with the goal of preventing **SSOs**, **BBs** basement backups and system failures.
- 6. All **satellite entities** shall develop an adequate funding mechanism that will ensure program sustainability.

## § 804. Short Term Requirements

- 1. Each **satellite entity** shall complete the following Short Term Requirements:
  - A. Conduct a Sewer System Condition Assessment:

- (1) Conduct a prioritized condition assessment of high risk public sanitary sewer system infrastructure through various inspection and testing methods. –The assessment shall prioritize: (a) areas with SSOs and/or BBsbasement backups; (b) areas upstream of SSOs and BBsbasement backups; (c) sub-basins known to surcharge; (d) areas with excessive wet weather flows and/or excessive lift station pumpage; and (e) areas with system deficiencies that could result in system failure.
- (2) Recent documented condition assessment(s) can be used as credit toward this assessment.
- (3) Utilize inspections to catalog illegal connections in high wet weather areas for disconnection in Private Sector Program.
- B. Conduct Sewer System Rehabilitation:
  - (1) Utilize assessment data to identify rehabilitation needs and begin development of a Capital Improvement Program (CIP) based on severity of condition.
  - (2) Begin addressing high priority deficiencies according to CIP plan within three (3) years.
  - (3) Disconnect direct and indirect cross connections identified during inspections within one year of identification.
  - (4) Repair uncovered or broken service lateral cleanout caps within one year of identification.
- C. Develop and submit to the **District** for approval a Private Sector Program (**PSP**) that addresses disconnection of illegal private inflow sources and removal of infiltration due to private laterals.
- D. Develop and submit to the **District** for approval a **Long Term O&M Program** conforming to §805.3 of this **Ordinance**.
- 2. The **District** will support **satellite entities'** efforts by providing the following:
  - A. The **District** will complete an interceptor capacity allocation analysis to inform communities of built capacity and set maximum allowable flow rates.

- B. The **District** will work with the Council of Government organizations to encourage consolidation of Information Technology platform with secure access to provide **satellite entities** access to Geographic Information System (GIS), Computerized Maintenance and Management System (CMMS) platforms and a customer support system software that tracks reports from the **satellite entities** regarding sewer service.
- C. The **District** will work with the Council of Government organizations to encourage cross-community cleaning, inspection and repair contracts that offer an economy of scale to **satellite entities**.
- D. The **District** will seek unit pricing for flow monitoring and look into providing software tracking of flow information to interested communities.
- E. The **District** will continue meeting with the Advisory Technical Panel (ATP) to provide templates and guidance documents for this program.

## § 805. Long Term O&M Program

- 1. Under this Program the **satellite entities** will develop a comprehensive operation and **maintenance** program to prevent **SSOs** and **BBs**-basement backups by removing I/I sources, addressing deficiencies of their **sanitary sewer** system, maintaining and restoring system capacity, and preventing system failures. This plan will include an adequate funding mechanism for the program.
- 2. Each **satellite entity** shall implement the **Long Term O&M Program** and **PSP** developed and approved under §804 of this **Ordinance**.
- 3. The **Long Term O&M Program** must include the following elements:
  - A. Sewer System Management: Adequate and trained/qualified staff will be provided to implement all aspects of the Long Term O&M Program. Staff will be periodically trained for safety, sewer inspection, maintenance and rehabilitation work. Records of all work completed under the Long Term O&M Program will be maintained.
  - B. Sewer System Map: The sewer system map will be maintained and updated on an annual basis.
  - C. Sewer System Inspection: A continuous inspection program will be implemented to assess the condition of the system, identify I/I sources, and keep the system map current. Results of the inspections will be utilized to prioritize system **maintenance** and rehabilitation work.

- D. Sewer System **Maintenance**: A continuous **maintenance** program will include sewer cleaning and other preventive **maintenance** work required as a result of the inspection program. The **maintenance** work performed will maintain system capacity.
- E. Sewer System Rehabilitation: A continuous rehabilitation program will correct system defects and deficiencies found as a result of the inspection program. The rehabilitation work performed will address the removal of I/I sources, ensure system integrity, and restore system capacity.
- F. Sewer System Capacity Evaluation: Periodic evaluations will be made to determine if adequate capacity exists within the system and identify areas of inadequate capacity.
- G. Material and Equipment: Adequate and proper material and equipment will be provided to implement all aspects of the **Long Term O&M Program**. The materials will be periodically inspected to assure that an adequate supply is available and in a working condition.
- H. A CIP will be developed and updated as additional deficiencies are identified under the inspection program. The CIP will detail a plan and schedule to address all long term corrective work.
- I. The **PSP**, which addresses disconnection of illegal private inflow sources and removal of infiltration due to private laterals.
- J. A plan for funding all aspects of the **Long Term O&M Program** and the **PSP** will be provided.
- 4. Each **satellite entity** shall consult the Technical Guidance Manual for additional details regarding the **Long Term O&M Program** requirements.

## § 806. Annual Reporting

1. All **satellite entities** shall submit to the **District** Annual Reports of their progress and plans relative to their Short Term Requirements and **Long Term O&M Program**. Annual Reports must be submitted regardless of the degree of progress made during the reporting period. Among other uses, the **District** will utilize the Annual Reports to prepare and distribute an annual status report regarding progress made by the **satellite entities** on their I/I identification and removal efforts.

- During the first five (5) years after the effective date of this Article, or during the first five (5) years after the date of connection for satellite entities that connect to the District's sewer system after the effective date of this Article, satellite entities must demonstrate the following:
  - A. Completion of their Short Term Requirements described in §804.1.A and §804.1.B of this **Ordinance**.
  - B. Development of their **PSP** described in §804.1.C of this **Ordinance**.
  - C. Development of their Long Term O&M Program described in §804.1.D of this Ordinance.
- 3. Satellite Entities shall demonstrate that they are implementing their PSP and Long Term O&M Program by summarizing the following items on Annual Report forms provided by the District. :
  - A. Public and private sector **SSOs** and **BBs**basement backups.
  - B. Sanitary sewer system inspection, maintenance and rehabilitation activities.
  - C. All completed rehabilitation **projects**.
  - D. All completed CIP work.

## §807. Non-Compliance

- 1. Any **satellite entity** may be found to be in non-compliance with this Article for the following reasons:
  - A. Failure to demonstrate adequate annual progress toward implementing and completing the Short Term Requirements described in §804 of this **Ordinance** within five (5) years of the effective date of this Article or, for **satellite entities** that connect to the **District's** sewer system after the effective date of this Article, within five (5) years from the date of connection.
  - B. Failure to demonstrate adequate implementation of the approved Long Term
     O&M Program as described in §805 of this Ordinance.
  - C. Failure to demonstrate adequate implementation of the approved **PSP** described in §804.1.C of this **Ordinance**.
  - D. Failure to submit an Annual Report or submission of an Annual Report that does not meet the requirements of §806 of this **Ordinance**.

E. Failure to otherwise comply with any provision of this Article.

## § 808. Administrative Proceedings: Notice of Non-Compliance

- 1. Whenever it shall appear to the **Director of Engineering** that non-compliance with a provision of this Article exists, the **Director of Engineering** shall, as soon as practical, issue a written Notice of Non-Compliance (**NONC**) to the **satellite entity** responsible for the apparent non-compliance. The **NONC** shall advise the **satellite entity** of the nature of the non-compliance and shall require the **satellite entity** to investigate the alleged non-compliance, determine remediation measures, and develop a schedule to correct the non-compliance. The **NONC** may be sent via Certified Mail, Return Receipt Requested, or may be served personally by a representative of the **District** to the **satellite entity**, or its representative.
- 2. The **Director of Engineering** may request a conciliation meeting concurrent with the issuance of a **NONC** for the purpose of investigating the **NONC** and for establishing a compliance schedule. In the event a conciliation meeting is not requested by the **Director of Engineering**, the **satellite entity** may request a conciliation meeting within seven (7) calendar days of receipt of a **NONC**. The **Director of Engineering** shall use his or her best efforts to convene the conciliation meeting within forty-five (45) calendar days of issuance of the **NONC**. During conciliation proceedings, the **satellite entity** may be required to furnish the **District** with such information as is reasonably necessary to demonstrate compliance with this Article. The **Director of Engineering** may continue the conciliation meeting from time to time as deemed necessary to further compliance with this Article.
- 3. A satellite entity engaging in conciliation proceedings with respect to a NONC shall submit a compliance report and schedule to the Director of Engineering within sixty (60) calendar days after the conciliation meeting, or upon such further date as determined appropriate by the Director of Engineering. In the event that no conciliation meeting is held, the satellite entity shall submit the compliance report and schedule within sixty (60) calendar days after the receipt of the NONC.
- 4. The **compliance report and schedule** shall establish a final compliance date, representing a date certain upon which all conditions contained in the **NONC** are remedied. The **compliance report and schedule** shall be executed by the **satellite entity** or its authorized representative and shall be certified as to accuracy and completeness.
- 5. Within twenty-one (21) calendar days after receipt of the **compliance report and schedule**, the **Director of Engineering** shall accept the **compliance report and schedule** as filed or shall request such further amendments to the **compliance report and schedule** as deemed necessary to insure compliance with the requirements of this Article.

- 6. No later than twenty-one (21) calendar days after the final compliance date, the **Director** of Engineering shall review the compliance status of the satellite entity and shall advise the satellite entity in writing whether the satellite entity has adequately remedied the condition(s) contained in the **NONC**.
- 7. If it appears to the **Director of Engineering** that the **satellite entity** subject to a **NONC** has failed to respond within forty fivesixty (4560) calendar days after service, or has failed to submit a **compliance report and schedule** acceptable to the **Director of Engineering**, or has failed to achieve compliance on or before the final compliance date, the **Director of Engineering** may at his or her discretion either issue an amendment to the **NONC** or make a Recommendation for Show Cause to the **Executive Director**. The issuance of a Recommendation for Show Cause may trigger a loss of eligibility for the **satellite entity** to receive **District**-sponsored funding assistance.

#### § 809. Administrative Proceedings: Show Cause before the Board of Commissioners

- 1. Upon recommendation of the **Director of Engineering** as set forth in §808.7 of this **Ordinance**, the **Executive Director** may order the **satellite entity** to appear before the **Board of Commissioners** or its duly designated representative and show cause why the **satellite entity** should not be found in non-compliance of this Article.
- 2. The **Board of Commissioners** shall promulgate procedural rules governing administrative proceedings pursuant to this Article.

#### § 810. Notice of Show Cause

1. Notice to the **satellite entity** shall specify the date, time and location of a hearing to be held by the **Board of Commissioners** or its designee. The notice of the hearing shall be served personally or by registered or certified mail at least ten (10) working days before said hearing.

# § 811. Show Cause Hearing and Imposition of Penalties by the Board of Commissioners

- 1. The **Board of Commissioners** or its designee may conduct a Show Cause hearing.
- 2. The **Board of Commissioners** shall establish a panel of independent hearing officers, from which a designee must be selected, to conduct all hearings not presided over by the **Board of Commissioners**. All hearing officers shall be attorneys licensed to practice law in the State of Illinois.

- 3. All hearings shall be on the record and any testimony taken at a hearing shall be under oath and recorded stenographically. The transcripts so recorded must be made available to any member of the public or to the **satellite entity** or party to such hearing upon payment of the usual charges for transcripts. At the hearing, the hearing officer may issue in the name of the **Board of Commissioners** notices of hearing requesting the attendance and testimony of witnesses and the production of evidence relevant to any matter involved in the hearing.
- 4. The **Board of Commissioners**, or the hearing officer, shall conduct a full and impartial hearing on the record, with an opportunity for the presentation of evidence and cross-examination of the witnesses.
- 5. For hearings conducted by a hearing officer, after all evidence has been presented, the hearing officer shall issue a report based upon the preponderance of the evidence in the record, which includes findings of fact, conclusions of law, an order, and, if non-compliance is proved, recommended penalties as detailed under §811.8 of this **Ordinance**. The Report shall be transmitted to the **Board of Commissioners**, along with a complete record of the hearing if so requested by the hearing officer or the **Board of Commissioners**.
- 6. The **Board of Commissioners** shall either approve or reject the report. If the report is rejected, the **Board of Commissioners** shall remand the matter to the hearing officer for further proceedings. If the report is accepted by the **Board of Commissioners**, it shall constitute the final order of the **Board of Commissioners**.
- 7. The final determination regarding the imposition of penalties rests within the sole discretion of the **Board of Commissioners**.
- 8. Penalties may be assessed as follows:
  - A. Loss of eligibility for <u>the satellite entity</u> to <u>receive District-sponsored</u> funding assistance that can be provided by the District for the development and implementation of the Program as required under this Article;
  - B. Loss of status as an Authorized Municipality as described in this Ordinance;
  - C. Reporting of the **satellite entity's** non-compliance to the **IEPA** and/or **USEPA**; and
  - D. The denial of a **watershed management permit** for **qualified sewer** construction as described in Article 7 of this **Ordinance**.

#### § 812. Legal and Equitable Relief

1. The **General Counsel** of the **District** shall take such action deemed necessary to compel compliance with the provisions of this Article.

2. In the enforcement of this Article, the **District** shall have the authority to institute, or cause to be instituted, any and all actions, legal or equitable, including appeals, which are required for the enforcement of this Article without first exhausting the administrative remedies set forth herein.

#### § 813. Injunctive Relief

1. In addition to the penalties provided in <u>Article 8</u> of this **Ordinance**, whenever a **satellite entity** violates any provision of this Article or fails to comply with any order of the **Board of Commissioners**, the **District**, acting through the **Executive Director**, may apply to the Circuit Court of **Cook County**, or other Court having jurisdiction, for the issuance of an injunction restraining the **satellite entity** from violating or further violating this Article or failing to comply with a Board Order.

#### §814. Judicial Review

1. The Administrative Review Act of the State of Illinois and the rules adopted under such act, shall govern all proceedings for judicial review of final orders of the **Board of Commissioners** issued under this section.

# **ARTICLE 9. MAINTENANCE**

#### § 900. General Maintenance Requirements

- 1. A maintenance plan shall be required under a Watershed Management Permit to provide for the perpetual maintenance of all of the following systems as required by §302.2.G of this Ordinance:
  - A. Erosion and sediment control practices;
  - B. Stormwater detention facilities;
  - C. Stormwater collection facilities including both major and minor stormwater systems;
  - D. Volume control practices;
  - E. Native planting conservation areas;
  - F. **Qualified sewer** construction including service on grease basins, triple basins, and private pre-treatment facilities;
  - G. Wetland mitigation; and
  - H. **Riparian environment** mitigation.
- 2. The **maintenance** plan provisions shall describe inspection, **maintenance**, and monitoring activities that occur after the construction phase and continue into perpetuity.
- 3. Guidance on inspection, **maintenance**, and monitoring is provided in the **TGM**.
- 4. Maintenance is the responsibility of the co-permittee and permittee of the developmentWatershed Management Permit. The co-permittee and permitteeapplicant may delegate maintenance responsibility to an entity acceptable to the permittee; however, ultimate responsibility for maintenance of the facilities listed under §900.1 of this Ordinance, lies with the permittee.
- 5. Any amendment to the **maintenance** plan shall be submitted to and approved by the **District's Director of Engineering**.

# § 901. Permitted Facility Operation and Maintenance

- Constructed facilities must be permanently operated and maintained by the permittee and co-permitteeapplicant in accordance with the issued Watershed Management Permit and special conditions.
- 2. Permitted facilities shall not be modified, extended, replaced, eliminated or abandoned without written permission from the **District's Director of Engineering**.
- 3. It shall be the duty and responsibility of every permittee applicant to whom a Watershed Management Permit has been issued for the construction and operation of any facility or sewer connection under this Ordinance to keep said facility or sewer connection in a proper state of repair and maintenance after same has been completed and placed in operation.
- 4. No permits shall be issued for the construction, extension, operation and maintenance of private sewage treatment plants, oxidation ponds or other treatment facilities unless accompanied by a bond with sufficient surety for proper construction, extension, operation and maintenance of any such treatment plant, oxidation pond, or other sewage treatment facility located within the corporate boundaries of the District. The bond shall conform to all of the following requirements:
  - A. The bond shall terminate upon connection of said **sewage** treatment plant, oxidation pond, or other **sewage** treatment facility to an intercepting sewer, or treatment plant of the **District**;
  - B. The bond shall be a condition for issuing a Watershed Management Permit;
  - C. The co-permittee shall provide any additional security required by the Director of Engineering for the life of the permit, to guarantee full and complete performance, including the execution of any and all documents that may be required in support thereof;
  - D. The form and legality of the bond must be approved by the Law Department of the **District**; and
  - E. The engineering details of the bond must be approved by the **Director of** Engineering.

## § 902. Maintenance Requirements for Stormwater Projects With No Permittee

1. For stormwater projects located within unincorporated areas, which do not have an assigned permittee, as outlined in §300.3.B(2) of this Ordinance, constructed stormwater facilities (volume control practices and detention facilities) must be permanently operated and maintained by the co-permittee in accordance with the issued Watershed Management Permit and special conditions.

- 2. **Stormwater facilities** shall not be modified, extended, replaced, eliminated or abandoned without written permission from the **District's Director of Engineering**.
- 3. The **co-permittee** shall ensure inspections occur on a regular basis, and adequate funding is allocated for proper operation and **maintenance** responsibilities. An estimate of O&M costs shall be submitted with the **maintenance** plan, and the **co-permittee** shall demonstrate an adequate funding mechanism is in place to cover future expenditures, as adjusted for inflation over time. The above documents shall be recorded with **Cook County**.

[This page is intentionally blank.]

# **ARTICLE 10. INSPECTIONS**

#### §1000. General

- 1. The **District** may periodically inspect any **development** or **qualified** sewer construction<u>project</u> under the **District's** scope of regulation as outlined in §200 of this **Ordinance**.
- The District may periodically inspect any development or qualified sewer constructionproject requiring a Watershed Management Permit as outlined in §201 of this Ordinance.
- 3. An **authorized municipality** shall periodically inspect any **development** in its jurisdiction requiring a **Watershed Management Permit** as outlined in §201.1 of this **Ordinance**.
- 4. Inspections shall verify compliance with this **Ordinance** and issued **Watershed Management Permits**. Typical inspections may occur on the following milestones:
  - A. After mobilization and installation of initial **erosion** and **sediment control practices**, prior to any soil disturbance;
  - B. During excavation for the constructioninstallation of qualified sewer construction, major stormwater systems and detention stormwater facilities;
  - C. Completion of the **development** or **qualified sewer-**construction.
- 5. The **District** may enter upon any **development**-**project** subject to this **Ordinance** to conduct inspections as outlined in §205.1 of this **Ordinance**.

#### § 1001. Inspection Requirements to be Met by Development

- 1. Prior to commencement of construction under a **Watershed Management Permit**, the **co-permittee** shall give, or cause to be given, to the **District** or relevant **authorized municipality**, an advance notice of at least two (2) working days of the milestones described in §1000.4 of this **Ordinance**.
- 2. All construction shall be in accordance with the plans and specifications made part of a **Watershed Management Permit**. The **Watershed Management Permit** together with a set of the plans and specifications for the **project** shall be kept on the job site at all times during construction, until final inspection and approval by the **District** or relevant **authorized municipality**.

- 3. All construction shall be inspected and approved by a **Professional Engineer** acting on behalf of the **permittee** or the **owner** of the **project**, or by the duly authorized representative of the **Professional Engineer**.
- 4. No sewer-trenches related to qualified sewer or major stormwater systems shall be backfilled except as authorized by the inspection engineer and the District Inspector after having inspected and approved the sewer installation.
- 5. No underground **stormwater facilities** shall be backfilled except as authorized by the inspection engineer and the **District** Inspector after having inspected and approved the installation.
- 5.6. Construction records may be inspected at any time during the **project** to demonstrate ongoing compliance with this **Ordinance** and any issued **Watershed Management Permits**. Such records may include, but are not limited to:
  - A. The **stormwater** pollution prevention plan with associated inspection reports;
  - B. A copy of the latest revised construction drawings;
  - C. The **project** construction schedule;
  - D. **Project** construction photography; and
  - E. Copies of other federal, state, and local permits.
- **6.7.** Where construction is performed without advance notice to the **District** or relevant **authorized municipality**, as required in §1001.1 of this **Ordinance**, the **District** or relevant **authorized municipality** will assume that the construction does not comply with the applicable **Ordinance** requirements. Any portion of the construction performed without the requisite advance notice shall be exposed by the **owner**, at his expense, in at least one location between every two manholes, two terminal points or as directed by the **District** for visual inspection by the **District** to insure compliance with applicable requirements as to materials and workmanship.

# § 1002. Special Requirements for Qualified Sewer Construction

- 1. In addition to the inspection requirements of §1001 of this **Ordinance**, the requirements of this section shall apply to **qualified sewer** construction.
- 2. Testing: All sewers constructed under the **Watershed Management Permit** issued by the **District** shall be subject to inspection, testing and approval by the **District** to insure compliance with the **Ordinance**. All testing shall be made, or caused to be made, by the

**permittee** or **co-permittee** at no cost to the **District** and in the presence of the **District** inspector or representative.

3. Backfilling: No sewer trenches shall be backfilled except as authorized by the **District** inspector after having inspected and approved the sewer installation. The inspector shall signify his approval and authorization for backfilling on the inspection report. The inspection report shall be on the job site at all times, and shall bear the signature of the **co-permittee's** engineer, identifying those portions of the sewer inspected and approved by him. The inspection report shall be made available to the **District** for the inspector's review.

## § 1003. Request for Final Inspection

- 1. Prior toUpon substantial completion of construction, the co-permitteeapplicant shall submit to the District a properly executed Request for Final Inspection (RFI) and approval on the form prescribed by the District.
- 2. The **co-permittee** shall provide Upon receipt of the RFI, the **District** shall schedule the final inspection with the **applicant** inspector an advance notice of at least two (2) working days prior to final inspection.
- 3. No <u>qualified</u> sewer shall be put in service until it has been approved by the **District**, and until all facilities (excluding landscaping) required as conditions of the **Watershed Management Permit** are satisfactorily constructed and completed.
- Refer to the TGM for further details regarding the administration of the request for final inspection.
- 5.<u>4</u>. Record Drawings. Prior to final inspection and approval by the **District**, t<u>T</u>he **copermitteeapplicant** shall furnish or cause to be furnished to the **District**, a set of **record drawings**, as described in §306 of this **Ordinance**, which shall be approved by the **District** prior to final inspection and approval.
- 6.5. Recordation. Prior to final inspection and approval, the co-permitteeapplicant shall provide a copy of the recorded documents, per requirements described in §307 of this Ordinance. In the event the co-permittee does not provide a copy of the recorded documents described under §308.9 of this Ordinance, the District may record such document at the cost of the co-permittee.

[This page is intentionally blank.]

# **ARTICLE 11. VARIANCES**

#### §1100. Authority

- Only the District may grant variances from the requirements of this Ordinance and the District shall do so only in compliance with this Article as set forth herein; an authorized municipality shall not grant variances from the requirements of this Ordinance.
- 2. The **variance** procedure is intended to provide a narrowly circumscribed means by which relief may be granted from the requirements of this **Ordinance**.

#### § 1101. Petition for Variance

- 1. A request for a **variance** shall be filed as a petition by the **co-permittee**<u>applicant</u> and shall be filed with the Clerk of the **District**, at 100 East Erie Street, Chicago, Illinois 60611.
- At the time of filling the petition, the co-permitteeapplicant shall pay a variance filing fee, as indicated. The District permit fees, including variance filing fees, are contained in Appendix F of this Ordinance.
- 3. <u>All A variance petitions shall, at a minimum</u>, contain the following information including, but not limited to:
  - A. The **co-permittee's** applicant's notarized signature on the petition;
  - B. A letter of no objection to the **variance** request from the **permittee** or, if the **development\_project** is located in an unincorporated area, from the appropriate unit of local government, which shall, at a minimum, contain the following:<del>;</del>
    - (1) Certification from the local **NFIP** administrator that the **project** complies with the local **NFIP** ordinance or has obtained a variance from the local ordinance;
    - (2) Certification that the local **NFIP** administrator has advised the **applicant** regarding any impact the proposed **variance** may have on **NFIP** insurance premiums or eligibility; and
    - (1)(3) Certification that the **permittee** has no objection to the **variance** request.
  - B.C. The names and addresses of all professional consultants advising the copermitteeowner regarding the petitionproject;
  - C.D. The address(es), plat of survey, and legal description of the <u>site upon which the</u> **siteproject** is or will be located;

- **D.E.** The names and address(es) of all **owners** of record <u>of any **property holding**</u> within two-hundred fifty (250) feet of the <u>site where the **siteproject** is or will be located</u>;
- E.F. A detailed statement of the <u>The</u>-specific feature(s) or <u>characteristic(s)</u> of the proposed <u>development project</u> or proposed <u>project</u> that requires a <u>variance</u> and prevent it from complying with this <u>Ordinance</u>;
- F.G. The specific provision(s) of this Ordinance from which a variance is being requested, and the precise variation being sought, and a detailed statement of any alternative or less extensive variance, if any, that would also allow the project to be permitted and completed; and
- G. A detailed statement of the characteristics of the **development** that prevent it from complying with this **Ordinance**;
- H. A detailed statement of the minimum variance from the provisions of this Ordinance that would be necessary to permit the proposed construction or development; and
- **H**. A detailed statement describing how the requested **variance** satisfies each of the criterion provided in §1103.1 of this **Ordinance**.

### § 1102. Co-Permittee's Notice of Petition

- Within seven (7) calendar days after the petition for variance is filed with the Clerk of the District, the co-permitteeapplicant shall publish at least one notice of such-the petition in a newspaper that is published in Cook County with a general circulation in the vicinity of the site of the proposed development-project for which a variance is requested.
- 2. Within seven (7) calendar days after the petition for variance is filed with the Clerk of the District, the co-permitteeapplicant shall mail notice via certified mail, return receipt requested, of such petition to all owners of record of any property holding located within two-hundred fifty (250) feet of the site of the proposed development-project for which a variance is requested, and to any other persons in the vicinity of the proposed development that the co-permitteeapplicant has knowledge of or believes may potentially be affected by the requested variance.
- 3.<u>1.</u> Within seven (7) calendar days after the petition for **variance** is filed with the Clerk of the **District**, the **District** shall publish such petition for **variance** on its website.
- 4.3. =All notices required by this section shall include the following:

- A. The street address of the **developmentproject**, or if there is no street address, then the legal description and the location with reference to any well-known landmarks, highway, road or intersection;
- B. A description of the requested **variance**;
- C. A statement that any **person** may submit written comments regarding the petition for **variance** to the Clerk of the **District** within twenty-one (21) calendar days after the publication and mailing of notice; the notice shall include mailing information for said comments as follows:

Metropolitan Water Reclamation District of Greater Chicago, Clerk of the District, 100 East Erie Street, Chicago, Illinois 60611;

- A statement that copies of the petition for variance are available upon request from the co-permitteeapplicant;
- E. A statement that any and all documents that concern the petition for **variance**, which are subject to public disclosure, will be made available for inspection by the **co-permitteeapplicant** at a readily accessible location; the notice will include the address where said inspection of documents will take place together with the name and telephone number of the **person** responsible for making the records available for inspection;
- E.F. A statement that rules governing the **variance** hearing process are available on the **District**'s website; and
- F.G. Any additional information considered necessary or proper.
- <u>5.4.</u> Within seven fourteen (714) calendar days after the publication of noticepetition for variance is filed, the co-permitteeapplicant shall submit-file to with the Clerk of the District a certification of publication and shall attach a copy of the published notice.
- 5. Within seven-fourteen (714) calendar days after mailing of notice to owners of record as described in §1102.2 of this Ordinance the petition for variance is filed, the co-permitteeapplicant shall submit-file withto the Clerk of the District a sworn notarized affidavit listing the addresses to which notices were mailed and certifying to the completeness of the list to the best of the co-permittee'sapplicant's knowledge and belief.

- 6. Within No later than seven (7) calendar days after the petition for variance last of the filings required in paragraphs 4 and 5 above is are filed with the Clerk of the District, the District shall publish such the petition for variance and all notices filed on its website. The website shall advise all persons of the opportunity to submit written comments regarding the petition, as described in §1104 of this Ordinance.
- 7. The **District** may deny any petition for **variance** based solely on an **applicant's** failure to file any item(s) required by this section.

#### §1103. Standards

- 1. The **District** may grant a **variance** when it is consistent with the general purpose and intent of this **Ordinance** and when the **development\_project** meets the requirements as specified in §501.1.<u>A-C</u> of this **Ordinance** and <u>the petition demonstrates</u> all of the following conditions:
  - A. Granting the **variance** <u>shall not-neither</u> alter<u>s</u> the essential character of the area involved<del>, including nor alters</del> existing stream uses;
  - B. Failure to grant the variance would create an exceptional unreasonable hardship on the co-permitteeapplicant; economic hardship of the co-permitteeapplicant alone shall not constitute exceptional unreasonable hardship;
  - C. The <u>relief requested</u><u>variance to be granted</u> is the minimum necessary and there are no <u>other</u> means <del>other than the requested variance</del> by which the alleged hardship can be avoided or remedied to a degree sufficient to permit the reasonable continuation of the <u>developmentproject</u>;
  - D. The **co-permittee'sapplicant's** circumstances are unique, not self-imposed, and do not represent a general condition or problem;
  - E. The **development** <u>project</u> is <u>exceptional</u> <u>unique</u> when compared to other **developments** <u>projects</u> that have met the provisions of this **Ordinance**;
  - F. A **development** proposed within a **flood protection area** <u>is unable to could not</u> be constructed if it were located outside the **flood protection area**; <u>and</u>
  - G. The **co permittee**'s circumstances are not self imposed; and
  - H.<u>G.</u> Granting the **variance** shall not result in any of the following:
    - Increase in the regulatory floodplain elevation, unless a CLOMR is issued by FEMA;

- (2) Additional threats to public safety;
- (3) Extraordinary public expense;
- (4) Nuisances, fraud, or victimization of the public; or
- (5) Conflict with existing laws or ordinances.
- 2. The District shall not grant variances for any <u>development\_project</u> that is within a regulatory floodway, <u>Corps jJ</u>urisdictional <u>wW</u>etland, or Jurisdictional Waters of the U.S. unless such variance meets or exceeds federal and/or state required minimum standards for <u>development</u> in such areas. The <u>co-permitteeapplicant</u> shall be responsible for obtaining all applicable federal and/or state permits before any such variance is granted.
- 3. The **District** shall not grant **variances** that would violate the minimum standards for **floodplain** management established by the **OWR** and the requirements of **FEMA** for participation in the **NFIP**.

# § 1104. Submission of Written Comments

- Any person may submit written comments regarding the petition for variance to tThe Clerk of the District will accept written comments on a petition for variance submitted by any person within up to twenty-one (21) calendar days after the date the District published notice of the petition for variance on its website after the publication and mailing of notice by the co-permittee.
- 2. Written comments should be mailed to: Metropolitan Water Reclamation District of Greater Chicago, Clerk of the District, 100 E. Erie Street, Chicago, Illinois 60611.
- 3. The **District** shall provide all written comments received regarding a petition for **variance** to the **applicant** within seven (7) calendar days of the end of the written comment period as described in §1104.1 of this **Ordinance**.
- **3.4.** The **District** shall take into consideration all written comments received regarding a petition for **variance**.

# § 1105. Determination by the District

1. The **Board of Commissioners** or its designee may conduct a hearing on a petition for variance.

- 2. The Board of Commissioners shall promulgate procedural rules that will govern hearings pursuant to this Article.— All hearings conducted pursuant to this Article will also follow the requirements for show cause hearings as set forth in §1204.2 through §1204.5 of this Ordinance.
- 1.3. After closure of the written comment period specified in §1104 of this Ordinance, the Clerk of the District shall forward to the Director of Engineering:
  - A. The petition for **variance**;
  - B. Copies of all notices filings submitted by the applicant; and
  - C. Copies of all written comments received.
- **2.4**. The **Director of Engineering** shall review the petition for **variance** and prepare a report recommending one of the following actions:
  - A. Granting the petition for variance; or
  - B. Granting the petition for variance with conditions; or
  - C. Denying the petition for **variance**.

The report-must also shall include the items listed under §1104<u>5.3</u> of this Ordinance, and the **Director of Engineering** must forward the report to the **Board of Commissioners** or <u>its designee</u> for consideration.

- 3. Within thirty (30) calendar days after the Board of Commissioners' receipt of the petition for variance, the Board of Commissioners shall review the petition for variance and determine whether the petition for variance shall be heard by the Board of Commissioners itself or by its designee in a variance hearing.
- The Clerk of the District shall promptly notify the co-permittee in writing of the Board of Commissioners' determination regarding who shall hear the petition for variance.
- 5.<u>1.</u> The Board of Commissioners shall promulgate procedural rules that will govern hearings pursuant to this Article. All hearings conducted pursuant to this Article will also follow the requirements for show cause hearings as set forth in §1204.2 through §1204.5 of this Ordinance.
- 6.5. All variance hearings shall be concluded as soon as practicable.
- **7.6.** When a **variance** hearing is conducted by the designee of the **Board of Commissioners**, the designated hearing officer shall submit the following at the conclusion of the hearing:

- A. A written report to the **Board of Commissioners** containing the designated hearing officer's findings with respect to the petition for **variance**, and the basis for those findings; and
- B. A complete record of the variance hearing if requested by either the Board of Commissioners or by the co-permitteeapplicant. If the applicant requests the complete record, the applicant must pay the cost for the preparation of the record at its own expense.
- 7. The **Board of Commissioners** shall either approve or reject the report of the designated hearing officer. If the report is rejected, the **Board of Commissioners** shall remand the matter to the <u>designated</u> hearing officer for further proceedings.–If the report is accepted by the **Board of Commissioners**, it shall constitute the final order of the **Board of Commissioners**.
- 8. <u>The final determination regarding the petition for variance rests within the sole discretion</u> of the **Board of Commissioners**, subject to the provisions of this Article.
- 9. The Clerk of the District shall notify the permittee and co-permitteeapplicant of the determination-final order of the Board of Commissioners by certified mail, return receipt requested within thirty (30) calendar days of the Board of Commissioners' final determinationorder. A denial of a variance request The final order shall specify the requirements and conditions of this Ordinance forming the basis of the denialorder, including any requirements and conditions of this Ordinance that are involved.
- 10. The Clerk of the **District** shall notify all **persons** who submitted written comments of the determination-final order of the **Board of Commissioners** by certified mail, return receipt requested within thirty (30) calendar days of the **Board of Commissioners**' determination.
- 11. The Administrative Review Law of the State of Illinois, and the rules adopted under such law, shall govern all proceedings for judicial review of final orders of the **Board of Commissioners** issued under this <u>s</u>ection.

## § 1106. Conditions

- 1. The **District** may grant a **variance** that differs from the relief requested when supported by the record.
- 2. The **District** may impose specific conditions and limitations on the **development-project** receiving a **variance** as the **District** deems necessary to meet the intent of this **Ordinance**.

3. Whenever a **variance** is authorized with conditions and limitations, the **permittee applicant** and **co-permittee**, if any, shall both file a **notarized**-sworn affidavit with the **District**, indicating acceptance of the conditions and limitations and their agreement to comply therewith.

# **ARTICLE 12. PROHIBITED ACTS, ENFORCEMENT, AND PENALTIES**

#### § 1200. Prohibited Acts

- 1. It shall be unlawful for any **person** to undertake any **development-project** within **Cook County** that requires a **Watershed Management Permit** under this **Ordinance** without first securing a **Watershed Management Permit**.
- 2. It shall be unlawful for any **person** to install **qualified sewer** construction-within the **District**'s corporate limits or service agreement areas that requires a **Watershed Management Permit** under this **Ordinance** without first securing a **Watershed Management Permit**.
- 3. It shall be unlawful for any **person** to fail to maintain systems, in whole or in part, as required:
  - A. Within a Watershed Management Permit; and
  - B. Within the **maintenance** plan of the **Watershed Management Permit** as required in <u>\$900.1Article 3 and Article 9</u> of this **Ordinance**.
- 4. It shall be unlawful for any **person** to violate, disobey, omit, fail to maintain, or refuse to comply with or to resist enforcement of any provision of this **Ordinance** or any condition of a **Watershed Management Permit** required by this **Ordinance**.

#### § 1201. Administrative Proceedings: Notice of Violation

- 1. Whenever it shall appear to the **Director of Engineering** that a violation of a provision of this **Ordinance** exists, the **Director of Engineering** shall, as soon as practical, issue a written Notice of Violation (**NOV**) to the **permittee/co-permittee,** and/or the **person(s)** responsible for the apparent violation (**respondent**). The **NOV** shall advise the **respondent** of the nature of the noncompliance and shall require the **respondent** to investigate the alleged violation, determine remediation measures, and develop a schedule to correct the noncompliance. The **NOV** may be sent via Certified Mail, Return Receipt Requested, or may be served personally by a representative of the **District** at the site, on the **respondent** or its representative.
- 2. Upon receipt of an NOV, the respondent shall cease all actions that are related to or in furtherance of the alleged noncompliant activity until such time as the NOV is finally resolved.

- 2.3. The **Director of Engineering** may request a conciliation meeting concurrent with the issuance of a **NOV** for the purpose of investigating the **NOV** and for establishing a compliance schedule. In the event a conciliation meeting is not requested by the **Director of Engineering**, the **respondent** may request a conciliation meeting within seven (7) calendar days of receipt of a **NOV**. The **Director of Engineering** shall use his/her best efforts to convene the conciliation meeting within forty-five (45) calendar days of issuance of the **NOV**. During conciliation proceedings, the **respondent** may be required to furnish the **District** with such information as is reasonably necessary to demonstrate compliance with the **Ordinance** or with a **Watershed Management Permit** issued thereunder. The **Director of Engineering** may continue the conciliation meeting from time to time as deemed necessary to further compliance with this **Ordinance**.
- A respondent engaging in conciliation proceedings with respect to a **NOV** shall submit a <del>3.</del>4. compliance report and schedule to the Director of Engineering within 30 calendar days after the conciliation meeting, or upon such further date as determined appropriate by the Director of Engineering. In the event no conciliation meeting is held, the respondent shall submit the **compliance report and schedule** within forty-five (45) calendar days after the receipt of the **NOV**. The **compliance report and schedule** shall be executed by the respondent or its authorized representative and shall be certified as to accuracy and completeness by a Professional Engineer. The compliance report and schedule shall include a schedule that establishes a final compliance date, representing a date certain upon which all violations and conditions contained in the **NOV** are remedied. Within twenty-one (21) calendar days after receipt of the compliance report and schedule, the Director of Engineering shall accept the compliance report and schedule as filed or shall request such further amendments to the compliance report and schedule as deemed necessary to insure compliance with the requirements of the Ordinance or Watershed Management Permit.
- 4.5. Representatives of the **District** may, during reasonable hours, enter upon the site of any development\_project subject to a **NOV** for purposes of inspecting the development project that is the subject of the **NOV** and/or for verifying compliance with a compliance report and schedule submitted pursuant to §1201.4 of this Ordinance. Inspections shall be conducted in accordance with the provisions of this Ordinance concerning Right of Access as set forth in §205 of this Ordinance. An inspection fee of \$250.00 shall be charged by the District for eEach onsite inspection made by the District pursuant to this section is subject to the inspection fee indicated in Appendix F of this Ordinance.
- 5.6. No later than twenty-one (21) calendar days after the final compliance date, the **Director** of Engineering shall review the compliance status of the **respondent** and shall advise the **respondent** in writing whether **respondent** has adequately remedied the violation(s) contained in the **NOV**.

- 6. If it appears to the Director of Engineering that a person the respondent subject to a NOV has failed to respond within 30-forty-five (45) calendar days after service, or has failed to submit a compliance report and schedule acceptable to the Director of Engineering, or has failed to achieve compliance on or before the final compliance date, the Director of Engineering may at his discretion either issue an amendment to the NOV or make a Recommendation for Show Cause to the Executive Director.
- Upon receipt of an NOV, the respondent shall cease all actions that are related to or in furtherance of the alleged noncompliant activity until such time as the NOV is finally resolved.

Section	Action	Ву	When
1201.1	Issuance of <b>NOV</b>	Director of Engineering	Apparent violation of <b>Ordinance</b> or <b>Watershed</b> Management Permit.
1201.3	Submission of <b>compliance</b> report and schedule	Respondent	Within 45 calendar days after issuance of <b>NOV</b> .
1201.5	Review of compliance report and schedule	Director of Engineering	Within 21 calendar days after receipt of <b>compliance</b> report and schedule.
1201.6	Issuance of amendment to <b>NOV</b>	Director of Engineering	<ul> <li>Respondent:</li> <li>1) Does not respond <u>30 45</u> calendar days after service,</li> <li>2) Fails to submit an acceptable compliance report and schedule, or</li> <li>3) Fails to achieve compliance on or before the finat compliance date.</li> </ul>
1201.6	Recommendation for Show Cause to <b>Executive</b> <b>Director</b>	Director of Engineering	<ul> <li>Respondent:</li> <li>1) Does not respond 30-45 calendar days after service,</li> <li>2) Fails to submit an acceptable compliance report and schedule, or</li> <li>3) Fails to achieve compliance on or before the finate compliance date.</li> </ul>

#### Table 7 Notice of Violation (NOV)

# § 1202. Administrative Proceedings: Proceedings for Show Cause Before the Board of Commissioners

1. Upon recommendation of the **Director of Engineering** as set forth in §1201.7 of this **Ordinance**, the **Executive Director** may order the **respondent** to appear before the **Board of Commissioners** or its <del>duly designated representative<u>designee</u> and show cause why the **respondent** should not be found in violation of this **Ordinance**.</del>

2. The **Board of Commissioners** shall promulgate procedural rules governing administrative proceedings pursuant to this Article.

#### § 1203. Notice of Show Cause

1. Notice to the **respondent** shall specify the date, time and location of a hearing to be held by the **Board of Commissioners** or its designee. The notice of the hearing shall be served personally or by registered or certified mail at least ten (10) working days before said hearing. In the case of a **municipality** or a corporation, said service shall be upon an officer or agent thereof.

# § 1204. Show Cause Hearing and Imposition of Civil Penalties by <u>the</u>Board of Commissioners

- 1. The **Board of Commissioners** or its designee may conduct a Show Cause hearing.
- 2. The **Board of Commissioners** shall establish a panel of independent hearing officers, from which a designee must be selected, to conduct all hearings not presided over by the **Board of Commissioners**. All hearing officers shall be attorneys licensed to practice law in the State of Illinois who are in good standing.
- 3. All hearings shall be on the record and any testimony taken at a hearing shall be under oath and recorded stenographically. The transcripts so recorded must be made available to any member of the public or to the **respondent** or party to such hearing upon payment of the usual charges for transcripts. At the hearing, the hearing officer may issue in the name of the **Board of Commissioners** notices of hearing requesting the attendance and testimony of witnesses and the production of evidence relevant to any matter involved in the hearing.
- 4. The **Board of Commissioners**, or the hearing officer, its designee shall conduct a full and impartial hearing on the record, with an opportunity for the presentation of evidence and cross-examination of the witnesses.
- 5. For hearings conducted by a hearing officer, after all evidence has been presented, the hearing officer shall issue a report based upon the preponderance of the evidence in the record, which includes findings of fact, conclusions of law, an order, and, if violations are proved, recommended penalties as detailed under §1204.8 of this **Ordinance**.—\_\_\_The Report shall be transmitted to the **Board of Commissioners**, along with a complete record of the hearing if so requested by the hearing officer or the **Board of Commissioners**.

- 6. The **Board of Commissioners** shall either approve or reject the report. If the report is rejected, the **Board of Commissioners** shall remand the matter to the hearing officer for further proceedings. If the report is accepted by the **Board of Commissioners**, it shall constitute the final order of the **Board of Commissioners**.
- 7. The final determination regarding the imposition of penalties, and the amount thereof, rests within the sole discretion of the **Board of Commissioners**.
- 8. Penalties and costs shall be assessed as follows:
  - A. Civil penalties shall be assessed at the level of not less than \$100.00 nor and no more than \$1,000.00 per day of for each violation; each day's continuation of such violation or failure to abide by the terms of this Ordinance is a separate and distinct offense;
  - B. An inspection fee, as listed in Appendix F of this Ordinance, of \$250.00 shall be assessed by the District for each onsite inspection made by the District to ascertain or confirm compliance by a violator-respondent hereunder with the construction, operation, and maintenance provisions of this Ordinance or with a permit issued pursuant to this Ordinance; such inspection(s) shall be made when requested by the permittee/co-permitteerespondent, when required by the compliance schedule agreed upon in conciliation proceedings, or if no such request(s) is(are) made, then upon the compliance date established by an order of the Board of Commissioners hearing officer and thereafter as circumstances may reasonably require; and
  - C. After a hearing on an alleged violation the hearing officer or **Board of Commissioners** may, in addition to any other penalties imposed, order any **person** found to have committed a violation to reimburse the **District** for the costs of the hearing, including any expenses incurred for the inspection, sampling, analysis, document preparation, administrative costs, court reporter, and attorney fees.
- 9. All penalties specified by the **District** shall be paid within thirty (30) days after the party on whom it is imposed receives a written copy of the order of the **Board of Commissioners**, unless the **person** to whom the order is issued seeks judicial review of the order, and obtains a stay of the decision from the <u>Ceircuit eCourt of Cook County or other court having jurisdiction</u> in accordance with the Administrative Review <u>ActLaw of the State of Illinois</u>.
- 10. All unpaid penalties shall be considered in arrears thirty (30) days after the date of the order.

11. The Administrative Review Act-Law of the State of Illinois, and the rules adopted under such actlaw, shall govern all proceedings for judicial review of final orders of the **Board of Commissioners** issued under this section.

#### § 1205. Revocation of Watershed Management Permits

1. In addition to the provisions for administrative and legal proceedings contained in this <u>Article 12</u> of this **Ordinance**, whenever the **Executive Director** determines that a **person** to whom a **Watershed Management Permit** has been issued has <del>wholly</del> failed to remedy the violations stated in a **NOV** issued pursuant to this **Ordinance**; or whenever a **person** has failed to comply with an order of the **Board of Commissioners** issued pursuant to this **Ordinance**; or has failed to comply with a substantive order of a court entered in litigation initiated by the **District**, the Office of the State's Attorney or the United States Attorney, against such **person** for noncompliance with this **Ordinance**; or has failed to promptly pay all civil penalties, inspection fees, or other costs assessed against such **person** in any action taken by the **District**, the **Executive Director** may order such **person** to show cause before the **Board of Commissioners** why the **Watershed Management Permit** should not be revoked, except in circumstances where a properly filed appeal is pending.

#### § 1206. Stop-Work Order

- 1. The **District**, upon the **Director of Engineering**'s determination, as set forth herein, is authorized to issue an order requiring the suspension of construction of a development project that is subject to this **Ordinance**.
- 2. A stop-work order shall:
  - A. Be in writing;
  - B. Indicate the reason for its issuance; and
  - C. Order the action, if any, necessary to resolve the circumstances requiring the stopwork order.
- 3. One copy of the stop-work order shall be posted on the property in a conspicuous location and one copy shall be delivered by Registered Mail, Return Receipt Requested, or personal delivery to the **permittee/co-permittee**respondent, and/or to the property **owner** or his/her agent.
- 4. The stop-work order shall state the conditions under which the construction of the subject **development-project** may be resumed.
- 5. The **District** shall issue a stop-work order if the **Director of Engineering** determines that:

- A. **Development**-<u>The project</u> is proceeding in a manner which creates imminent hazard of severe harm to **persons**, property, or the environment on or off the site;
- B. **Development**<u>The project</u> is occurring in violation of a requirement of this **Ordinance**, or of a **Watershed Management Permit**, and the **District** has determined it is necessary to halt ongoing **development** activity to avoid continuing or additional violations and where significant costs and effort would be incurred should the offending **development** activity be allowed to continue; or
- C. **Development**-<u>The project</u> for which a Watershed Management Permit is required is proceeding without issuance of a Watershed Management Permit.–\_In such an instance, the stop-work order shall state that the order terminates when the required Watershed Management Permit is properly obtained.
- 6. Any **permittee / co-permittee**, and/or property **ownerapplicant** aggrieved by the issuance of a stop-work order may appeal the stop-work order as outlined in <u>Article 13</u> of this **Ordinance**.

#### § 1207. Additional Remedies for Flood Protection Areas

- Upon the unauthorized excavation, filling, or modification of a flood protection area by any person, the District may petition the circuit court for an order to restore the parcel site to its prior condition in order to lessen or avoid the imminent threat to public health, safety, or welfare, or damage to property or the environment resulting from the accumulation of runoff of stormwater or floodwater, or loss of beneficial function.
- 2. When, after a diligent search, the identity or whereabouts of the **owner**(s) of any such parcel(s)sites, including lien holders of record, are not ascertainable, notice mailed to the person in whose name the real estate was last assessed for taxes, constitutes sufficient notice.
- 3. The reasonable costs of restoration of the flood protection area that are incurred by the District shall be recoverable from the owner of such <u>real-estatesite</u> in a civil action, together with court costs and other expenses of litigation.

#### § 1208. Legal and Equitable Relief

1. The General Counsel of the District shall take such action deemed necessary to enforce collection and payment of all costs and penalties, to restrain violations of, and to compel compliance with the provisions of this Ordinance and with the conditions of any Watershed Management Permit issued hereunder.

2. In the enforcement of this **Ordinance**, the **District** shall have the authority to institute, or cause to be instituted, any and all actions, legal or equitable, including appeals, which are required for the enforcement of this **Ordinance** without first exhausting the administrative remedies set forth herein.

#### § 1209. Injunctive Relief

- 1. In addition to the penalties provided in <u>this Article 12</u> of this **Ordinance**, whenever a **person** violates any provision of this **Ordinance** or fails to comply with any order of the **Board of Commissioners**, the **District**, acting through the **Executive Director**, may apply to the Circuit Court of **Cook County**, or other **G**<u>c</u>ourt having jurisdiction, for the issuance of an injunction restraining the **person** from violating this **Ordinance** or failing to comply with the **Board <u>of Commissioners'</u> <u>o</u><del>O</del></u>rder from making further violations.**
- 2. Notwithstanding any remedies that the **District** may have by statute, common law, or this **Ordinance**, when, in the determination of the **Executive Director**, the construction, operation, **maintenance**, ownership or control of any **development-project** subject to this **Ordinance** presents an imminent danger to the public health, welfare or safety, presents or may present an endangerment to the environment, is in violation of this **Ordinance**, or threatens to interfere with the operation of the sewerage system of a **water reclamation facility** under the jurisdiction of the **District**, the **District**, acting through the **Executive Director**, may apply to the Circuit Court of **Cook County**, or other <u>c</u>-ourt having jurisdiction, for injunctive relief to cease and desist such activities without first exhausting administrative remedies set forth herein.

# ARTICLE 13. APPEALS

#### § 1300. Right to Appeal

- 1. Any **person** subject to this **Ordinance**, or his/her authorized representative, shall have a right to appeal the following to the **Director of Engineering**:
  - A. The denial of a Watershed Management Permit;
  - B. The conditions imposed in a Watershed Management Permit; and
  - C. The issuance of a stop-work order.
- 2. Any **person** contesting any final decision, order, requirement, or determination of the **Director of Engineering** made pursuant to §1300.1 of this **Ordinance** shall have the right to appeal to the **Board of Commissioners**.

## § 1301. Appeals to the Director of Engineering

- 1. All appeals to the **Director of Engineering** shall be made in writing and shall specify the reasons for the appeal. For appeals regarding permit denials or permit conditions, the appeal must be served upon the **Director of Engineering** within 60 calendar days from the date of denial or conditional issuance of a **Watershed Management Permit**. An appeal of the issuance of a stop-work order must be served upon the **Director of Engineering** within 14 calendar days from the date of posting of the stop-work order.
- 2. The **Director of Engineering** will use his/her best efforts to respond in writing to a request for an appeal within 30 calendar days of the receipt of a request from the **appellant** and shall schedule an appeal meeting in the letter responding to the request. In the case of an appeal of the issuance of a stop-work order, the **Director of Engineering** shall use his/her best effort to schedule and conduct an appeal meeting within 30 calendar days of receipt of the request for appeal.
- 3. When a meeting is scheduled by the Director of Engineering, the appellant must submit all information pertinent to the appeal. <u>Unless otherwise agreed to by the Director of Engineering and the appellant, This</u>-information must be submitted to the Director of Engineering at least 14 calendar days prior to the scheduled appeal meeting. In the case of an appeal of the issuance of a stop-work order, the appellant must submit all information pertinent to the appeal contemporaneously with the request for appeal.

- 4. The **Director of Engineering** will conduct an appeal meeting and attempt to resolve any bona fide claims, disputes, or inquiries the **appellant** may have. All determinations made by the **Director of Engineering** shall be in writing and a copy thereof transmitted to the **appellant**. The **Director of Engineering** will use his/her best efforts to transmit these determinations to the **appellant** within 60 calendar days of the appeal meeting. Determinations regarding the appeal of the issuance of a stop-work order shall be transmitted to the **appellant** within 14 days of the appeal meeting.
- 5. Should the **appellant** fail to appear at the scheduled appeal meeting, another appeal meeting will not be scheduled unless the **appellant** requests such a meeting, in writing to the **Director of Engineering**, not later than 30 calendar days after the date of the initially scheduled appeal meeting. A second appeal meeting may be granted at the discretion of the **Director of Engineering** upon a finding of good cause as to why the initial appeal meeting was missed. If a properly filed request for a second appeal meeting under this section is denied by the **Director of Engineering**, the **appellant** may file an appeal to the **Board of Commissioners** for the sole purpose of determining the propriety of the **Director of Engineering's** denial. If the **Board of Commissioners** grant the **appellant**'s request, then the matter shall be remanded for an appeal by the **Director of Engineering** under the provisions of this section.
- 6. Any person who has been issued a Watershed Management Permit, and who appeals a condition contained in that permit, may commence construction of the subject development-project prior to a resolution of the appeal. However, any commencement of construction must comply with all of the terms and conditions of the wWatershed mManagement pPermit as issued to said person, and not otherwise in violation of this Ordinance.
- 7. Any person whose request for a Watershed Management Permit was denied by the District or by an authorized municipality is prohibited from commencing construction of the subject <u>development\_project</u> during the pendency of an appeal. Under no circumstances can construction commence prior to the issuance of a Watershed Management Permit.
- 8. Any **person** who requests an appeal of the issuance of a stop-work order must suspend construction of the subject **development\_project** while the appeal is pending.

#### § 1302. Appeals to the Board of Commissioners

1. In the event that the **appellant** does not concur with the determination of the **Director of Engineering**, the **appellant** may petition the **Board of Commissioners** for a hearing. Any petition requesting a hearing by the **Board of Commissioners** shall be made by the **appellant** within 30 calendar days after receipt of the determination by the **Director of Engineering** pursuant to §1301 of this **Ordinance**.

- 2. ThisAn appellant's petition to the Board of Commissioners for a hearing must be in writing by the appellant and sent filed withto the President of the Board of CommissionersClerk of the District, at 100 East Erie Street, Chicago, Illinois 60611, with a copiesy to the Director of Engineering and the President of the Board of Commissioners. Within 30 calendar days after receipt of this petition, the Director of Engineering will advise the appellant in writing regarding the date on which the Board of Commissioners will consider the petition made by the appellant.
- 3. The **Board of Commissioners** or its designee may conduct a hearing on an **appellant**'s petition to the **Board of Commissioners**.
- 3. The **Board of Commissioners** shall review this petition and determine whether the petition for an appeal shall be heard by the **Board of Commissioners** itself or by its designee.
- 4. The **Board of Commissioners** shall establish a panel of independent hearing officers, from which a designee must be selected, to conduct all hearings not presided over by the **Board of Commissioners**. All hearing officers shall be attorneys licensed to practice law in the State of Illinois who are in good standing.
- The Director of Engineering will promptly notify the appellant in writing of the Board of Commissioners' determination of who shall hear the appeal.
- **6.5.** The **Board of Commissioners** shall not grant an appeal if the **appellant** failed to timely file an appeal with the **Director of Engineering**.
- 6. Within <u>630</u> calendar days after receipt of thisa petition, the <u>Director of</u> <u>EngineeringDistrict wishall advise the appellant in writing regarding the date, time, and</u> <u>location at-on</u> which the <u>Board of Commissioners or its designee will consider the petition</u> <u>made by the appellant.</u>
- 7. When an appeal hearing is conducted by the designee of the Board of Commissioners, the designated hearing officer shall submit a written report of his or her findings to the Board of Commissioners with respect to such appeal. The hearing officer must also submit a complete record of the appeal hearing if requested by the Board of Commissioners, or by the District Director of Engineering or by the appellant. If only the appellant requests the complete record, the appellant must pay the cost for the preparation of the record, at its own expense.
- 8. The **Board of Commissioners** shall either approve or reject the report of the designated hearing officer. If the report is rejected, the **Board of Commissioners** shall remand the matter to the hearing officer for further proceedings. If the report is accepted by the **Board of Commissioners**, it shall constitute the final order of the **Board of Commissioners**.

- 9. The scope of any hearing conducted under this section shall be limited to the issues raised by the **appellant** in the **Director of Engineering's** appeal meeting. Technical information that was not submitted by the **appellant** to the **Director of Engineering** under §1301 of this **Ordinance** shall not be utilized in a hearing before the **Board of Commissioners** or its designee.
- 10. All appeal hearings before the **Board of Commissioners** or the designated hearing officer shall be concluded as soon as practicable.
- 11. Determinations by the **Board of Commissioners** or its designee shall be effective immediately. The **District** shall provide the final decision and order of the **Board of Commissioners** in writing to the **appellant** within 30 calendar days of entry.
- 12. Final decisions of the **Board of Commissioners** <u>under this Article</u> are subject to the <u>Administrative Review Law of the State of Illinois, and that law and the rules adopted</u> <u>under such law, shall govern all proceedings for judicial review of any such</u> <u>ordersAdministrative Review Act</u>.
- 13. Any **person** who requests an appeal to the **Board of Commissioners** under this section must maintain the status quo during the pendency of the appeal and shall not take any action in contravention of the determination of the **Director of Engineering**.
- 14. The **Board of Commissioners** shall promulgate procedural rules governing administrative proceedings pursuant to this Article.

# **ARTICLE 14. ADMINISTRATION**

#### § 1400. Responsibility for Administration

1. The **District** has the authority and responsibility for the administration of this **Ordinance**.

#### § 1401. Role of the District

- 1. The role of the **District** in the administration of this **Ordinance** shall include all of the following:
  - A. Supervise the execution of this **Ordinance**;
  - B. Review and issue Watershed Management Permits;
  - C. Develop and maintain the **TGM**, which will serve as a companion reference to this **Ordinance**;
  - D. Notify Cook County governmental agencies, municipalities, authorized municipalities, FEMA, OWR, Corps, and IEPA of any amendments to this Ordinance;
  - E. Provide inspections to ensure proper compliance with this **Ordinance**;
  - F. Investigate complaints of violations of this **Ordinance**;

G.<u>A.</u>Grant variances;

- H.<u>G.</u>Enforce this **Ordinance**;
- H. GrantHear variances petitions;
- I. Hear appeals;
- J. Advise, consult with, and cooperate with other governmental entities to promote the purposes of this **Ordinance**; and
- K. Supervise **authorized municipalities**.
- 2. The **District** shall timely review **Watershed Management Permit** applications and respond within:
  - A. Fifteen (15) working days of an initial submittal for developments projects not involving flood protection areas;

- B. Thirty (30) working days of an initial submittal for developments projects involving flood protection areas; and
- C. Ten (10) working days of a resubmittal.
- 3. The **District** reserves the right to cancel **Watershed Management Permit** applications in such a case as:
  - A. The **permittee** or **co-permittee**<u>applicant</u> gives notice that the **project** has been cancelled; or
  - B. A resubmittal has not been received by the **District** within ninety (90) days of the **District's** issuance of its review comments. Such permit applications will be considered non-responsive and will be subject to cancellation upon notice by the **District**.
- 4. **Watershed Management Permit** applications that are cancelled by the **District** shall have permit fees refunded as described in §301.4 of this **Ordinance**.

#### § 1402. Role of an Authorized Municipality

- 1. The role of an **authorized municipality** in the administration of this **Ordinance** shall include the following:
  - A. Issue **Watershed Management Permits** for **development** activities listed in §201.1 of this **Ordinance** and within its corporate boundaries in conformance with this **Ordinance**;
  - B. Provide inspections to ensure proper compliance with this **Ordinance**;
  - C. Investigate complaints of violations of the **Ordinance**;
  - D. Advise, consult with, and cooperate with other governmental entities to promote the purposes of this **Ordinance**; and
  - E. Follow its own policies regarding permit cancellation and fee refunds.

#### 2. An **authorized municipality** must:

- A. Have legal authority to:
  - (1) Perform all requirements of an **authorized municipality** under this **Ordinance**; and
  - (2) Adopt this **Ordinance** by reference;

- B. Adopt this **Ordinance**, including all amendments, by reference;
- C. Participate in the regular phase of the **NFIP**;
- D. Have the ability to review and issue **Watershed Management Permits** for **development** activities in separate sewer areas listed in §201.1 of this Ordinance and within its corporate boundaries in conformance with this Ordinance;
- E. Employ or retain by contract, adequate staff for all of the following positions:
  - (1) An enforcement officer;
  - (2) **Professional Engineer(s)**; and
  - (3) Wetland specialist(s);
- F. Timely review **Watershed Management Permit** applications and respond within:
  - Fifteen (15) working days of an initial submittal for projects developments not involving flood protection areas;
  - (2) Thirty (30) working days of an initial submittal for <u>projects developments</u> involving **flood protection areas**; and
  - (3) Ten (10) working days of a resubmittal;
- G. Maintain all of the following records;
  - (1) Watershed Management Permits;
  - (2) **Record drawings**;
  - (3) **Structure** improvement data;
  - (4) Elevation certificates for the **BFE** and **lowest floor**, published by **FEMA**;
  - (5) **Base flood** data and **base flood** maps; and
  - (6) LOMC, LOMR.
- H. Transmit all records specified in §1402.2.G of this **Ordinance** to the **District** upon request;
- I. Issue Watershed Management Permits for development activities listed in §201.1 of this Ordinance within its corporate boundaries in conformance with this Ordinance;

- J. Inspect the construction of all <u>developments projects</u> which require a **Watershed Management Permit** from the **authorized municipality**;
- K. Ensure inspection of all constructed volume control practices occurs on an annual basis;
- L. Notify the **District** promptly for any violation within the **authorized municipality**;
- M. Issue local stop work orders for all violations, when appropriate; and
- N. Establish Watershed Management Permit fees for Watershed Management Permits reviewed and issued by the authorized municipality.
- 3. An **authorized municipality** shall not:
  - A. Issue **Watershed Management Permits** inconsistent with the provisions of this **Ordinance**;
  - B. Issue **Watershed Management Permits** for **development** activities listed in §201.2 of this **Ordinance** without first receiving approval from the **District**;
  - C. Issue Watershed Management Permits for development projects within combined sewer areas or separate sewer areas that are tributary to combined sewers;
  - D. Issue **Watershed Management Permits** for **projects** in which a conflict of interest exists between the **Professional Engineer** employed by the **municipality**, per §1402.2.E, and the **Professional Engineer** that designed the **project**;
  - D.E. Issue variances; or
  - E.F. Hear appeals.

#### § 1403. Procedure for Authorization

- 1. A **municipality** seeking to become an **authorized municipality** shall formally petition the **District** through a letter of intent. The letter of intent shall contain all of the following:
  - A. A statement of intent to adopt this **Ordinance** by reference;
  - B. A legal opinion indicating the **authorized municipality** has legal authority to perform all obligations required by this **Ordinance** including:
    - (1) The regulation of **erosion** and **sediment** control, **stormwater** management, **floodplains**, **isolated wetlands**, and **riparian environments**;

- (2) The ability to conduct inspections;
- (3) The issuance of Watershed Management Permits;
- (4) The enforcement of this **Ordinance**; and
- (5) The ability to enter into an intergovernmental agreement with the **District**;
- C. A verified statement of financial capability to perform and adequately fund the obligations of the **authorized municipality**;
- D. Designation of an **enforcement officer**;
- E. An implementation plan; and
- F. Proposed staffing.
- 2. An intergovernmental agreement between a **municipality** and the **District** shall effectuate the status of a **municipality** as an **authorized municipality**. The intergovernmental agreement shall remain effective unless terminated.

# § 1404. District Oversight of Authorized Municipalities

- 1. The **District** may inspect any **project development**-within an **authorized municipality**.
- 2. The **District** may audit an **authorized municipality** periodically. During an audit, the **District** may:
  - A. Inspect and copy pertinent records kept by an **authorized municipality**;
  - B. Inspect Watershed Management Permits issued by an authorized municipality;
  - C. Meet with staff of an **authorized municipality**;
  - D. Conduct field inspections of **projects** developments permitted by an **authorized municipality**;
  - E. Request and copy financial records of the **authorized municipality**;
  - F. Verify that an **authorized municipality** complies with all requirements listed in §1402.2 of this **Ordinance**; and
  - G. Verify that an **authorized municipality** does not violate any provision listed in §1402.3 of this **Ordinance**.

- 3. The **Director of Engineering** shall promptly notify an **authorized municipality** of any of the following deficiencies:
  - A. Failure to comply with any provision of §1402.2 of this **Ordinance**;
  - B. Violation of any provision of §1402.3 of this **Ordinance**; or
  - C. Breach of the intergovernmental agreement;
- 4. An **authorized municipality** shall remedy any deficiency listed in §1404.3 of this **Ordinance** within thirty (30) calendar days of notice of the deficiency. In cases where a deficiency cannot be remedied within thirty days, the **Director of Engineering** may grant an extension.
- 5. The **Director of Engineering** may either suspend or terminate a **municipality's** status as an **authorized municipality** if the **municipality** fails to remedy a violation in accordance with §100.4 of this **Ordinance**. If a **municipality's** status as an **authorized municipality** is either suspended or terminated, the **municipality** may petition the **Director of Engineering** for reauthorization after all deficiencies are remedied.

# § 1405. Representative Capacity

- 1. Any action to enforce any provision of this **Ordinance** by an elected official, officer, agent, or employee of the **District** shall be taken in the name of and on behalf of the **District** and said elected official, officer, agent, or employee shall not be rendered personally liable.
- 2. Any action to enforce any provision of this **Ordinance** by an elected official, officer, agent, or employee of an **authorized municipality** shall be taken in the name of and on behalf of the **authorized municipality** and said elected official, officer, agent, or employee shall not be rendered personally liable.
- 3. Any action to enforce any provision of this **Ordinance** by an **authorized municipality** shall be taken in the name of and on behalf of the **authorized municipality** and not in the name of and on behalf of the **District**.

This Ordinance as amended shall be in full force and effect May 16, 2019.

Adopted:

Kari K. Steele President of the Board of Commissioners of the Metropolitan Water Reclamation District of Greater Chicago

Approved as to form and legality:

Ellen Avery Head Assistant Attorney

Susan T. Morakalis General Counsel [This page is intentionally blank.]

# **APPENDIX A. DEFINITIONS**

# Interpretation of Terms and Words

The terms and words used in this **Ordinance** shall be interpreted as follows:

- 1. Verbs and phrases in the present tense shall be presumed to include the future tense;
- 2. Parts of speech used in the singular shall be presumed to include the plural, and those used in plural shall be presumed to include the singular;
- 3. The words "shall," "will," and "must" are understood as mandatory, not permissive; and
- 4. All distances shall be measured horizontally unless otherwise stated-; and
- 5. A masculine, feminine or neuter pronoun shall not exclude the other genders.

#### Definitions

Words and terms not defined herein shall be understood by their common dictionary definition.

Within the context of this **Ordinance**, the following words and terms shall be defined as follows (except where otherwise specifically indicated):

# **100-Year Flood Elevation**

The **100**-year flood elevation is highest elevation of the **BFE** or a **project**-specific **100**-year flood elevation.

# **Accessory Structure**

A detached, non-habitable **building** without sanitary facilities that is an accessory to an existing <u>a</u> building and that is less than 750 square feet in area. Accessory structures include, but are not limited, garages and sheds.

# **Actual Release Rate**

The release rate from the **control structure** of a **detention facility** at the 100-year high water <u>elevation</u>.

# Allowable Release Rate

The maximum or actual postdevelopment release rate from a required **detention facility** as specified in §504.3 of this **Ordinance**, which is adjusted by existing **depressional storage** and/or **unrestricted flow** areas on the **site**.

# Appellant

An <u>applicant</u>, <u>permittee</u>, <u>or</u> <u>co-permittee</u> who appeals the **District**'s denial and/or imposition of conditions of a **Watershed Management Permit** or of a **variance** request.

# **Applicant**

The permittee, co-permittee, sole permittee, or their designated Professional Engineer, who submits a Watershed Management Permit application.

# **Appropriate Use**

The only types of **development** within the **regulatory floodway** that are eligible for a **Watershed Management Permit** as specified in §602.27 of this **Ordinance**.

# **Authorized Municipality**

A **Cook County municipality** authorized by the **District** to issue **Watershed Management Permits** within its corporate boundaries.

# **Base Flood**

The **flood** having a one percent probability of being equaled or exceeded in a given year. The **base flood** is also known as the "100-year **flood**."

# Basement

Any area of a **building** having its floor below grade.

# Basement Backup

<u>Basement Backup.</u> Discharge of sanitary wastewater <u>sewage</u> into the lower level of a **building** caused by either a blockage or collapse on the service lateral from the **building** to the public sewer system or by surcharging of the public sector sewer system.

# BFE

**Base Flood E**levation. The height of the **base flood** in relation to the North American Vertical Datum of 1988 that is associated with the **Special Flood Hazard Area** on the effective **FIRM**. The **BFE** shall be determined by the effective Flood Insurance Study (FIS) for a <u>development siteproject</u> at the time of application as determined by the criteria provided in §601.3 and §601.4 of this **Ordinance**.

# **Board of Commissioners**

The nine-member Metropolitan Water Reclamation **District** of Greater Chicago's **Board of Commissioners** who are elected by the public.

# BSC

<u>B</u>iological <u>S</u>tream <u>C</u>haracterization. A program developed by the Illinois Environmental Protection Agency (IEPA) in conjunction with biologists from the Illinois Department of Natural Resources (IDNR) to aid in the classification of streams throughout the **watersheds** of Illinois. The **BSC** utilizes the Alternative Index of Biotic Integrity (AIBI) to classify streams as A, B, C, D, or E. The ratings use fish, macroinvertebrates, crayfish, mussels, and threatened and endangered species information to generate an overall score of biological diversity and integrity in streams.

# BSS

<u>B</u>iologically <u>S</u>ignificant <u>S</u>tream. Streams with a Biological Diversity or Integrity of "A", "B", or "C" according to the latest edition of the <u>"</u>Illinois Department of Natural Resources (NRCS) Office of Resource Conservation: Biological Stream Ratings for Diversity, Integrity, and Significance<u>"</u>.

# Building

A **structure** that is <del>constructed and is</del> enclosed by walls and a roof<del>, including manufactured homes</del>. This term does not include **accessory structures**.

# **Building Envelope**

The delineation between the interior and the exterior environments of a **building** and often depicted as the **building** foundation.

# Bulletin 70 (1989)

Huff, F.A., and J.R. Angel, 1989. "Rainfall Distributions and Hydroclimatic Characteristics of Heavy Rainstorms in Illinois" (Bulletin 70), Illinois State Water Survey.

# Bulletin 70 (2019)

Angel, J.R., and M. Markus, 2019. "Frequency Distributions of Heavy Precipitation in Illinois: Updated Bulletin 70" (Updated Bulletin 70), Illinois State Water Survey.

#### **CCSMP**

The Cook County Stormwater Management Plan adopted by the Metropolitan Water Reclamation District of Greater Chicago Board of Commissioners on February 15, 2007, as amended from time to time.

# CLOMA

<u>C</u>onditional <u>L</u>etter <u>of</u> <u>Map</u> <u>A</u>mendment. A **FEMA** comment letter on a **development** proposed to be located in, and affecting only that portion of, the area of **floodplain** outside the **regulatory floodway** and having no impact on the existing **regulatory floodway** or **BFEs**.

#### CLOMR

<u>C</u>onditional <u>L</u>etter <u>of</u> <u>Map</u> <u>R</u>evision. A letter that indicates that FEMA will revise BFEs, flood insurance rate zones, flood boundaries, or floodways as shown on an effective FIRM after the record drawings are submitted and approved.

# **Co-Permittee**

A **person** applying for a **Watershed Management Permit**, who must be the **owner** of the land specified in the application, the **owner's** representative, or a developer with the **owner's** authorization. In the event, the **co-permittee** is a beneficiary of a land trust that owns the land specified in the application, the **co-permittee** must have power of direction. When the record title holder of the land specified in the application is a land trust, the **person** with power of direction must be the **co-permittee**. [Compare **co-permittee** with **permittee** and **sole permittee**].

# **Combined Sewer**

Sewers <u>A sewer</u> intended for the combined conveyance to convey the combined flow of stormwater runoff and wastewater flowssewage. [Compare combined sewer with sanitary sewer and storm sewer].

# **Combined Sewer Area**

Areas within the **District**'s corporate **boundaries**-limits that have **combined sewers** intended for the to convey the combined conveyance flow of stormwater runoff and wastewater flows<u>sewage</u> to a **District** wastewater storage or treatment facility. The expansion of existing or establishment of a new **combined sewer area** is prohibited. This regulatory limit should be considered the high water mark **of combined sewer area** service limits, and was established in the past to limit further expansion of areas served by **combined sewers**. This area does not represent the actual effective boundaries between the **combined sewer area** and **separate sewer area**sheds. Consult the local sewer system atlas information for that level of detail. [*Compare* **combined sewer area** with **separate sewer area**].

# **Compensatory Storage**

An excavated volume of storage used to offset the loss of existing **flood** storage capacity when fill or **structures** are placed within the **floodplain**.

# **Compliance Report and Schedule**

A report that specifies a schedule and final compliance date for which all violations and conditions contained in a **NON – Stormwater** and/or a **NONC** are remedied.

# **Connection Impact Fee**

Fee for annexing into the District corporate limits on or after July 9, 1998.

# Contiguous or Continguously

Adjacent to and touching at one point or more; if the lands are separated by an easement or a dedicated **right-of-way**, it shall be considered **contiguous**.

# **Control Structure**

The **structure** (i.e., restrictor) that controls the flow rate out of the **detention facility** such that the **required detention volume** is provided.

# **Cook County**

Cook County is defined as tThe land area within the boundaries of Cook County, Illinois.

# Corps

United States Army Corps of Engineers.

# **Corps Jurisdictional Determination**

Procedure by which the **Corps** determines whether it has jurisdiction over a subject water as a waters of the United States. The purpose of a jurisdictional determination is to determine whether a wetland is a **Corps** jurisdictional wetland. For the purposes of this **Ordinance**, a wetland not under the jurisdiction of the **Corps** shall be considered an **isolated wetland**.

# **Corps Jurisdictional Wetlands**

Anyll wetlands that are is under the jurisdiction of the Corps.

# **Corps Wetland Delineation Manual**

The current **Corps Wetland Delineation Manual**, including any relevant regional supplements, or superseded and as authorized under Section 404 of the Clean Water Act.

# **Critical Duration Analysis**

Study <u>A study</u> that determines which **storm event** duration (1-, 2-, 3-, 6-, 12-, 24-, or 48-hour) results in the greatest peak **runoff** rate.

## Dam

Any obstruction, wall embankment, or barrier, including the related abutments and appurtenant works, that is constructed to store, direct, or impound water. An underground water storage tank is not classified as a **dam**.

# Demolition

Removal of **structures**, **impervious area**, or utilities that return <u>landa parcel</u> to a natural or vacant state. **Demolition** must not affect the volume, flow rate, drainage pattern, or composition of **stormwater**. **Demolition** activities that change the use of the <u>site</u> land, involves berms, landscaping, or grading for future **development**, or requires any fill within a flood protection area are considered **development**. [*Compare* **demolition** *with* **maintenance**, **maintenance activityies**, and **development**.]

# **Depressional Storage**

The volume potentially contained within an above-ground area without a traditional outlet that drains by evaporation and/or infiltration, or when the water surface exceeds the below a highest closed-contour elevation on a one-foot contour topographic map., with the upper elevation determined by the invert of a surface gravity outlet.

# **Design Runoff Rate**

The **runoff** rate, or flow rates, used to design <u>a major stormwater systems</u> and <u>to</u> determine offsite flow rates. **Design runoff rates** are calculated by using <u>an</u> event hydrograph method<u>s</u> and a critical <u>duration analysis</u>.

# **Detention Facility**

A manmade-proposed structure providing temporary storage of stormwater runoff from a development with a release rate specified by to meet the requirements of this Ordinance. The **D**detention **F**facility includes a the stormwater storage basinfacility, control structure (or restrictor), and the basin outlet, control structure (i.e., restrictor), and the emergency overflow-and inflow pipes.

# **Detention Service Area**

All areas accounted for when calculating the **gross allowable release rate**. This term shall include **tributary areas** and unrestricted areas considered in the design of a **detention facility**.

## Development

Any human-induced activity or change to real estate (including, but not limited to, grading, paving, excavation, dredging, fill, or mining; alteration, subdivision, change in land use or practice; building; or storage of equipment or materials) undertaken by private or public entities that affects the volume, flow rate, drainage pattern or composition of stormwater, or the substantial improvement of an existing building in a Special Flood Hazard Area. The term development shall include redevelopment and shall be understood to not include maintenance, maintenance activities, or demolition. [Compare development with maintenance, maintenance activity].

# **Director of Engineering**

The **Director of Engineering** of the Metropolitan Water Reclamation District of Greater Chicago, and or his or her designee.

#### District

Metropolitan Water Reclamation **District** of Greater Chicago\_- A special purpose district established by the State of Illinois to, among other things, manage wastewater for an area largely corresponding to **Cook County**, and **stormwater** in **Cook County**. The **District** is an independent unit of local government with an elected nine member **Board of Commissioners**.

# **Disturbed Area**

Actual land surface area disrupted by construction activity.

# **Drainage Area**

The land area tributary to a given point that contributes **runoff** from rainfall and/or snowmelt.

#### DWP

<u>D</u>etailed <u>W</u>atershed <u>P</u>lans. A study and evaluation by the **District** to assess the specific conditions and needs for each of the following **watersheds**: Calumet-Sag Channel, the Little Calumet River, the Lower Des Plaines River, the North Branch Chicago River, Poplar Creek, and the Upper Salt Creek.

# **Elevation Certificates**

A form published by **FEMA** that is used to certify the **BFE** and the lowest elevation of a **building**'s **lowest floor**.

# **Enforcement Officer**

A municipal official having actual authority from an **authorized municipality** to administer this **Ordinance** and issue **Watershed Management Permits**.

# Erosion

The process of soil particle detachment from the land surface by the forces of wind, water, or gravity.

# **Erosion and Sediment Control Practice**

A temporary or permanent measure that stabilizes soil by covering and/or binding soil particles in order to prevent soil particles from becoming detached by the forces of wind, water, or gravity and intercepts **sediment** in **runoff**.

# **Erosion Control Practice**

A temporary or permanent measure that stabilizes soil by covering and/or binding soil particles in order to prevent <u>erosion</u>soil particles from becoming detached by the forces of wind, water, or gravity.

# **Executive Director**

The **Executive Director** of the Metropolitan Water Reclamation District of Greater Chicago.

# **Existing Detention Facility**

A detention detention facility either previously permitted under a Watershed-Management Permit, or a Sewerage System Permit, the Sewer Permit Ordinance or a locally-required facility that ishas been constructed prior to submitting a new Watershed Management Permit application as of the effective date of this Ordinance.

# **Existing Development Plans List**

A list of proposed **development** projects submitted by a **municipality** to the **District** for which the **municipality** has granted formal preliminary approval.

# **Existing Manufactured Home Park or Subdivision**

A manufactured home park or subdivision for which the construction of facilities for servicing the lots on which the **manufactured homes** are to be affixed (including, at a minimum, the installation of utilities, the construction of streets, and either final **site** grading or the pouring of concrete pads) is completed before the effective date of this **Ordinance**.

# **Expansion to an Existing Manufactured Home Park or Subdivision**

The preparation of additional **sites** by the construction of facilities for servicing the lots on which the **manufactured homes** are to be affixed (including the installation of utilities, the construction of streets, and either final **site** grading or the pouring of concrete pads).

# **Facility Connection Authorization**

Within the City of Chicago, an authorization for <u>a planned</u>-connection to <u>a</u> **District** owned, operated, and maintained facilit<u>vies located within the City of Chicago</u>, and for impacts to **District** owned or leased property. Examples of **District** owned facilities may include (but are not limited to): **District** interceptor, **TARP** structure or **District** tunnel, **District** Lift Station or force main, **District** reservoir, a new or reconstructed outfall to a Chicago Area Waterway within the City of Chicago, new or reconstructed outfall to Lake Michigan from property located within the City of Chicago. Formerly known as a Sewer Connection Authorization <u>under the **Sewer Permit Ordinance**</u>. Refer to §703 of this **Ordinance** for more information.

# **Farmed Wetland**

A **wetland** that is <u>currently</u> farmed <u>currently</u> or has been farmed within five <u>(5)</u> years <u>previous prior</u> to <u>the submitting a new **Watershed Management Permit** permit application <u>date</u>.</u>

# FEMA

<u>F</u>ederal <u>E</u>mergency <u>M</u>anagement <u>A</u>gency. The federal agency whose primary mission is to reduce the loss of life and property and protect the nation from all hazards (including natural disasters, acts of terrorism, and other man-made disasters) by leading and supporting the nation in a risk-based, comprehensive emergency management system of preparedness, protection, response, recovery, and mitigation.

## FIRM

<u>Flood Insurance Rate Map</u>. The current version of a map issued by **FEMA** that is an official community map on which **FEMA** has delineated both the special hazard areas and the risk premium zones applicable to a community together with any amendments, additions, revisions, or substitutions issued by **FEMA** at any time.

#### FIS

<u>F</u>lood <u>Insurance</u> <u>S</u>tudy. The current version of a study of **flood** discharges and **flood** profiles for a community adopted and published by **FEMA**, together with any amendments, additions, revisions or substitutions issued by **FEMA** at any time. The **FIS** also includes its associated **FIRMs**.

# **Flood or Flooding**

A general and temporary condition of partial or complete inundation of normally dry land areas from the unusual and rapid accumulation or **runoff** of surface waters from any source.

# **Flood Control Project**

1) A development undertaken by either the District or a municipality to reduce the frequency and magnitude of flood events, including, but not limited to, reservoirs, floodwalls, levees, and channel conveyance improvements and excluding detention facilities; or 2) a development undertaken by a public utility, as defined in the Illinois Public Utilities Act, that the District determines is necessary to protect critical utility infrastructure from flood events and that the District determines is consistent with the purposes of this Ordinance, as set forth in §103.

# Flood Protection Areas

Regulatory floodplains, regulatory floodways, riparian environments, wetlands, and wetland buffers.

#### Floodplain

The area adjacent to and including a body of water where ground surface elevations are at or below a specified **flood** elevation. <u>Floodplains include regulatory floodplains</u>.

# **Floodproof or Floodproofing**

Additions, changes, or adjustments to **structures** or land that prevent the entry of **flood** water in order to protect property from **flood** damage.

#### Floodway

The channel and portion of the **floodplain** adjacent to a stream or watercourse that is needed to <u>store and</u> convey the **base flood** without cumulatively increasing the water surface elevation more than a tenth of a foot. <u>Floodways include regulatory floodways</u>.

# **Floodway Conveyance**

The measure of the flow carrying capacity of the **floodway** <u>section</u> and is defined using Manning's equation as:

 $K = \frac{1.486}{n} AR^{2/3} \underline{\qquad}, K = (1.49/n)AR^{2/3} \underline{\qquad} Where: \underline{\qquad} "n" \text{ is Manning's roughness factor:} \\ \underline{\qquad} r"A" \text{ is the effective area of the <u>floodway</u> cross-section: r-and \\ \underline{\qquad} r"R" \text{ is ratio of the wetted area to the wetted perimeter.}$ 

# Flow-Through Practices

Permanent volume control practices designed to treat stormwater runoff from the impervious areas of a development after permanent stabilization is achieved. Flow-through practices include, but are not limited to, vegetated filter strips, bio-swales, constructed wetlands, catch basin inserts, and oil and grit separators.

#### FPE

<u>Flood Protection Elevation</u>. The highest **100-year flood elevation** plus two foot of freeboard, as determined in §601.9 of this **Ordinance**.

# **General Counsel**

The General Counsel of the Metropolitan Water Reclamation District of Greater Chicago.

# **Green Infrastructure**

<u>A Pp</u>ractices <u>aimed designed</u> to mimic functions of the hydrologic cycle, including infiltration, interception, <u>depression storage</u>, evapotranspiration, and evaporation. <u>[Compare green</u> <u>infrastructure with volume control practice.]</u>

# **Gross Allowable Release Rate**

The maximum allowable release rate from a **detention facility** without adjustments due to existing **depressional storage** and/or **unrestricted flow**.

# Groundwater

Subsurface water occupying the saturation zone, from which wells and springs are fed. Water found below the normal water table.

# **High Quality Isolated Wetland**

**Isolated wetlands** that are of the highest value due to their uniqueness, scarcity, function, and/or value as determined by §603.9 of this **Ordinance**.

# **Highest Adjacent Grade**

The highest natural elevation of the ground surface next to the proposed walls of a **building** prior to construction.

# Hydraulically Equivalent Compensatory Storage

**Compensatory storage** that can be shown by hydrologic and hydraulic analysis to offset the increase in **flood** elevations due to **development**.

## **Hydrology**

The science of the behavior of water including its dynamics, composition, and distribution in the atmosphere, on the surface of the earth, and underground.

# IDOT

Illinois Department of Transportation.

# IEPA

Illinois <u>Environmental</u> Protection <u>Agency</u>.

# **IPCB**

<u>I</u>llinois <u>P</u>ollution <u>C</u>ontrol <u>B</u>oard.

A quasi-legislative and quasi-judicial body created under the Illinois Environmental Protection Act. The **Illinois Pollution Control Board** adopts environmental regulations and hears contested cases.

# Illinois Recommended Standards for Sewage Works

The Illinois Recommended Standards for Sewage Works as included in the Illinois Administrative Code. 35 Ill. Adm. Code 370.

# Illinois Urban Manual

<u>The This</u> manual containings design guidance for a **development site** to meet this **Ordinance**'s performance standards for **erosion** and **sediment** control to meet the requirements of this **Ordinance**. The **Illinois Urban Manual** is published by the Association of Illinois Soil and Water Conservation Districts.

# **Impervious** Area

<u>A Ss</u>urfaces that do<u>es</u> not readily allow for the <u>penetration infiltration</u> of <u>stormwater runoff</u> rain into the ground.<u>, Impervious areas</u> and include, but are not limited to, rooftops, <u>asphalt or concrete</u> pave<u>mentd areas</u>, <u>compacted and graveled areas</u>, and ponded water at its normal water level. <u>Volume control practices</u>, <u>green infrastructure</u>, or other <u>Aa</u>reas that are designed to promote the infiltration of rainfall into the ground at rates at or above the infiltration rate of naturally vegetated areas (given applicable soil types) which include, but are not limited to, such as non-compacted gravel-areas, porous/permeable pavement-areas, and bio-retention <del>areas</del> (rain gardens and bio-swales, composed of an engineered soil mix) that are designed to promote infiltration of <u>stormwater runoff</u> into the ground shall not be considered <u>an impervious area</u>.

# Indirect Wetland Impact

A **development** activity that causes the **wetland** hydrology to fall below eighty percent (80%), or exceed one-hundred fifty percent (150%), of the existing condition **storm event runoff** volume to the **wetland** for the 2-year, 24-hour **storm event**.

# **Industrial Waste**

The sSolids, liquid, or gaseous wastes resulting from any <u>commercial</u>, industrial, manufacturing, <u>agricultural</u>, trade or business <u>operation or</u> process or from the <u>development</u>, recovery or processing of natural resources.

# **Isolated Waters**

All waters including lakes, ponds, streams, intermittent streams, and ephemeral pools that are not under the **Corps** jurisdiction. The limits of the **Isolated Waters** in **Cook County** extend to the **OHWM**.

# **Isolated Wetland**

All wetlands that are not under the jurisdiction of the Corps.

# **Isolated Wetland Buffer**

The vegetated area adjacent to **isolated wetlands** left open for the purpose of eliminating or minimizing adverse impacts to such areas.

# **Isolated Wetland Submittal**

Submittal required under §305 of this Ordinance.

# Jurisdictional Waters of the U.S.

All waters including lakes, ponds, streams, intermittent streams, and ephemeral pools that are under the jurisdiction of the **Corps**.

#### **Jurisdictional Wetlands**

All wetlands that are under the jurisdiction of the Corps.

# Lake

A natural or artificial body of water encompassing a surface area of two or more acres that retains water throughout the year.

# LOMA

<u>L</u>etter <u>of</u> <u>Map</u> <u>A</u>mendment. The official determination by **FEMA** that a specific **structure** or parcel of land is not in a **regulatory floodplain**. A **LOMA** amends the effective **FIRM**.

# LOMC

Letter of Map Change. A letter from **FEMA** which reflects an official revision to an effective **NFIP** map. **LOMCs** are issued in place of the physical revision and republication of the effective map.

# LOMR

Letter of Map Revision. A letter from FEMA that revises BFEs, flood insurance rate zones, flood boundaries, or the regulatory floodway as shown on an effective FIRM.

# LOMR-F

<u>L</u>etter <u>of</u> <u>Map</u> <u>R</u>evision Based on <u>Fill</u>. A letter from **FEMA** which officially revises an effective **NFIP** map. A **LOMR-F** provides **FEMA**'s determination concerning whether a **structure** or parcel has been elevated <u>byon</u> fill above the **BFE** and excluded from the **Special Flood Hazard Area**.

## Long Term O&M Program

Long Term Operation and Maintenance Program. An ongoing program that a satellite entity develops and implements to reduce SSOs and BBs-basement backups including, but not limited to, removing I/I sources, addressing deficiencies in its-their sewer system, maintaining system capacity, and preventing catastrophic system failures.

# **Lowest Entry Elevation**

The elevation at which water can enter a **building** through any non-water tight opening such as a doorway threshold, windowsill, or **basement** window well.

# **Lowest Floor**

The **lowest**-floor of the lowest enclosed area, -{including <u>the</u> **basement**}. An unfinished or **flood** resistant enclosure, used solely for parking of vehicles, **building** access, or storage in an area other than a **basement** area is not considered <u>the **lowest** floor of</u> a **building**'s lowest floor, provided, that <u>such\_the</u> enclosure is not built so as to render the **structure** in violation of the applicable non-elevation design requirement of the Code of Federal Regulations (44 CFR 60.3).

# Maintenance

The action required to preserve the original function and prevent failure of systems, which include, but are not limited to, <u>sewage sewer</u> systems, <u>major stormwater systems</u>, <u>volume control</u> <u>practices</u>, <u>detention facilities</u>, <u>compensatory storage facilities</u>, <u>constructed wetlands</u>, <u>riparian</u> <u>environments</u>, or <u>other stormwater facilities</u>-green infrastructure. [Compare maintenance with maintenance activit<u>yies</u>, development, and demolition.]

# Maintenance Activityies

In-In-kind replacement, restoration, or repair of existing infrastructure, pavement, or facilities including, but not limited to, roadways and parking lots, <u>provided-such that</u> they will perform the same functions for which they were originally designed and constructed. [Compare maintenance activityies with maintenance, development, and demolition.]

# **Major Stormwater System**

Th<u>eat portion of a stormwater system designed</u> to store and<u>/or</u> convey flows for the 100-year <u>critical duration</u> storm event.

# **Manual of Procedures**

The **District's** Manual of Procedures for the Administration of the Sewer Permit Ordinance as amended November 5, 1988.

# **Manufactured Home**

A **building** that is transportable in one or more sections, built on a permanent chassis, and designated for use with or without a permanent foundation when connected to the required utilities. The term **manufactured home** includes park trailers, travel trailers, and other similar vehicles placed on a **site** for more than 180 consecutive days.

#### **Manufactured Home Park or Subdivision**

A parcel or contiguous parcels of land divided into two or more manufactured home lots.

# Material Change Revision

Any deviation from the approved plans or specifications accompanying an application for which a **Watershed Management Permit**<sub>2</sub> including, but not limited to, plans, calculations, specifications, or the **applicant**. has been issued under this **Ordinance**, that would affect the **runoff**, capacity, flow, or operation of sewerage and/or **major stormwater systems** constructed under said **Watershed Management Permit**.

# Minor Stormwater System

All infrastructure including curb, gutter, culverts, roadside ditches and swales, **storm sewers**, tiles, subsurface drainage systems, and other practices intended to convey or capture and convey stormwater runoff from storm events less than a-the\_100-year storm event.

# **Multi-County Municipality**

A **municipality** containing corporate area within both **Cook County** and an Illinois county located **contiguously** adjacent to **Cook County**.

# **Multi-Family Residential**

Residential **parcel\_projects** where any **building** contains three (3) <u>or more\_dwelling units\_or more\_on</u> <u>within the **property holding**</u>. [*Compare* **multi-family residential** *with* **residential subdivision**.]

# Municipality

A local government, including a city, village, town, or Cook County. The term shall not be understood to include a township, school district, park district, or sanitary district.

# **Native Planting Conservation Area**

Area planted with native-deep-rooted vegetation, as approved by the **District**, and maintained in perpetuity to address **unrestricted flow** areas of a **development site**.

# **New Construction**

For the purpose of determining insurance rates, **structures** for which the **start of construction** commenced on or after the effective date of an initial **FIRM** or after December 31, 1974, whichever is later, and included any subsequent improvements to such **structures**. For the purpose of **floodplain** management, **new construction** means **structures** for which the **start of construction** commenced on or after the effective date of the **floodplain** management regulation adopted by a community and includes any subsequent improvements to such **structures**.

# **Net Allowable Release Rate**

The maximum allowable release rate from a **detention facility** that is adjusted due to **depressional storage** and/or **unrestricted flow**.

# New Impervious Area

Impervious areas that result from development or redevelopment including new structures or buildings associated with development, new impervious surfaces, and impervious surfaces that are being replaced as part of redevelopment.

#### **New Manufactured Home Park or Subdivision**

A manufactured home park or subdivision for which the construction of facilities for servicing homes are to be affixed (including at a minimum, the installation of utilities, the construction of streets, and either final site grading or the pouring of concrete pads) is completed on or after the effective date of this **Ordinance**.

#### NFIP

<u>N</u>ational <u>F</u>lood <u>Insurance</u> <u>Program</u>. The requirements of the **NFIP** are codified in Title 44 of the Code of Federal Regulations.

#### NONC

<u>N</u>otice <u>of</u> <u>N</u>on-<u>C</u>ompliance. Notice issued to a **satellite entity** by the **District** for an apparent infraction of the Infiltration/Inflow Control Program described in Article 8 of this **Ordinance**.

#### **Non-Residential**

Land uses other than **residential subdivisions**, **multi-family residential**, **right-of-way**, or **open space**. **Non-residential** land use<u>s may</u>-include, but <u>is are</u> not limited to, commercial land use and industrial land use.

# **Non-Qualified Development**

Development that incorporates in-kind replacement with green infrastructure, naturalized compensatory storage areas, native planting conservation areas, or incidental disturbances to an existing detention facility to restore or provide additional detention volume. Redevelopment Non-qualified development may be area excluded from the gross allowable release rate calculation specified in §504.3 and detention facility volume calculation specified in §504.8 and §505.2 of this Ordinance.

#### **Non Qualified Sewer Construction**

Nonqualifying sewer construction is defined in §701.2 of this Ordinance.

#### NOV

<u>N</u>otice <u>of</u> <u>V</u>iolation. Notice given to a **permittee**, **co-permittee**, and/or any other **person** responsible for an apparent violation of this **Ordinance**.

#### NPDES

The National Pollutant Discharge Elimination System.

#### NRCS

The United States Department of Agriculture <u>N</u>atural <u>R</u>esources <u>C</u>onservation <u>S</u>ervice.

#### NWI

<u>N</u>ational <u>W</u>etland <u>I</u>nventory. The **wetland** mapping program created by the U.S. Fish and Wildlife Service to provide information on the characteristics, extent, and status of the nation's **wetlands**, deepwater habitats, and other wildlife habitats.

# **Offsite Detention Facility**

A manmade **structure** providing temporary storage of **stormwater runoff** intended to mitigate hydrologic impacts of **development** <u>that is not directly tributary to the facility and located</u> elsewhere in the **watershed** <u>planning area</u>.

# Offsite Volume ControlRetention-Based Practices

<u>A Pp</u>ermanent practices designed to capture, retain, and infiltrate **stormwater runoff** from <u>an</u> **impervious areas** of a **development** located elsewhere in the **sub**watershed planning area.

#### OHWM

<u>**O**</u>rdinary <u>**H**</u>igh <u>**W**</u>ater <u>**M**</u>ark. The point on a bank or shore at which the presence and movement of surface waters is continuous, leaving a distinctive mark. The mark may be caused by **erosion**, destruction or prevention of terrestrial vegetation, a predominance of hydrophytic vegetation, or other recognized factors.

# **Open Space**

Pervious land to be retained as pervious land which is not part of a larger **development**. **Open space** may <u>also</u> include sidewalk, bike path, nature or walking trail **development** less than or equal to fourteen feet in width. [*Compare* **open space** *with* **right-of-way**.]

# Ordinance

Thise Watershed Management Ordinance (WMO).

# **Other Wastes**

All decayed wood, sawdust, shavings, bark, lime, refuse, ashes, garbage, offal, oil, tar, chemicals, and all other substances except sewage and industrial wastes.

# Outfall

The end point of any **storm**, **sanitary**, or **combined sewer**, providing a point source discharge into a defined **waterway**, or Lake Michigan. **Outfalls** do not include culverts or open conveyances systems connecting two segments of a **waterway**, or - **Outfalls** do not include private **single-family home** drains.

#### Owner

The record title holder or a beneficiary of a land trust which is the record title holder., and includes singular and plural; if <u>When</u> the **owner** is other than an individual, the term includes beneficiaries, agents, shareholders, officers, and directors.

#### **Ownership**

The holding of record title or any beneficial interest.

#### OWR

The-Illinois Department of Natural Resources Office of Water Resources.

#### Parcel

**Contiguous** land area under single **ownership** or control, under an affidavit of **ownership**, or under a single legal description on record with the Cook County Recorder of Deeds Office.

#### Permittee

Any **municipality**, municipal corporation, sanitary district, utility company, township government, or any other governmental body required to jointly sign a **Watershed Management Permit** application. The **permittee** is the **municipality** where the **development** is located and/or the receiving **sewer system owner(s)** that conveys flow from the **qualified sewer** to the **District water reclamation facility**. [Compare permittee with co-permittee and sole permittee].

#### Person

Any individual, partnership, firm, school, district, company, corporation, municipal corporation, association, joint stock company, trust, estate, unit of local government, sanitary district, special taxing district, school district, public utility, political subdivision, county agency, state agency, federal agency, or any other legal entity, or **owner**, or any legal representative, agent, or assign thereof.

# **Professional Engineer**

A person licensed under the laws of the State of Illinois to practice professional engineering.

# **Professional Engineering**

The application of science to the design of engineering systems and facilities using the knowledge, skills, ability, and professional judgment developed through professional engineering education, training, and experience.

# **Professional Land Surveyor**

A person licensed under the laws of the State of Illinois to practice land surveying.

# **Project**

Any human-induced activity, including **development**, **redevelopment**, **demolition**, **maintenance activities**, and **qualified sewer** construction.

# **Property Holding**

Contiguous land in which the applicant has a property interest.

# **Property** Interest

The <u>ownershipproperty interest or contractual or other beneficial</u> interest in a property, legal or equitable, regardless of whether that interest is partial or full, or whether the interest is directly or indirectly. in part or in full, **Property interest** includes but is not limited to contractual, legal, or equitable interests and includes options to buy. In the case of a shareholder interest, the shareholder shall be deemed to have an property interest if he owns or controls 5% or more of the shares.

# PSP

<u>P</u>rivate <u>Sector</u> Program. An ongoing program that a **satellite entity** develops and implements to identify and remove I/I from privately owned sources.

# **Public Flood Easement**

An easement acceptable to the appropriate jurisdictional body that meets the regulation of the **OWR**, the **District**, and the **municipality**, that provides legal assurances that all areas subject to **flooding** in the created backwater of the **development** will remain open to allow **flooding**.

# **Qualified Sewer-Construction**

All <u>new and replacement</u> public and private <u>new</u> sewers and <u>new</u> sewer connections, exterior to a **building** <u>envelope</u><u>foundation</u>, <u>including sewer repair and sewer replacement</u>. See §701 of this **Ordinance** for a complete list.

# **Recommended Standards for Wastewater Facilities**

The current edition of the **Recommended Standards for Wastewater Facilities,** also known as the Ten States Standards, as published by the Great Lakes—Upper Mississippi River Board of State and Provincial Public Health and Environmental Managers.

# **Record Drawings**

Drawings prepared, signed, and sealed by a **professional engineer** or **professional land surveyor** representing the final "as-built" record of the actual in-place elevations, location of **structures**, and topography.

# Redevelopment

Any human-induced activity or change to an existing developed property (including but not limited to, grading, paving, excavation, dredging, fill, or mining; alteration, subdivision, change in land use or practice; **building**; or storage of equipment or materials) undertaken by private or public entities that affects the volume, flow rate, drainage pattern, or composition of the **site stormwater runoff** on the previously developed land. The term shall not be understood to include **maintenance**.

# **Regulatory Floodplain**

The **floodplain** as determined by the **BFE** used as the basis for regulation in this **Ordinance**.

# **Regulatory Floodway**

**Floodway** under the jurisdiction of the Illinois Department of Natural Resources (17 Ill. Adm. Code 1700.30 <u>Parts 3700 and 3708</u>), which consists of portions of the **floodplain** depicted as **floodway** on maps recognized by **OWR**.

# **Required Detention Volume**

The volume required to be provided within a **detention facility** to store the 100-year **storm event** with a 24-hour duration at the **actual release rate**.

# **Residential Subdivision**

Residential **parcel** property that is planned to be subdivided for **development**, and where each sub-parcel contains a **building** with less than three (3) dwelling units. [*Compare* residential subdivision with multi-family residential and single-family home].

# Respondent

**Permittee**, **co-permittee**, and/or any other **person** responsible for an apparent violation of this **Ordinance**.

# **Retention-Based Practices**

Permanent volume control practices designed to capture, retain, infiltrate, and treat <u>or reuse</u> stormwater runoff from <u>the</u> impervious areas of a development after permanent stabilization is achieved. <u>Retention-based practices</u> include, but are not limited to: infiltration trenches, infiltration basins, porous pavement, bio-retention systems, dry wells, open channel practices fitted with check dams, retention storage below the outlet of a **detention facility**, and constructed **wetlands** that have quantifiable storage.

# **Right-of-Way**

Public rightof wayLand that is dedicated for public access as of the effective date of this Ordinance including features such as roads and sidewalks. [Compare right-of-way with open space.]

# **Riparian Environment**

The vegetated area between aquatic and **upland** ecosystems adjacent to a **waterway** or body of water that provides **flood** management, habitat, and water quality enhancement or other amenities dependent upon the proximity to water.

# Runoff

The water from melting snow and/or precipitation falling rainfall and/or snowmelt within a watershed drainage area that exceeds the infiltration capacity of the soil of that basin land.

#### **Sanitary Sewer**

Sewers intended for the to convey ance of wastewater sewage. [Compare sanitary sewer with storm sewer and combined sewer].

# **Satellite Entity**

Any **municipality**, municipal corporation, township government or other governmental body, sanitary district, or utility company that owns and/or operates a public **sanitary sewer** system, including any successors or assigns of those entities, that discharges directly and/or indirectly <u>in</u>to <u>the District's water reclamation</u> facilities.

#### Sediment

The suspended soil particles that are transported after **erosion** has occurred.

# Sedimentation

The process when the velocity of wind or water is slowed sufficiently to allow the suspended soil particles to settle.

# Sediment Basin

A structure or area that allows for the sedimentation of stormwater runoff.

# **Sediment Control Practice**

A structure system or method that is designed to intercept sediment in that is transported by runoff.

# Separate Sewer Area

An area where **stormwater runoff** is intended to be collected and conveyed in a separate **storm sewer**, pipe, and/or ditch system to a point of discharges into a receiving natural or man-made **waterway** or other **stormwater facility**. This regulatory limit was established in the past to limit further expansion of areas served by **combined sewers**. This area does not represent the actual effective boundaries between <u>the</u> **combined sewer area** and **separate sewer** <u>areasheds</u>. Consult local sewer system atlas information for that level of detail. [*Compare* **separate sewer area** with **combined sewer** *area*].

#### **Service Sewer**

A sewer pipe constructed on private property, except for street crossing, that receives flow from a single **building** and connects to a sewer main or lateral.

# Sewage

The water-carried human wastes or a combination of water-carried waters from residences, business **buildings**, institutions and industrial establishments, together with such ground, surface, storm or other wastes as may be present.

# Sewage and Waste Control Ordinance

The District's current Sewage and Waste Control Ordinance.

# **Sewer Permit Ordinance**

The District's Sewer Permit Ordinance as amended in July of 1999.

# Sewer System Owner

The **municipality**, township, or sanitary district that owns and/or is responsible for the **maintenance** and operation of a sewer system. The **sewer system owner** is a **permittee** for a **Watershed Management Permit** that includes **qualified sewer**.

# **Sewerage System Permit**

A permit required under the **District's Sewer Permit Ordinance**.

#### Silt Fence

A temporary **sediment** control barrier consisting of entrenched geotextile filtering fabric attached to supporting posts that is designed to prevent **sediment** laden **runoff** from leaving a **site**. The application of a **silt fence** is limited to containment of sheet flow **runoff** from small **drainage areas**.

# **Single-Family Home**

Residential <u>property</u> **parcel** containing less than three (3) dwelling units. **Single-family home** parcels subdivided after the effective date of this **Ordinance** are considered as **residential subdivision**. [*Compare* **single family home** *with* **residential subdivision** and **multi-family residential**].

#### <u>Site</u>

#### Parcel or parcels associated with a development or redevelopment.

## **Site Constraint**

Condition <u>on-of</u> a site that limits the use of **retention-based practices**, such as contaminated soils, high **groundwater**, **wetlands**, **riparian environments**, or **floodway**. New **development** that is considered a **site constraint** includes, but is not limited to, gas stations, chemical storage facilities, and conservation areas. Poor soils and proposed utility conflicts are not considered **site constraints**.

# **Sole Permittee**

An <u>applicant</u>-co-permittee applying for a Watershed Management Permit without a permittee. A sole permittee is solely and completely responsible for the perpetual operation and maintenance of all site infrastructure, including the sanitary sewer system<sup>5</sup>, as approved under the Watershed Management Permit. See §300.3.B of this Ordinance for a complete list requirements. [Compare sole permittee with permittee and co-permittee].

# **Special Flood Hazard Area**

An area having special **flood**, mudslide, mudflow, or **flood**-related **erosion** hazards and which is identified on a **FIRM** as Zone A, AO, A1-30, AE, A99, AH, VO, V1-30, VE, V, M, or E.

# SSA

<u>Sewer</u> <u>Summit</u> <u>A</u>greement provides guidelines for achieving final compliance with sewer rehabilitation requirements acceptable to IEPA, USEPA, municipal conferences and the District. The goals of the SSA are to prevent water pollution and eliminate <u>BBs-basement backups</u> and adverse surcharging conditions that cause health hazards and financial losses.

#### SSO

<u>Sanitary</u> Sewer Overflow. Any release or diversion of untreated sanitary wastewatersewage</u> from the sanitary sewer system to a surface water, storm sewer, or storm ditch, or the ground due to circumstances including but not limited to rain, snow melt, power outage, collapsed sewers, equipment failure, widespread flooding and/or pumping.

#### Stabilization or Stabilized

Establishment of vegetative cover, riprap, or other means that minimizes erosion on disturbed areas.

# **Standard Isolated Wetland**

All isolated wetlands other than high quality isolated wetlands.

#### Standard Specifications for Water & Sewer Construction in Illinois

The current edition of the Standard Specifications for Water & Sewer Construction in Illinois published by the Illinois Society of Professional Engineers.

## **Start of Construction**

The date the **building** or **development**-permit was issued, provided the actual **start of construction**, repair, reconstruction, rehabilitation, addition placement, or other improvement was within 180 days of the permit date. The actual start means either the first placement of permanent construction of a **structure** on a **site**, such as the pouring of slab or footings, the installation of piles, the construction of columns, or any work beyond the stage of excavation; or the placement of a **manufactured home** on a foundation. For **substantial improvements**, the actual **start of construction** means the first alteration of any wall, ceiling, floor, or other structural part of a **building** whether or not that alteration affects the external dimensions of the **building**.

# Storm Event

The frequency rainfall event as published in Bulletin 70.

# **Storm Sewer**

A sewer intended for theto conveyance of only stormwater runoff. [Compare storm sewer with combined sewer and sanitary sewer].

# Stormwater

Precipitation that falls to the ground that does not naturally infiltrate into the subsurface soil.

# **Stormwater Facility**

**Structures** and measures both natural and artificial which serve as a means of draining surface and subsurface water from land including, but not limited to, ditches, channels, conduits, bridges, culverts, levees, ponds, natural and man-made impoundments, **wetlands**, **wetland buffers**, **riparian environment**, tile, swales, **storm sewers**, and **waterways**.

# Structure

A **structure** is anything that is erected or constructed on or below ground including, but not limited to, **buildings**, manufactured homes, **accessory structures**, fences, sheds, tanks, dams, sewers, manholes, drop shafts, constructed channels, **outfalls**, parking lots, driveways, roads, sidewalks, and concrete patios.

# **Substantial Damage**

Damage of any origin sustained by a **building** whereby the cost of restoring the **building** to its before damaged condition would equal or exceed 50 percent of the market value of the **building** before the damage occurred.

#### **Substantial Improvement**

Determined by the local **municipality** in accordance with **NFIP** regulation. **FEMA** defines substantial improvement as "Any repair, reconstruction, rehabilitation, addition, or other improvement of a **building**, the cost of which improvement equals or exceeds, individually or in the aggregate, fifty percent (50%) of the fair market value of the **building**, determined from the equalized assessed value of the **building** before the start of construction of the improvement. This term includes **buildings** which have incurred "substantial damage", regardless of the actual repair work performed." The term "cost of improvement" includes the market value of volunteer labor and donated materials. The term "cost of improvement" does not, however, include either (a) any project for improvement of a **building** to correct existing violations of state or local health, sanitary, or safety code specifications that have been identified by the local code enforcement official and that are the minimum necessary to assure safe living conditions or (b) any alteration of a historic **building**.

#### **Subwatershed**

Major watershed The division of a major watershed planning area as identified in the District's DWPs and depicted in Appendix E of this Ordinance Detailed Watershed Plans.

# Swink and Wilhelm Mean Coefficient of Conservatism (ĉ)

The mean coefficient of conservatism ( $\hat{c}$ ) in an inventory group calculated by the sum of all coefficients in an inventory unit divided by the number of species (N).

# Swink and Wilhelm Floristic Quality Index (FQI)

The index derived from floristic inventory data. The index is the arithmetic product of the average coefficient of conservatism ( $\hat{c}$ ) and the square-root of species richness (VN) of an inventory unit.

#### TARP

The **District**'s **T**unnel **A**nd **R**eservoir **P**lan including all associated **structures** and appurtenances.

# TGM

<u>T</u>echnical <u>G</u>uidance <u>M</u>anual. A manual prepared in conjunction with this **Ordinance** that provides technical information and guidance on how to comply with the provisions of this **Ordinance**, and as amended from time to time.

#### **Tributary Area**

All land drained by or contributing water to the same stream, lake, or **stormwater facility**, or which drains to a common point.

# Underdrain

A below grade pipe containing openings that allow the drainage of **stormwater** from overlying soils, gravel, sand, aggregate, and other similar media. **Underdrains** include, but are not limited to, field tiles, drain tiles, and open jointed pipes. This term does not include footing drains.

# **Unrestricted Flow**

Stormwater runoff from a development which is not directed to the required that is not tributary to a detention facility is unrestricted or uncontrolled release or flow. The areas generating unrestricted flow are referred to as unrestricted or uncontrolled release rate areas. Unrestricted flow must be included in Net Allowable Release Rate calculations. Non-gualified development does not contribute to unrestricted flow.

# Upland

Terrain lying above the level where water flows or where **flooding** occurs.

# **Upstream Tributary Flow**

**Stormwater runoff** or **groundwater** flows from **tributary** an areas upstream of a **development siteproject**. **Upstream tributary flows** can be bypass flows.

# USEPA

United States Environmental Protection Agency

# Variance

A limited grant of relief by the **District** from the term(s) or condition(s) of this **Ordinance**.

# Volume Control Practices

Permanent practices designed to capture, retain, and infiltrate **stormwater runoff** from **impervious areas** of a **development** after permanent stabilization is achieved. [Compare volume control practice with green infrastructure.]

# **Volume Control Storage**

The first inch of **runoff** from the **impervious area** of **development** on the **site**.

# Watershed

Tributary areas discharging to a common point.

# Watershed Management Permit

A permit established by this **Ordinance** that is issued by the **District** or an **authorized municipality** for a **project** that is in compliance with this **Ordinance** prior to the approval of a **building** or construction permit by the appropriate unit of local government. The issuance of a **Watershed Management Permit** signifies that the proposed **development** is in compliance with the provisions of this **Ordinance**.

# Watershed Planning Area

The area considered in a specific **DWP** and depicted in <u>Appendix E</u> of this **Ordinance**.

# Water Reclamation Facility

Facility designed to treat **sewage**.

# Water Resource Benefit

A decrease in **flood** elevations, a reduction in **flood** damages to **structures** upstream or downstream of the **development siteproject**, a reduction in peak flow rates, and/or enhancement of existing water-related environmental resources created by the **development-project** which is greater than the minimum **Ordinance** requirements.

# Waterway

Navigable body of water such as a stream, creek, canal, channel, or river.

# Wetlands

Areas which are inundated or saturated by surface or **ground-water** (hydrology) at a frequency and duration sufficient to support, under normal circumstances, a prevalence of vegetation (hydrophytes) typically adapted for life in saturated soil conditions (hydric soils). **Wetlands** generally include swamps, marshes, bogs, and similar areas.

# Wetland Buffer

The vegetated area adjacent to **wetlands** left open for the purpose of eliminating or minimizing adverse impacts to such areas.

# Wetland Impact

**Wetlands** that are directly or indirectly disturbed or otherwise adversely affected, whether temporarily or permanently, by filling, excavation, **flooding**, or drainage which results from implementation of a **development** activity.

# **Wetland Mitigation**

The process of offsetting **wetland impacts** through the restoration, creation, enhancement, and preservation of **wetlands**.

# Wetland Mitigation Bank

A <u>site where repository of</u> wetlands <u>that</u> are restored, established, enhanced, and/or preserved for the purpose of providing compensatory mitigation for authorized impacts. In general, a mitigation bank sells compensatory mitigation credits (acres) to the <u>co-permittee applicant(s)</u>, whose obligation to provide compensatory mitigation is then transferred to the mitigation bank sponsor.

# Wetland Specialist

A person having skill in the art and science of identifying, delineating, and assessing wetlands.

# APPENDIX B

Watershed Specific Release Rates

[Under development]

# WATERSHED SPECIFIC RELEASE RATES

Watershed specific release rates for each of the Watershed Planning Areas depicted in Appendix E for the storm event having a one percent probability of being equaled or exceeded in a given year (100-year storm event):

Watershed Planning Area	Gross Allowable Release Rate
Poplar Creek Watershed	0.25 cfs/acre
Upper Salt Creek Watershed	0.20 cfs/acre
Lower Des Plaines Watershed	0.20 cfs/acre
North Branch Watershed	0.30 cfs/acre
Calumet Sag Channel Watershed	0.30 cfs/acre
Little Calumet River Watershed	0.25 cfs/acre

Watershed Management Permit applications accepted by the District prior to January 1, 2020, have the option to use a gross allowable release rate of 0.30 cfs/acre for the 100-year storm event. Watershed Management Permit applications accepted by the District on or after January 1, 2020 shall use the watershed specific release rates listed above.

# APPENDIX C

Legacy Sewer Permit Ordinance and

Manual of Procedures for the Administration of the Sewer Permit Ordinance



Metropolitan Water Reclamation District of Greater Chicago

# SEWER PERMIT ORDINANCE

AS AMENDED July, 1999

APPENDIX C. LEGACY SEWER PERMIT ORDINANCE AND MANUAL OF PROCEDURES FOR THE ADMINISTRATION OF THE SEWER PERMIT ORDINANCE Page C-2

#### AN ORDINANCE

AN ORDINANCE REGULATING THE ISSUANCE OF PERMITS FOR CONSTRUCTION, OPERATION AND MAINTENANCE OF SEWERS, SEWERAGE SYSTEMS, TREATMENT FACILITIES AND SEWER CONNECTIONS DESIGNED TO DISCHARGE DIRECTLY OR INDIRECTLY INTO COLLECTION AND TREATMENT FACILITIES OF THE METROPOLITAN WATER RECLAMATION DISTRICT OF GREATER CHICAGO, OR INTO WATER WITHIN ITS TERRITORY, HEREAFTER TO BE KNOWN AS "THE SEWER PERMIT ORDINANCE."

For information or questions about this Ordinance, call the Local Sewer Systems Section of the MWRDGC's Engineering Department.

Phone: (312) 751-3260 Fax: (312) 751-7957

> Adopted July 10, 1969 Latest Amendment: July 8, 1999

> > 11

#### METROPOLITAN WATER RECLAMATION DISTRICT OF GREATER CHICAGO 100 East Erie Street Chicago, Illinois 60611 (312) 751-5600

#### BOARD OF COMMISSIONERS

Hon. Terrence J. O'Brien, President	
Hon. Kathleen Therese Meany, Vice-President	
Hon. Gloria Alitto Majewski, Chairman of Finance	
Hon. Frank Avila	Hon. James C. Harris
Hon. Barbara J. McGowan	Hon. Cynthia M. Santos
Hon. Patricia Young	Hon. Harry "Bus" Yourell

#### OFFICERS

John C. Farnan, General Superintendent Harold G. Downs, Treasurer Frederick M. Feldman, Attorney Patrick Foley, Director of Personnel Osoth Jamjun, Chief of Maintenance & Operations Richard Lanyon, Director of Research & Development Darlene A. LoCasicio, Purchasing Agent Keith Smith, Director of Information Technology Joseph Sobanski, Chief Engineer Jacqueline Torres, Director of Finance/Clerk

APPENDIX C. LEGACY SEWER PERMIT ORDINANCE AND MANUAL OF PROCEDURES FOR THE ADMINISTRATION OF THE SEWER PERMIT ORDINANCE Page C-4 Be it ordained by the Board of Commissioners of the Metropolitan Water Reclamation District of Greater Chicago

#### Section 1. Authority and Purpose of this Ordinance.

This Ordinance is adopted under the authority of 'an act to create sanitary districts and to remove obstructions in the Des Plaines and Illinois rivers, as amended, "(Illinois Compiled Statutes, Chapter 70, Sections 7, 7a, 7aa, 7b and 7f) and of the powers granted to the Board of Commissioners of the Metropolitan Water Reclamation District of Greater Chicago, expressly or by necessary implication, under other provisions of said act, for the purpose of enabling the Metropolitan Water Reclamation District of Greater Chicago more effectively to protect the ability of its sewerage systems, interceptors, sewage disposal and treatment plants, works, and facilities to satisfactorily perform the functions for which they were designed, by controlling the nature, volume and the manner of discharge into said systems, plants, works, and facilities, and for the purpose of maintaining the stable operation of said systems and facilities, and for the protection of the waters within the district so as to preserve the public health.

Section 2. Definitions.

For the purpose of this Ordinance, the following definitions obtain:

- (a) Board of Commissioners: The Board of Commissioners of the Metropolitan Water Reclamation District of Greater Chicago.
- (b) District: The Metropolitan Water Reclamation District of Greater Chicago, a municipal corporation, organized and existing under the laws of the State of Illinois.
- (c) General Superintendent: The General Superintendent of the Metropolitan Water Reclamation District of Greater Chicago.
- (d) Industrial Waste: The solids, liquid or gaseous waste resulting from any industrial, manufacturing, trade or business process or

from the development, recovery or processing of natural resources.

- (e) Other Wastes: All decayed wood, sawdust, shavings, bark, lime, refuse, ashes, garbage, offal, oil, tar, chemicals, and all other substances except sewage and industrial wastes.
- (f) Maintenance: The action required to prevent failure of the sewerage system and preserve its original function.
- (g) Material Change: Any deviation from the approved plans or specifications accompanying an application for which a permit has been issued under this Ordinance, that will affect capacity, flow or operation of a sewer, sewer system or connection to any sewer system.
- (h) Permittee:
  - Any municipality, municipal corporation, sanitary district, utility company, township government or any other governmental body; or
  - any municipality, municipal corporation, sanitary district, utility company, township government or any other governmental body jointly with any individual, individuals or corporation where application is made for installations on private property; or
  - 3. any individual, individuals, or corporation who owns property directly adjacent to any interceptor sewer of the Metropolitan Water Reclamation District of Greater Chicago, where direct connection to said interceptor is made or is contemplated by the owner of said property for the sole, exclusive and perpetual use of the owner of said property (and where the direct connection serves only that property immediately adjacent to said interceptor), who seeks permission to discharge sewage, industrial waste or other waste into facilities of the Metropolitan Water Reclamation District of Greater Chicago; or

MWRDGC Sewer Permit Ordinance

July, 1999

APPENDIX C. LEGACY SEWER PERMIT ORDINANCE AND MANUAL OF PROCEDURES FOR THE ADMINISTRATION OF THE SEWER PERMIT ORDINANCE

1

Page C-5

- 4. any individual, individuals or corporation who provides an acceptable sewage treatment plant for the sole, exclusive and perpetual use of the owner, of the property being served thereby, which discharges into any waters or interceptor sewer of the Metropolitan Water Reclamation District of Greater Chicago in conformity with the ordinances of the Metropolitan Water Reclamation District of Greater Chicago, the rules and regulations of the Illinois EPA Division of Water Pollution Control and the statutes of the State of Illinois; or
- 5. any responsible individual, individuals, or corporation (not otherwise qualified as permittee under the provisions of Section 2(h)2, 3 or 4 of the Sewer Permit Ordinance), upon presentation of satisfactory evidence of responsibility as determined by the Board of Commissioners, where construction of sewers or sewerage systems is contemplated to serve property owned by said individual, individuals, corporation, in an unincorporated area, and the contemplated construction is intended for the sole, exclusive and perpetual use of the owner; provided that said unincorporated area is outside the jurisdiction of a local sanitary district and outside the area of a public utility company certificated for such service, and the township government declines to execute the permit application and to assume the obligations of a joint permittee, as provided in Section 2(h)2 of the Sewer Permit Ordinance
- ( i.) Sewage: The water-carried human wastes or a combination of water-carried wastes from residences, business buildings, institutions and industrial establishments, together with such ground, surface, storm or other wastes as may be present.

#### Section 3. Minimum Engineering Standards of Design and Construction and Maintenance and Flood Control.

(a) In order to effect the intent and purposes of this Ordinance, it shall be the duty of the Board of Commissioners to establish appropriate written rules and regulations as to minimum engineering standards governing the design, construction and maintenance of sewers and sewerage systems within the territory of the District, including requirements as to types of materials, methods of installation, maximum permissible rates of infiltration and other engineering parameters.

(b) Effective January 1, 1972, no permits shall be issued for sewer construction in unsewered or separate sewered areas when construction of the facilities to be served by the proposed sewer would result in run-off in excess of that from its natural or undeveloped state, unless (1) the local government having jurisdiction over the area in which the construction is contemplated shall have adopted a storm water detention or flood control ordinance acceptable to the District. together with a drainage plan and time schedule for its implementation approved by the District, or (2) the run-off rate from the area be restricted to be no greater than that from its natural or undeveloped state and that detention space for the excess storm water be provided in accordance with the current Manual of Procedures of the District. Provision shall be made for proper maintenance of any such detention facility.

#### Section 4. Permit Required for Sewer Construction.

(a) It shall be unlawful for any person, corporation, sanitary district, school district or other entity to construct, maintain or operate any sewer, sewerage system or private treatment plant that has been planned or designed to discharge, either directly or indirectly, into any sewer, interceptor sewer, sewage treatment plant or other facility maintained and operated by the District, or into waters within the territory of the District, without first having obtained a permit in writing for the construction and operation of such sewer, sewerage system or private treatment plant, which permit shall have been duly approved and issued under the authority of the District, and according to the terms and provisions of this Ordinance.

(b) It shall be unlawful for any person or corporation to install a connection, addition, extension, opening or penetration of any kind into any sewer or interceptor sewer that discharges directly or indirectly into any

MWRDGC Sewer Permit Ordinance

July, 1999

APPENDIX C. LEGACY SEWER PERMIT ORDINANCE AND MANUAL OF PROCEDURES FOR THE ADMINISTRATION OF THE SEWER PERMIT ORDINANCE

2

Page C-6

sewer, interceptor sewer, sewage treatment plant or other facility maintained and operated by the District; or into waters within the territory of the District, without first having obtained the written permit required under Section 4(a) of this Ordinance.

(c) No permit shall be required for any connections, changes, or additions to or extensions of existing sewerage systems that receive or may receive only domestic or sanitary sewage:

- From any building to be devoted solely to residential use, which contains less than twenty-five dwelling units; or
- (2) From any building, the use of which will not involve the risk of introduction into the sewer system of industrial waste or other waste by accident, spillage or otherwise; provided, however, that it shall be a requirement of the District in the construction of such building that a control sanitary manhole shall be installed.

(d) The permit provided for in Section 4(a) of this Ordinance shall always be required for any proposed direct connection to any interceptor sewer or other facility owned or operated by the District.

(e) It shall be unlawful for the owner or occupant of any building for which a permit is not required hereunder to cause or permit a change of use of such building to a use for which a permit is required hereunder, without first having obtained the written permit required under Section 4(a) of this Ordinance.

#### Section 5. Sewer Permit Application and Processing Fees.

(a) Except as hereinafter provided, each sewer permit applicant shall pay to the District a sewer permit application and processing fee in accordance with the terms and conditions hereinafter set forth. These fees are subject to change on an annual basis.

(1.) A sewer permit application fee shall be remitted by an applicant with each permit application required to be made pursuant to this Ordinance. Said permit application fee shall be paid at the time of the filing of the sewer permit application, and no sewer permit shall be issued until all application and processing fees with respect thereto are paid in full.

(2.) The sewer permit application fee shall be computed on the basis of the following charges:

i. A <u>\$850.00</u> non-refundable permit application fee; or

ii. A \$500.00 non-refundable sewer connection authorization application fee; or

iii. A \$100.00 non-refundable notification and request for inspection (sewer replacement) fee; and

v. A <u>\$3,50</u> (three dollars fifty cents) for each foot of sanitary/combined sewer pipe included in the sewer permit application and any plans and specifications made a part hereof.

(Fees Amended at December 18, 1997 Board Meeting, effective January 1, 1998)

(3.) Exemptions:

i. Governmental agencies seeking to construct public works projects (where ownership and control of the project is reposed with the governmental agency), the cost of which is financed by the proceeds of ad valorem property taxation, user charges, special assessments, or municipal bonds shall be exempt from the fee provisions of this Ordinance;

ii. Municipalities and utility companies which apply for permits under this Ordinance to effect sewer rehabilitation work mandated by the District and The Illinois Environmental Protection Agency shall be exempted from the fee provisions of this Ordinance.

MWRDGC Sewer Permit Ordinance

3

July, 1999

- (4.) No refund or additional charges will be made with respect to the fees charged pursuant to this Ordinance if the final total fee, as determined from as-built plans for the project, varies by less than \$100.00 from the original total fee paid.
- (5.) In addition to the foregoing fees herein above established, a \$50.00 processing fee shall be paid for each set of revised plans, drawings, specifications or any other supplementary filings submitted to the District by the applicant or his representative subsequent to the issuance of the permit.

(b) Connection Impact Fees

The Permittee/Co-permittee for any permit project, within Cook County, except for publicly owned facilities performing a local governmental function or real estate tax-exempt facilities and which discharge solely sewage into its sewers which is (a) thereafter annexed to the District. or (b) located in a greater than 500-acre Tax Increment Financing (TIF) district, shall pay a Connection Impact Fee to the District at a time that such area or a portion thereof is the subject of a sewer permit application to the District. The Connection Impact Fee will be assessed at the following rates per acre:

Residential Land Use	Units/Acre	Fee/Acre	
Low Density and/or Medium Density	20 or less	\$3,750	
High Density	21 or more	\$6,000	
Other Land Use			
Commercial and/or Industrial	N/A	\$7,500	
For permit service areas in a greater than 500-acre TIF district only, a preliminary connection impact fee is computed by multiplying the acreage of each Permanent Index Number (PIN) in the permit service area			

by the appropriate unit fee set forth in the

table above. The preliminary connection

is equal to the number of years during the 12-year period immediately preceding the sewer permit application that real estate taxes for the District were **not paid** for that PIN in the permit service area, divided by twelve. The preliminary connection impact fee for each PIN in the permit service area is then multiplied by the adjustment factor, Each of the adjusted preliminary connection impact fees so computed is added together and the sum total is the Connection Impact Fee for the permit service area.

is multiplied by an adjustment factor which

Ten percent (10%) of the Connection Impact Fee will be paid to the District with the sewer permit application. Fifty percent (50%) of the Connection Impact Fee will be paid no later than the first to occur of substantial completion or one year after construction begins. The remaining 40% of the Connection Impact Fee will be paid to the District no later than the first to occur of Permittee/Co-permittee's Request for Final Inspection or two years after sewer construction begins.

(c) Tax Increment Financing (TIF) District Service Fees for Sewer Permits issued with respect to projects within a TIF district other than for publicly owned facilities performing a local governmental function or real estate tax-exempt facilities and which discharge solely sewage into its sewers, shall be paid to the District for the duration of the TIF district. The municipal Permittee shall pay to the District an annual service fee equal to the difference between the amount of real estate tax paid to the District on account of each Permanent Index Number (PIN) in the permit service area and the actual cost of providing sewage transport and disposal service to those PINs. The amount of service fee for each parcel of real estate in the permit service area shall be calculated by multiplying the current equalized assessed valuation for each PIN in the permit service area by the tax rate for the District for each reporting year and then multiplying that product by the Operation, Maintenance and Replacement Factor established by the District for that tax year (as required by the District's User Charge Ordinance). That amount is compared to the

MWRDGC Sewer Permit Ordinance

impact

July, 1999

APPENDIX C. LEGACY SEWER PERMIT ORDINANCE AND MANUAL OF PROCEDURES FOR THE ADMINISTRATION OF THE SEWER PERMIT ORDINANCE

fee

4

actual real estate tax receipts by the District for each PIN for that tax year. In the event the cost for providing actual sewage transport and disoosal service exceeds the actual tax receipts by the District for that PIN, the difference is the Tax Increment Financing District Service Fee. The municipal Permittee shall furnish a tabulation to the Chief Engineer by September 1<sup>th</sup> of each year that the TIE district is in effect which shall list all parcels in the permit service area by PIN for each permitted project. For each PIN shown, he following information, which will be subject to audit and confirmation by the District shall be provided:

- a) <u>The amount of real estate taxes actually</u> paid to the District by the Cook County <u>Treasurer for each reporting year for</u> each PIN in the permit service area.
- b) <u>The cost to the District for providing</u> sewage transport and disposal services to each PIN in the permit service area, using the formula set forth above.
- c) <u>The difference between a) and b)</u> above.
- <u>The TIF district service fee due to the</u> <u>District for that PIN. together with a total</u> <u>aggregate fee for that tax year for the</u> <u>permit service area.</u>

The TIF District Service Fee shown to be owed in the tabulation shall be remitted to the District by the Permittee with the tabulation.

(Adopted at the Board Meeting of May 7, 1998; Amended, Board Meeting of July 9, 1998; Amended, Board Meeting of November 5, 1998; Amended, Board Meeting of July 8, 1999)

#### Section 6. Plans and Specifications to be Submitted.

(a) All applications for permits required under Section 4 of this Ordinance shall be on forms prescribed by the District. Such applications shall be submitted to the General Superintendent, together with plans and specifications prepared by a licensed registered professional engineer, showing details of the proposed construction. The General Superintendent shall review the application, plans and specifications for the purpose of ascertaining whether or not they comply with the rules and regulations established under Section 3 of this Ordinance, and he may approve same and issue the permit, or he may reject such application, in which case he shall transmit to the applicant, within ten working days from the date of receipt of such application, a notice of such rejection, together with his written recommendations for such revisions and/or modifications as shall be required to meet with his approval, and no permit under Section 4 of this Ordinance shall be approved or issued without approval by the General Superintendent of the plans and specifications for the proposed construction. A copy of such approved plans and specifications shall be kept in the files of the District, and all construction performed under authority of the permit required under Section 4 of this Ordinance shall be done in strict compliance and conformity with such approved plans and specifications.

(b) In the event that it should be necessary or desirable to make material changes in the construction proposed under plans and specifications that have been approved as required under Section 6(a) of this Ordinance, revised plans and specifications shall be submitted, together with a written statement as to the reason for the proposed changes, and the General Superintendent may approve such revised plans and specifications, in which case he shall cause a supplemental written permit to be issued, or he may reject such revised plans and specifications on the same terms and in the same manner as is provided for such rejections under Section 6(a) of this Ordinance.

(c) All applications, plans and specifications shall be promptly reviewed, and the District shall, within ten working days of the receipt of each application, make written response to the applicant, or his agent, by approval, or by rejection, or by request for additional information.

(d) The rejection of any permit application shall be subject to reconsideration by the Board of Commissioners upon the written request of the applicant or his agent, made within twenty days of the receipt of such rejection, and the Board of Commissioners shall have twenty days from the receipt of

MWRDGC Sewer Permit Ordinance

5

July, 1999

such request for reconsideration, within which to act thereon and respond to the applicant in writing.

#### Section 7. Assignment of Permit.

No permit issued under Section 4 of this Ordinance may be assigned or transferred without the consent in writing of the General Superintendent, and any such assignment or transfer without said written consent shall be void and of no legal effect.

#### Section 8. Maintenance by the Permittee. —Bond Required in Certain Cases.

(a) It shall be the duty and responsibility of every permittee to whom a permit has been issued for the construction and operation of any facility or connection under Section 4 of this Ordinance to keep said facility or connection in a proper state of repair and maintenance after same has been completed and placed in operation and use.

(b) No permits shall be issued for the construction, extension, operation and maintenance of sewage treatment plants, oxidation pond, or other treatment facility unless accompanied by a bond with sufficient surety to assure proper construction, extension, operation and maintenance of any such treatment plant, oxidation pond, or other sewage treatment facility within the borders of the District, said bond to terminate upon connection of said sewage treatment plant, oxidation pond, or other sewage treatment facility to an intercepting sewer or treatment plant of the District; and it shall be one of the conditions for issuing a permit for the construction, extension, operation and maintenance of a sewage treatment plant, oxidation pond or other treatment facility, that the person, persons, partnership or corporation requesting said permit be required in its or their application to agree that it/they will provide any additional security required by the Board of Commissioners of the District for the life of the permit, to guarantee full and complete performance including the execution of any and all documents that may be required by the Board of Commissioners in support thereof; and said bond shall be approved as to form

and legality by the Law Department of the District; and as to engineering details by the Chief Engineer.

#### Section 9. Construction Specifications where Permit is not required.

All sewer connections from buildings where a permit is not required under the provisions of this Ordinance shall nevertheless conform to such minimum engineering standards as to design and construction and maintenance as are established by the General Superintendent to carry out the purposes of this Ordinance. Construction in flood hazard areas shall conform to all applicable, Federal, State and local flood plain requirements.

#### Section 10. Violations. Notice—Hearing— Recommendation—Order.

(a) Whenever it shall appear to the General Superintendent that a violation of any provision of this Ordinance may exist. including the fact that a permit required thereunder has not been issued, or that construction performed under authority of a duly issued permit does not comply with the conditions of such permit, or fails to conform with the plans and specifications that were approved in connection therewith, or that a sewer, sewerage system, treatment plant or facility or sewer connection is not being maintained and operated in accordance with the provisions of this Ordinance, the General Superintendent shall, as soon as practicable, notify the Permittee or whomsoever is responsible for the apparent violation to appear before the Board of Commissioners or its duly designated representative and show cause why he should not be found in violation of this Ordinance.

Such notice shall specify the time and place where a hearing will be held, and notice of such hearing shall be served personally or by registered or certified mail at least ten (10) working days before said hearing; and in the case of a municipality or a corporation such service shall be upon an officer or agent thereof. The Board of Commissioners may itself conduct the

MWRDGC Sewer Permit Ordinance

6

July, 1999

APPENDIX C. LEGACY SEWER PERMIT ORDINANCE AND MANUAL OF PROCEDURES FOR THE ADMINISTRATION OF THE SEWER PERMIT ORDINANCE

hearing and take evidence, or may designate any of its members or any officer or employee of the District or any other person:

(1) To issue in the name of the Board notices of hearings requesting the attendance and testimony of witnesses and the production of evidence relevant to any matter involved in any such hearings; and

(2) To take the evidence.

Thereafter the Board of Commissioners shall review said evidence and any recommendations which may be presented in connection therewith, and shall make such findings and issue such orders as it deems appropriate to the enforcement of compliance with the provisions of this Ordinance. Testimony taken at the hearing provided for herein shall be under oath and recorded stenographically, and the transcript so recorded must be made available to any member of the public or to the respondent or party to such hearing upon payment of the usual charges therefore.

(b) When the violation referred to in Section 10 (a) above does not appear to be clearly willful, and does not involve an emergency endangering the public health, the alleged violator shall be made aware of the violation prior to the show cause hearing so as to allow the alleged violator an opportunity to correct the violation and secure compliance with the provisions of this Ordinance and the terms and conditions of permits issued hereunder prior to the show cause hearing.

(c) With respect to violations of the Sewer Permit Ordinance cited after August 31, 1984, an inspection fee of \$100.00 shall be charged by the District for each on-site inspection made by the District to ascertain or confirm compliance by a violator hereunder with the construction, operation, and maintenance provisions of this Ordinance or permit issued pursuant to this Ordinance. Such inspection(s) shall be made when requested by a Permittee, or if no such request(s) is (are) made, then upon the compliance date established by an order of the Board of Commissioners, and thereafter as circumstances may reasonably require. After a hearing on an alleged violation the Board may, in addition to any fine imposed, order any person found to have committed a violation to reimburse the District for the costs of the hearing, including any expenses incurred for inspection, sampling, analysis, administrative costs, and court reporter and attorney fees.

Payment of the above-described costs shall be made by the violator within 30 days of its receipt of an invoice therefore prepared and transmitted by the District to the violator. Invoices issued hereunder which shall be in arrears for more than 30 days shall be subject to an additional late payment charge of 1 1/2% per month until paid.

#### Section 11. Penalties.

Whoever violates any provisions of this Ordinance, or any amendment hereafter adopted, or fails to comply with an order of the Board of Commissioners issued in accordance with the provisions of this Ordinance shall be fined not less than one hundred dollars (\$100.00) nor more than one thousand dollars (\$1,000.00). Each day's continuance of such violation or failure shall constitute a separate offense. The Attorney for the District shall take such action as he may deem necessary to enforce collection and payment of all penalties, to restrain violations of, and to compel compliance with, the provisions of this Ordinance, and with the conditions of any permit issued hereunder.

#### Section 12. Right to Repeal or Amend Ordinance.

The District reserves the right at any time, and from time to time, to repeal or amend this Ordinance or any provisions thereof; and all permits are issued subject to such right. Where conditions so warrant, the Board of Commissioners after a hearing may waive any of the requirements of this Ordinance and waive any other requirements imposed by rules and regulations adopted for the implementation of this Ordinance.

MWRDGC Sewer Permit Ordinance

7

July, 1999

#### Section 13. Sewage and Waste Control Ordinance; Pollution Control Board Rule and Regulations.

Any construction performed under a permit issued under the provisions of this Ordinance shall comply with the provisions of the District's 'Sewage and Waste Control Ordinance' and the rules and regulations of the Illinois Pollution Control Board, wherever the same are applicable.

#### Section 14. Construction Under Former Ordinances.

Construction under any permit issued prior to the effective date of this Ordinance shall be governed by the provisions of the ordinances in force at the time said permit was issued.

#### Section 15. Permits not Required in Municipalities 500,000 Population.

Nothing in this Ordinance shall be construed to require permits in municipalities having a population of over 500,000.

#### Section 16. Effect of Court Decisions.

If the provisions of any section of this Ordinance shall be declared unconstitutional or invalid by the final decision of any court of competent jurisdiction, the provision of the remaining paragraphs shall nevertheless continue in full force and effect.

#### Section 17. Effective Date.

This Ordinance became effective on the 1st day of January 1970. The last amendment became effective July 8, 1999.

8

July, 1999



METROPOLITAN WATER RECLAMATION DISTRICT OF GREATER CHICAGO

# MANUAL OF PROCEDURES FOR THE ADMINISTRATION OF THE SEWER PERMIT ORDINANCE

ENGINEERING DEPARTMENT LOCAL SEWER SYSTEMS SECTION

## METROPOLITAN WATER RECLAMATION DISTRICT OF GREATER CHICAGO 100 East Erie Street Chicago, Illinois 60611 (312) 751-5600

## BOARD OF COMMISSIONERS

# **OFFICERS**

Richard Lanyon, Executive Director Harold G. Downs, Treasurer Frederick Feldman, General Counsel Patrick Foley, Director of Personnel Osoth Jamjun, Director of Maintenance and Operations Louis Kollias, Director of Monitoring and Research Darlene A. LoCasio, Director of Procurement and Materials Management Keith Smith, Director of Information Technology Joseph P. Sobanski, Director of Engineering Jacqueline Torres, Director of Finance/Clerk

## AN ORDINANCE

The manual of Procedures is an Ordinance providing minimum Engineering Standards for the design, construction, operation and maintenance of sewers, sewerage systems, treatment facilities and sewer connections designed to discharge directly or indirectly into collection and treatment facilities of the Metropolitan Water Reclamation District of Greater Chicago, or into waters within its territory, supplementing the Sewer Permit Ordinance.

For information or questions about this Ordinance, call the Local Sewer Systems Section of the MWRDGC's Engineering Department.

Phone:	(312) 751-3260
Fax:	(312) 751-7957

Adopted September 3, 1970 Latest Amendment November 5, 1998

ü

# Foreword

The following pages of this Manual contain the design standards and the administrative requirements for the issuance of sewer permits and outline the procedures for permit application. The contents of this Manual have been formulated with the courteous assistance of a Blue Ribbon Committee representing a cross-section of concerned citizens, local governments, builders, contractors and consulting engineers, with a view towards facilitating the issuance of permits. It is hoped that this Manual will reach, and be used by as many hands as may be potentially involved in the preparation of the permit application and the other plans and documents related thereto. For if it does, it is our hope that it will properly serve the purposes it is intended for.

Let us assure you in this connection that the permit and all entries therein, together with the other information and documents related thereto, are individually designed to serve specific and related purposes in our overall responsibility for the protection of the health and welfare of the public. To be specific, the purposes served include: compliance of the project with the minimum design standards; prevention of pollution by controlling flows into the District systems, including flows into waters within the District; prevention of overflowing of the District interceptors and water reclamation plants; and, equally important, the assistance to the District in planning for the future to provide for flood control and to meet demands of population growth as reflected by new construction projects.

It is our sincere hope that this Manual will prove beneficial to you and that you will be generous in extending your cooperation and assistance so that, in turn, we will be able better to serve you and serve and protect the public.

111

## MANUAL OF PROCEDURES FOR THE ADMINISTRATION OF THE SEWER PERMIT ORDINANCE

## Table of Contents

## SECTION I-APPLICABLE RULES AND REGULATIONS

Article 1 PER	MIT REQUIREMENTS	
1-1	Purpose	1
1-2	Permit Requirements	1
1-3	Exemptions	1
1-4	Administrative Waivers	1
	Permittees	1
1-6	Joint Permittees	2
1-7	Permittees Under Previous Ordinance	
1-8	Definitions	2
Article 2 APP	LICABLE RULES AND REGULATIONS	
2-1	General	2
2-2	The Metropolitan Water Reclamation District of Greater Chicago	2
2-3	State of Illinois	
2-4	U. S. Department of Housing and Urban Development	3
2-5	Standard Specifications for Water and Sewer Mains	3
2-6	Recommended Standards for Sewage Works (Ten State Standards)	3
	SECTION II-DESIGN AND OTHER REQUIREMENTS	
Article 3 DES	IGN REQUIREMENTS	
Article 3 DES 3-1	IGN REQUIREMENTS Minimum Design Standards	3
3-1		
3-1 3-2 3-3	Minimum Design Standards Design Slopes Manholes, Drop Manholes	3
3-1 3-2 3-3	Minimum Design Standards Design Slopes	3 3 3
3-1 3-2 3-3 3-4 3-5	Minimum Design Standards Design Slopes Manholes, Drop Manholes Protection of Water Mains Materials	3 3 3 3
3-1 3-2 3-3 3-4 3-5 3-6	Minimum Design Standards Design Slopes Manholes, Drop Manholes Protection of Water Mains Materials Workmanship	3 3 3 3 4
3-1 3-2 3-3 3-4 3-5 3-6 3-7	Minimum Design Standards Design Slopes Manholes, Drop Manholes Protection of Water Mains Materials Workmanship Design Flow	3 3 3 4 4
3-1 3-2 3-3 3-4 3-5 3-6	Minimum Design Standards Design Slopes Manholes, Drop Manholes Protection of Water Mains Materials Workmanship	3 3 3 3 4
3-1 3-2 3-3 3-4 3-5 3-6 3-7 3-8 Article 4 SUP	Minimum Design Standards Design Slopes Manholes, Drop Manholes Protection of Water Mains Materials Workmanship Design Flow Curvilinear Sewer PLEMENTAL DESIGN REQUIREMENTS	3 3 3 4 4 4
3-1 3-2 3-3 3-4 3-5 3-6 3-7 3-8 Article 4 SUP 4-1	Minimum Design Standards Design Slopes Manholes, Drop Manholes Protection of Water Mains Materials Workmanship Design Flow Curvilinear Sewer PLEMENTAL DESIGN REQUIREMENTS Overhead Plumbing	3 3 3 4 4 4 5
3-1 3-2 3-3 3-4 3-5 3-6 3-7 3-8 Article 4 SUP	Minimum Design Standards Design Slopes Manholes, Drop Manholes Protection of Water Mains Materials Workmanship Design Flow Curvilinear Sewer PLEMENTAL DESIGN REQUIREMENTS Overhead Plumbing	3 3 3 4 4 4 5 5 5
3-1 3-2 3-3 3-4 3-5 3-6 3-7 3-8 Article 4 SUP 4-1 4-2 4-3	Minimum Design Standards Design Slopes Manholes, Drop Manholes Protection of Water Mains Materials Workmanship Design Flow Curvilinear Sewer PLEMENTAL DESIGN REQUIREMENTS Overhead Plumbing Datum Pipe Bedding	3 3 3 4 4 4 5 5 5 5
3-1 3-2 3-3 3-4 3-5 3-6 3-7 3-8 Article 4 SUP 4-1 4-2 4-3 4-4	Minimum Design Standards Design Slopes Manholes, Drop Manholes Protection of Water Mains Materials Workmanship Design Flow Curvilinear Sewer PLEMENTAL DESIGN REQUIREMENTS Overhead Plumbing Datum Pipe Bedding Building Service Sewer	3 3 3 4 4 4 5 5 5 5 5
3-1 3-2 3-3 3-4 3-5 3-6 3-7 3-8 Article 4 SUP 4-1 4-2 4-3	Minimum Design Standards Design Slopes Manholes, Drop Manholes Protection of Water Mains Materials Workmanship Design Flow Curvilinear Sewer PLEMENTAL DESIGN REQUIREMENTS Overhead Plumbing Datum Pipe Bedding Building Service Sewer Connection of Building Service Sewer to Sewer Main	3 3 3 4 4 4 5 5 5 5 6
3-1 3-2 3-3 3-4 3-5 3-6 3-7 3-8 Article 4 SUP 4-1 4-2 4-3 4-4	Minimum Design Standards Design Slopes Manholes, Drop Manholes Protection of Water Mains Materials Workmanship Design Flow Curvilinear Sewer PLEMENTAL DESIGN REQUIREMENTS Overhead Plumbing Datum Pipe Bedding Building Service Sewer	3 3 3 4 4 4 5 5 5 5 5

## iv

Article 5	CONSTRUCTION WITHIN THE FLOOD PLAIN	
5	5-1 Issuance of Permit	6
5	5-2 Minimum Requirements	6
5	5-3 Conformance with Floodplain	7
5	5-4 Floodplain Highwater elevation and Limits	7
5	5-5 Statutory Floodplain Requirements	7
Article 6	STORM WATERS	
6	6-1 Separation of Storm Waters and Sanitary Sewage	7
6	6-2 Combined Sewer Areas	8
6	6-3 Separate Sewer Areas	8
6	6-4 Storm Water Detention	9
e	6-5 Correction of Existing Deficiencies	11
	SECTION III- SUBMITTAL REQUIREMENTS	
Article 7	7 PROCEDURES FOR SUBMITTALS	
7	7-1 Documents to be Submitted	14
7	7-2 Consultation with the District	15
7	7-3 Plans	15
7	7-4 Project and Plan Titles	15
7	7-5 Specifications	15
7	7-6 Seals and Signatures	15
7	7-7 The Illinois Professional Engineering Act	15
7	7-8 Connection to Private Sewers	15
Article 8	BRESIDENTIAL AND NON-RESIDENTIAL PROJECTS	
8	8-1 Trunks and Laterals	15
8	8-2 Residential Multi-Family Buildings	16
8	8-3 Commercial Buildings	16

## SECTION IV- CONSTRUCTION, TESTING AND APPROVAL

17

17

## Article 9 CONSTRUCTION AND INSPECTION

Treatment Facilities

Lift Stations

8-5

8-6

9-1	Advance Notice	17
9-2	Conformance to Plans and Specifications	17
9-3	Construction Inspection	17
9-4	Record Drawings	18
Article 10 TE	STING AND APPROVAL	
10-1	Requirement for Testing	18
10-2	Request for Final Inspection	18
10-3	Construction without Advance Notice	18
10-4	Maximum Allowable Infiltration	18

v

## MANUAL OF PROCEDURES FOR THE ADMINISTRATION OF THE SEWER PERMIT ORDINANCE

## SECTION I-APPLICABLE RULES AND REGULATIONS

## Article 1. PERMIT REQUIREMENTS

1-1. Purpose. The "Manual of Procedures for the Administration of the Sewer Permit Ordinance", contained herein, is issued for the implementation, administration and enforcement of the provisions of The Sewer Permit Ordinance of the Metropolitan Water Reclamation District of Greater Chicago, hereinafter known as the "District".

The Engineer of Local Sewers is designated as the authorized representative of the General Superintendent to receive and review permit applications, to inspect and approve construction under the permit, and to investigate violations of the Ordinance.

1-2. Permit Requirements. Except as provided in Article 1-3, Exemptions, and Article 1-4, Waivers, permits are required for all construction of sewers and sewer facilities within the territorial boundaries of the District, whether such construction is on private or public property. A permit is also required for existing buildings when the use of the building changes to a use for which a permit is required. Unless the Ordinance contains clear language granting a specific exemption as indicated herein, the intent is that no exemption is granted. It is the responsibility of the General Superintendent to interpret, administer and enforce the Ordinance within the authority granted to him by the Board of Commissioners.

1-3. Exemptions. A building service sewer (See Article 4-4) constructed to serve a single building devoted solely for residential purposes and containing less than twenty-five (25) dwelling units is exempt from the sewer permit requirement. Any extension of said service sewer is a violation of the Ordinance.

Any sewer constructed in the public right-of-way or easement, except for crossing, is considered a lateral and is not exempt from the permit requirement, even though it may serve a single building containing less than twenty-five (25) dwelling units. Except as herein provided, all other construction requires a permit.

1-4. Administrative Waivers. Administrative Waivers for some non-residential buildings may be available to Permittees meeting specific requirements which minimize or eliminate industrial wastes.

1-5. Permittees. The District recognizes as Permittees the parties listed below as provided in Section 2(h) of the Ordinance. The Permittee is held responsible for compliance with the conditions of the permit.

- Any municipality, municipal corporation, sanitary district, utility company, township government or any other governmental body.
- b. Any municipality, municipal corporation, sanitary district, utility company, township government or any other governmental body jointly with any individual, individuals or corporation where application is made for installations on private property.

MWRD Manual of Procedures for the Administration of the Sewer Permit Ordinance July, 1999

APPENDIX C. LEGACY SEWER PERMIT ORDINANCE AND MANUAL OF PROCEDURES FOR THE ADMINISTRATION OF THE SEWER PERMIT ORDINANCE

- c. Any individual, individuals, or corporation who owns property directly adjacent to an interceptor sewer of the District, where direct connection to said interceptor is made or is contemplated by the owner of said property for the sole, exclusive and perpetual use of the owner of said property (and where the direct connection serves only that property immediately adjacent to said interceptor), who seeks permission to discharge sewage, industrial waste or other waste into facilities of the District.
- d. Any individual, individuals or corporation who provides an acceptable sewage treatment plant for the sole, exclusive and perpetual use of the owner of the property being served thereby, which discharges into any waters or interceptor sewer of the District in conformity with the Ordinances of the District, the Rules and Regulations of the Illinois Pollution Control Board, the Illinois Environmental Protection Agency, and the Statutes of the State of Illinois.
- e. Any responsible individual, individuals, or corporation, (not otherwise qualified as permittee under the provisions of Section 2(H)2, 3 or 4 of the Sewer Permit Ordinance), upon presentation of satisfactory evidence of responsibility as determined by the Board of Commissioners, where construction of sewers or sewerage systems is contemplated to serve property owned by said individual, individuals, or corporation, in an unincorporated area, and the contemplated construction is intended for the sole, exclusive and perpetual use of the owner; provided that said unincorporated area is outside the jurisdiction of a local sanitary district and outside the area of a public utility company certificated for such service, and the township government declines to execute the permit application and to assume the obligations of a joint permittee, as provided in Section 2(H)2 of the Sewer Permit Ordinance.

1-6. Joint Permittees. In addition to those cases where the requirement for joint permittee is mandatory under the Ordinance, permits may be issued to joint permittees if so requested by the local governmental body having jurisdiction.

1-7 Permittees Under Previous Ordinance. Nothing contained in Article 1-4 shall operate to annul permits previously issued for the construction of sewers under the Ordinance then in effect, except that in unincorporated areas where a permit had been issued to an individual owner as Permittee, if said owner/Permittee shall abandon, or transfer the ownership of, the sewer system constructed under a permit and the area served becomes subsequently incorporated or is annexed to a duly constituted local government, sanitary district or utility company, the local authority assuming jurisdiction over the area shall thereby become the Permittee for said system and shall thereafter be responsible for the proper maintenance and operation of the system.

1-8. Definitions. For the purposes of the District, the following definitions shall apply:

- a. "Sewage" means water-carried human wastes or a combination of water-carried wastes from residences, business buildings, institutions and industrial establishment, together with such ground, surface, storm or other wastes as may be present.
- b. "Industrial Waste" means the solids, liquids or gaseous waste resulting from any industrial, manufacturing, trade or business process or from the development, recovery or processing of natural resources.
- c. "Other Wastes" means all decayed wood, sawdust, shavings, bark, lime, refuse, ashes, garbage, offal, tar, chemicals and other substances except sewage and industrial wastes.
- "Maintenance" means keeping the sewer lines, sewer systems, sewer facilities or sewage works and structures in satisfactory working condition and good state of repair,

MWRD Manual of Procedures for the Administration of the Sewer Permit Ordinance July, 1999

APPENDIX C. LEGACY SEWER PERMIT ORDINANCE AND MANUAL OF PROCEDURES FOR THE ADMINISTRATION OF THE SEWER PERMIT ORDINANCE

(including but not limited to preventing any obstructions or extraneous materials or flows from entering said facilities, protecting said facilities from any damage, and keeping same free from defects or malfunctions), and making necessary and taking provisions necessary precautions to assure that said sewer facilities are at all times capable of satisfactorily performing the services, and adequately discharging the functions and producing the final results and purposes said facilities are intended to perform. discharge or produce.

## Article 2. APPLICABLE RULES AND REGULATIONS

2-1. General. The most current copy of the rules, regulations, ordinances and policies listed below which are issued by the authorities indicated are incorporated herein by reference.

#### 2-2. The Metropolitan Water Reclamation District of Greater Chicago.

a. The Sewer Permit Ordinance.

b. The Sewage and Waste Control Ordinance.

c. The rules, regulations, resolutions, policies, directives and instructions that may be adopted or issued from time to time by the Board of Commissioners.

- The administrative procedures or directives issued by the General Superintendent.
- 2-3. State of Illinois, Title 35, Illinois Administrative Code.
- Pollution Control Board Technical releases and other applicable rules and regulations issued.
- b. The "Illinois Recommended Standards for Sewage Works" (Part 370).
- 2-4. U.S. Department of Housing and Urban Development.
- Minimum Design Standards for Community Sewage System.
- 2-5. Standard Specifications for Water and Sewer Main Construction in Illinois.
- 2-6. Recommended Standards for Sewage Works; (Ten State Standards)

The standards under Article 2-4, 2-5 and 2-6 are incorporated only to the extent that they are not in conflict with the above requirements or with any other provisions in this Manual.

### SECTION II - DESIGN AND OTHER REQUIREMENTS

#### Article 3. DESIGN REQUIREMENTS.

3-1. Minimum Design Standards. All design and construction of sewers and sewer systems within the territorial boundaries of the District shall be governed by the minimum standards contained in the rules and regulations incorporated under Article 2 above, as supplemented by the provisions outlined herein.

All sewer systems, whether private or public, and whether constructed on private or public property, including sewer construction exempted from the permit requirement, shall

MWRD Manual of Procedures for the Administration of the Sewer Permit Ordinance July, 1999

APPENDIX C. LEGACY SEWER PERMIT ORDINANCE AND MANUAL OF PROCEDURES FOR THE ADMINISTRATION OF THE SEWER PERMIT ORDINANCE

conform to the design standards and other requirements contained herein.

3-2. Design Slopes. Minimum and maximum slopes are tabulated below. The slopes are those that produce minimum and maximum velocities of 2.0 fps and 15.0 fps based on Kutter's Formula, with "n" equal 0.013, and the pipe flowing full, as provided in the rules and regulations of the Illinois Pollution Control Board.

Sewer Size- Inches	Minimum Slope Percent	Maximum Slope Percent
6	1.00	33.0
(Service Sewers)		
8	0.40	22.0
10	0.28	15.0
12	0.22	11.0
14	0.17	9.0
15	0.15	8.3
16	0.14	7.8
18	0.12	6.5
21	0.10	5.1
24	0.08	4.2

3-3. Manholes, Drop Manholes. An exterior drop pipe should be provided for a sewer entering a manhole at an elevation of 24 inches or more above the manhole invert. as provided in the State of Illinois Title 35, Part 370. The minimum diameter of any manhole shall be 48 inches. The diameter of the drop pipe shall preferably be larger than, or of the same diameter as, the entering sewer. The minimum diameter of the drop pipe shall not be smaller than the diameter of the entering sewer by more than two nominal diameters (e.g. for 12", 15" and 18" entering sewer, the drop shall be 8", 10" and 12" respectively), provided that the minimum diameter of the drop pipe shall not be less than 8". If a smaller drop is desired, design calculations and configurations shall be submitted for review and approval. The drop pipe shall be encased in concrete. The flow channel through manholes shall be made to conform in shape and slope to that of the sewers. A bench shall be provided which shall have a minimum slope of two (2) inches per foot.

3-4. Protection of Water Mains. Water mains shall be protected in accordance with the requirements of the State of Illinois Recommended Standards for Sewage Works (Title 35 Part 370). Where a sewer main lateral or building service sewer crosses a water main, a minimum vertical separation of 18" shall be provided between the top of the lower pipe and the bottom of the upper pipe. Where the 18" vertical separation is not provided, the sewer shall be designed and constructed of pipe equal to water pipe or shall be encased in concrete for a minimum distance of 10 feet on each side of the water main.

3-5. Materials. All materials shall conform to the applicable ASTM, ASA or other national or accepted standards. When the materials indicated below are specified by the design engineer, the materials and the joints for pipe made of that material shall conform to the specifications shown, for sanitary sewer work in separate areas and for all sewer work in combined areas:

	Material	Pipe Spec.	Joint Spec.
a.	Vitrified Clay Pipe Standard Strength Extra Strength	ASTM C-700 ASTM C-700	ASTM C-425 ASTM C-425
b.	Concrete Sewer Pipe	ASTM C-14	ASTM C-443
с	Reinforced Concrete		

MWRD Manual of Procedures for the Administration of the Sewer Permit Ordinance July, 1999
7

APPENDIX C. LEGACY SEWER PERMIT ORDINANCE AND MANUAL OF PROCEDURES FOR THE ADMINISTRATION OF THE SEWER PERMIT ORDINANCE

	Sewer Pipe	ASTM C-76	ASTM C-443
d.	Asbestos Cement Pipe	ASTM C-428	ASTM D-1869
e.	Truss Pipe		
	Solid wall 6 * Dia. SDR 35	ASTM D-2751	ASTM D-2751
	Truss Wall 8" to 15" Dia.	ASTM D2680	ASTM D-3212
			ASTM D-2680
f.	Cast Iron Soil Pipe	ASTM A-74	ASTM C-564
g.	Ductile Iron Pipe	ANSI A21.51	ANSI A21.11
h.	Polyvinyl Chloride (PVC) Pipe		
	6" to 15" Dia. SDR 35	ASTM D-3034	ASTM D-2855
			ASTM D-3212
	18" to 27" Dia. F/dy=46	ASTM F-679	ASTM D-2855
			ASTM D-3212

Nothing contained in this Article shall be interpreted to mean nor imply an endorsement by the District of any material over another, nor an opinion by the District regarding the equality or superiority of the performance qualities of any of the materials.

3-6. Workmanship. As a minimum requirement all sewer pipes shall be laid in accordance with the applicable ASTM specification. The specifications for the construction of any sewers within the District shall not be less stringent than the latest version of the "Standard Specifications for Water and Sewer Main Construction in Illinois," adopted by a joint committee of the Illinois Society of Professional Engineers, Consulting Engineers Council of Illinois, Illinois Municipal League and The Associated General Contractors of Illinois. A copy of said specifications mentioned.

3-7. Design Flow. Average design flow for sanitary sewer shall be 100 gpcpd. Maximum design flow for sanitary sewer lines shall be determined by one of the equations indicated below; provided, however, that the maximum design flow for sewer laterals need not exceed 400 gpcpd and the maximum design flow for sewer mains and trunks shall not be less than 250 gpcpd.

Equation 1. Q = 
$$\frac{500}{\sqrt{p}}$$
  
Equation 2. Q =  $100(1 + \frac{11}{1+\sqrt{p}})$ 

Q = Maximum design flow, gpcpd P = Population in thousands

3-8. Curvilinear Sewer. Available information based on field data falls short of providing conclusive evidence in support of the practice of curvilinear alignment for sewers 24" or less in diameter. Where local governments elect to permit the construction of curvilinear sewer, it is mandatory that available maintenance equipment be evaluated and proper equipment acquired.

When permitted by the local government, construction of sewers 24" or less in diameter on curvilinear alignment shall be subject to the following criteria.

 Alignment: Alignment shall follow the general alignment of the street. Curvilinear sewer alignment shall be limited to curved street areas.

b. Curvature: Only simple curves may be used.

- c. Radius: Minimum radius shall be no less than 200 feet.
- d. Minimum Slope: The minimum slope shall be that which produces a minimum velocity of 2.0 fps. (Hydraulics of curvilinear alignment to be taken into account.)

MWRD Manual of Procedures for the Administration of the Sewer Permit Ordinance July, 1999

- e. Manhole Location: Manholes are required at the point of beginning and at the end of the curve and at the point of inflection. (PC, PT and PRC).
- f. Deflection: Deflection of pipe shall not exceed the maximum deflection recommended by the joint manufacturer. The deflections shall be uniform and the finished installation shall follow a smooth curve.

#### Article 4. SUPPLEMENTAL DESIGN REQUIREMENTS.

4-1. Overhead Plumbing. After December 31, 1970, all new buildings with basements, floors, rooms or occupancy areas below ground level at the building site and served by a public or private sewer system, shall have overhead plumbing. No permit application will be accepted, nor any permits issued after December 31, 1970, to any municipality or local government unless said municipality or local government shall have adopted an ordinance requiring overhead plumbing, and a copy of said ordinance shall have been filed with the District, or that the permittee and/or co-permittee shall agree to comply with the requirements of this Article.

4-2. Datum. The datum shall be indicated on the plans submitted. All plans shall preferably be based on the Chicago City Datum which is established as: 0.00C.C.D=579.48 ft. above Mean Sea Level (1929 Adjustment) or 579.88 ft. above Mean Tide New York. If any other datum is used, a conversion equation shall be shown on the plans to relate the datum used to the Chicago City Datum.

4-3. Pipe Bedding. Bedding, other than concrete embedment, shall consist of gravel, crushed gravel, crushed stone or crushed slag, 1/4" to 1" in size. As a minimum, the

material shall conform to the requirements of Article 704.01 of the "Standard Specifications for Road and Bridge Construction," of the State of Illinois or ASTM C-33. The gradation shall conform to gradation CA 11 or CA 13 of the Illinois Standard Specifications or to ASTM Gradation No. 67. The pipe shall be laid so that it will be uniformly supported and the entire length of the pipe barrel will have full bearing. No blocking of any kind shall be used to adjust the pipe to grade except when used with embedment concrete. Bedding shall be required for all sewer construction. except ductile iron pipe, and shall be of a thickness equal to 1 /4th of the outside diameter of the sewer pipe with a maximum required thickness of eight inches (8") but shall not be less than four inches (4"). Where polyvinyl chloride (PVC) pipe is specified, the backfill material to a level two inches (2") over the top of the pipe shall be of the same material as the bedding material specified above and shall be carefully placed so as to completely fill the space under and around the pipe, in eight inch layers, loose measurement, and compacted to the satisfaction of the Inspection Engineer named in the permit.

Where unsuitable material is encountered at the grade established, all such unsuitable soil shall be removed under the pipe and for the width of the trench, and shall be replaced with well compacted bedding material, to the satisfaction of the Inspection Engineer named in the Permit.

Where rock is encountered, it shall be removed below grade and replaced with a cushion of well compacted bedding material having a thickness under the pipe of not less than eight inches (8") for all types of pipe including ductile iron pipe.

4-4. Building Service Sewer. Building service sewer is defined as a sewer pipe

MWRD Manual of Procedures for the Administration of the Sewer Permit Ordinance July, 1999

APPENDIX C. LEGACY SEWER PERMIT ORDINANCE AND MANUAL OF PROCEDURES FOR THE ADMINISTRATION OF THE SEWER PERMIT ORDINANCE

receiving flow from a single building and connecting to a sewer main or lateral, and constructed on private property, except for street crossing. The maximum length of a building service sewer shall preferably be 120 ft. and shall not exceed 150 ft. If the length is exceeded an intermediate manhole shall be built. A manhole or clean-out shall also be installed every 150 ft. When the building service sewer connects to a sewer lateral of a size not larger than the size of the service sewer, a manhole shall be built at the point of connection. The minimum slope of the service line shall be one percent (1%).

Minimum design standards, and other requirements hereof, governing materials, joints, infiltration, workmanship and maintenance for sewer mains and laterals shall also apply to building service sewers. Horizontal and vertical alignment of the service sewer shall be uniform and shall follow a straight line alignment. There shall be no dips in the grade or fall of the line. Turns or bends required for the riser, if any, necessary to connect to the sewer wye or tee, shall be made with standard bends.

In those instances where the building service sewer is partially constructed from the sewer lateral or main to a point other than the building to be served, the pipe shall be tightly plugged using a manufactured plug. The plug shall be pre-wired by the manufacturer so that it can be firmly secured in place.

4-5. Connection of Building Service Sewers to Sewer Mains. Building service sewer shall generally enter the sewer main or lateral by way of an existing wye or tee. In the event of absence of the wye or tee, the connection to the sewer main or lateral shall be made by one of the methods indicated below. If another method is desired, a detail shall be submitted for review and approval by the District before the connection is made. Indiscriminate breaking of the sewer main pipe is not allowed.

- a. Installation of a manhole.
- b. Circular saw-cut of sewer main by proper tools ("Shewer-Tap" machine or similar), and proper installation of hub wye saddle or hub tee saddle, in accordance with manufacturer's recommendations.
- c. Remove an entire section of pipe and replace with a wye or tee branch section. Pipe section shall be removed by breaking only the top of one bell. After the wye or tee branch is inserted, concrete shall be placed over the broken area to a minimum thickness of four inches (4") and to a dimension of eight inches (8") in all directions.
- d. Using pipe cutter, neatly and accurately cut out desired length of pipe for insertion of proper fitting. Use "Band-Seal" couplings, or similar couplings, and shear rings and clamps to fasten the inserted fitting and hold it firmly in place. Follow manufacturer's recommendations for the installation.

4-6. Inspection Manholes. An inspection manhole having a minimum diameter of 48" is required for all commercial and industrial buildings. The manhole shall be constructed on the building service sewer before it connects to the sewer main, and preferably shall not be closer than five (5) ft. to the building. There shall be no flow into the inspection manhole except flow from the building or buildings for which the inspection manhole is intended. Manholes constructed on public sewer, or on sewers receiving other flows are not considered inspection manholes.

4-7. Sound Engineering Practice. The design and supplementary design requirements contained herein do not

MWRD Manual of Procedures for the Administration of the Sewer Permit Ordinance July, 1999 10

APPENDIX C. LEGACY SEWER PERMIT ORDINANCE AND MANUAL OF PROCEDURES FOR THE ADMINISTRATION OF THE SEWER PERMIT ORDINANCE

replace and are not a substitute for sound engineering practice nor the professional ability and judgement of the design engineer.

#### Article 5. CONSTRUCTION WITHIN THE FLOODPLAIN

5-1. Issuance of Permit. No permit will be issued for sewer construction within any municipality lying totally or partially within a floodplain, unless the municipality shall have adopted a Floodplain Ordinance which has been filed with and approved by the District as to minimum requirements for the protection of the health and welfare of the public.

5-2. Minimum Requirements. Floodplain Ordinances adopted by the municipality shall include the following minimum requirements.

- a. Elevations and Limits. Highwater elevations and limits of floodplain shall be established by the Ordinance based on the 100-year flood, as determined by the most recent and best available data listed in Article 5-4 below. If the 100-year flood information is not available, the regulatory base flood shall be the flood of record. When data of higher order becomes available, data of lower order shall not be used for regulatory purposes.
- b. Building Openings. A door sill, window sill, top of foundation, or the bottom of any other opening in the outer walls of a building or structure shall be constructed at an elevation not lower than 12"above the established highwater elevation of the 100-year flood and not lower than 12" above the highwater elevation of the flood of record, if the 100-year flood information is not available.

- c. Overhead Sewers. When the building wall encloses open space that is below the base flood elevation, gravity storm and sanitary sewer connections are specifically prohibited and overhead sewers are required for the sanitary connections and sumps for the storm sewer connections.
- d. Existing Buildings. Existing buildings to be connected into a proposed sewer system within a floodplain must have sanitary connections designed to protect the sewer system from flooding.
- e. Floodways. Adequate flood channel provisions should be provided. The width of the floodway should be determined in the field and should be protected from encroachment by the zoning ordinance and by the use of building setbacks. Floodway easements should be provided which permit necessary public channel maintenance and improvement work.
- f. Floodproofing. That part of the structure constructed within floodplain areas below the highwater elevation must be floodproofed. The design must include measure to cope with sewer backup, groundwater seepage, and hydrostatic pressure.
- g. Sanitary Manholes. All sanitary sewer manholes constructed in the floodplain must be provided with watertight, lock-type covers, or the rims must be raised to an elevation not lower than 12" above the highwater elevation.

5-3. Conformance with Floodplain Ordinance. All projects constructed within a floodplain area shall conform to the requirements of the floodplain ordinance adopted by the local government having jurisdiction over the area in which the project

MWRD Manual of Procedures for the Administration of the Sewer Permit Ordinance July, 1999 11

APPENDIX C. LEGACY SEWER PERMIT ORDINANCE AND MANUAL OF PROCEDURES FOR THE ADMINISTRATION OF THE SEWER PERMIT ORDINANCE

is located. The portion of the project lying within the floodplain shall be delineated and the limits of the floodplain shall be clearly indicated on the overall plans submitted to the District as part of the permit application.

5-4. Floodplain Highwater Elevation and Limits. In reviewing submittals for sewer permits, the District will base its review on the highwater elevations and limits of the 100-year flood as established by the most recent and best available data. If the 100-year flood information is not available, the review will be based on the flood of record data. The data which will be used by the District is listed below in descending order of overall accuracy, completeness, and currentness. When data of higher order becomes available, data of lower order will not be used.

- HUD Flood Insurance Studies (FIS), if certified by Illinois Department of Transportation, Division of Water Resources (IDOT-DWR).
- (2) IDOT-DWR Regulatory Floodplain Maps and Profiles.
- (3) Soil Conservation Service-Metropolitan Water Reclamation District of Greater Chicago (SCSMWRDGC) Floodwater Management Plans, using the "without project" data shown therein.
- (4) Other detailed 100-year flood studies, if certified by IDOT-DWR.
- (5) HUD Flood Hazard Boundary Maps (FHBM) and Approximate FIS Data.
- (6) USGS Maps of Flood-prone Areas.
- (7) USGS-NIPC Hydrologic Investigation Atlases (Floods of Record).

When either the HUD Flood Hazard Boundary Maps or the USGS Maps of Flood-prone Areas are used to determine the limits of the floodplain, then regulatory highwater elevations shall be those of the flood of record.

5-5. Statutory Floodplain Requirements. All construction in the floodplain must meet the requirements of the Rules and Regulations issued by the Illinois Department of Transportation. Division of Water Resources, pursuant to "An Act in Relation to the Regulation of the Rivers, Lakes, and Streams of Illinois" as amended. For any construction within the floodplain, the Illinois Department of Transportation permit for such construction or, in the alternative, a written statement from the Illinois Department of Transportation that no permit is required shall be submitted to the District prior to the issuance of a District permit.

## Article 6. STORM WATERS.

6-1. Separation of Storm Waters and Sanitary Sewage. Except as provided in Article 6-2 below, all new sewer construction shall provide two separate and distinct sewer systems as follows:

- a. Storm Sewer Systems. The system shall be for the collection and conveyance of surface run-off and other storm waters. All storm waters shall be collected and conveyed in a pipe or ditch system to the point of discharge in the receiving natural or man-made stream or drainage ditch. No storm waters shall be allowed to enter the sanitary sewer systems except that in "Combined Sewer Areas" only, the storm waters are allowed to be discharged into the District interceptors.
- MWRD Manual of Procedures for the Administration of the Sewer Permit Ordinance July, 1999 12

b. Sanitary Sewer Systems. The system shall be for the collection and conveyance of sanitary sewage consisting of domestic and other water-borne wastes. All sanitary sewage shall be collected and conveyed in a pipe system to the point of discharge into an existing sanitary sewage system, District interceptor or treatment plant. No sanitary sewage shall be allowed to enter any storm sewer system or discharge onto the ground or into receiving streams, without first having been treated.

6-2. Combined Sewer Areas. In areas designated as "Combined Sewer Areas" on the District maps, the following requirements shall apply:

- Separation. Complete separation of sewers shall be provided within the property lines.
- b. Detention. Detention shall be provided and/or permanent constrictions shall be built on the storm sewer system to control the flow into the existing combined system in accordance with the requirements of the local government.
- c. Down-Spouts. All down-spouts or roof drains shall discharge onto the ground or be connected to the storm or combined sewer. No down-spouts or roof drains shall be connected to the sanitary sewers.
- d. Footing Drains. Footing drains shall be connected to sump pumps, and discharge shall be made into storm sewers, combined sewers or drainage ditches. No footing drains or drainage tile shall be connected to the sanitary sewer. After December 31, 1970 all new construction shall conform to the requirements of this paragraph. No permit application will be accepted, nor

any permits issued after December 31, 1970 to any municipality or local government unless said municipality or local government shall have adopted an ordinance reflecting the requirements of this paragraph and a copy of said ordinance shall have been filed with the District, or that the permittee and/or co-permittee shall agree to comply with the requirements of this Article.

- e. Floor Drains. Floor drains in basements shall be connected to sump pumps and discharged to the sanitary or combined sewers.
- f. Sump Pumps. Sump pumps installed to receive and discharge ground waters or other storm waters shall be connected to the storm or combined sewers or discharge into a drainage ditch. Sump pumps installed to receive and discharge floor drain flow or other sanitary sewage shall be connected to the sanitary or combined sewers. A sump pump shall be used for one function only, either the discharge of storm waters or the discharge of sanitary sewage.

6-3. Separate Sewer Areas. In areas served by separate sewer systems, the following requirements shall apply:

- a. Down Spouts. All down-spouts or roof drains shall discharge onto the ground or be connected to storm sewer. No down-spouts or roof drains shall be connected to the sanitary sewers.
- b. Footing Drains. Footing drains shall be connected to sump pumps, and discharge shall be made into storm sewers or drainage ditches. No footing drains or drainage tile shall be connected to the sanitary sewer. After December 31, 1970, all new construction shall conform

MWRD Manual of Procedures for the Administration of the Sewer Permit Ordinance July, 1999 13

APPENDIX C. LEGACY SEWER PERMIT ORDINANCE AND MANUAL OF PROCEDURES FOR THE ADMINISTRATION OF THE SEWER PERMIT ORDINANCE

to the requirements of this paragraph. No permit application will be accepted, nor any permits issued after December 31, 1970, to any municipality or local government unless said municipality or local government shall have adopted an ordinance reflecting the requirements of this paragraph and a copy of said ordinance shall have been filed with the District, or that the permittee and/or co-permittee shall agree to comply with the requirements of this Article.

- c. Floor Drains. Floor drains in basements shall be connected to sump pumps and discharged to the sanitary sewers.
- d. Sump Pumps. Sump pumps installed to receive and discharge ground waters or other storm waters shall be connected to the storm sewer or discharge into a drainage ditch. Sump pumps installed to receive and discharge floor drain flow or other sanitary sewage shall be connected to the sanitary sewers. A sump pump shall be used for one function only, either the discharge of storm waters or the discharge of sanitary sewage.
- e. Completion of Storm Sewer System. The construction of the proposed storm sewer system shall be completed before the sanitary sewer system is put in service. When compliance with this requirement may cause an undue hardship to the Permittee, the Permittee shall so notify the District and the District may waive this requirement if the conditions so warrant.
- f. Window Well and Area-Way Drains. No window well or area-way drains shall be connected to the sanitary sewer.
- 6.4 Storm Water Detention in Unsewered and Separate Sewered Areas.

a. General. It is recognized that the receiving streams within the District do not have the capacity to receive and convey the increased storm water runoff resulting from rapid urbanization occurring in many areas. These receiving streams are subject to frequent flooding which results in a growing rate of property damage.

It is the intent of Section 3(B) of the Sewer Permit Ordinance to encourage local governments and developers to jointly participate in providing detention storage to eliminate the excessive runoff during heavy storm periods. Where impervious areas are planned or contemplated, it is the intent that detention be provided as required by the provisions hereinafter set forth. It is proposed that well maintained landscaped areas would be provided to act jointly as detention reservoirs and recreation facilities or aesthetic focal points in new village parks, either in incorporated or unincorporated areas, forest preserve areas, county parks, housing developments, shopping centers, industrial parks, etc. Other control methods to regulate the rate of storm water discharge which would be acceptable include detention on flat roofs, parking lots, streets, lawns, underground storage, oversized storm sewers with restricted outlets, etc.

It is recognized that in order to better serve the long-range interests of the local communities and the Metropolitan area, comprehensive basin-wide planning for flood control should be formulated, adopted and implemented. Comprehensive planning is far more beneficial than the proliferation of small, on-site detention areas, although on-site detention does provide protection and is acceptable for compliance with this Ordinance. The District may be called upon by the local governments to render advisory, technical and other assistance for the

#### MWRD Manual of Procedures for the Administration of the Sewer Permit Ordinance July, 1999 14

formulation and implementation of a drainage plan.

b. Requirements. Pursuant to the provisions of Section 3(B) of the Sewer Permit Ordinance, a sewer permit will not be issued after January 1, 1972, unless (1) The permittee (governmental body) has adopted a Storm Water Detention or Flood Control Ordinance acceptable to the District, and has on file with the District, an approved drainage plan and schedule for its implementation, or (2) The permittee or co-permittee provide detention of storm water runoff as set forth in the following criteria.

(1) Allowable Release Rate. The release rate of storm water from all developments requiring detention shall not exceed the storm water runoff from the area in its natural undeveloped state.

Because of the flat conditions of the land in this area, channel configurations cut by nature are generally unable to handle the runoff from high intensity rainfalls and results in flood plain storage or spreading of runoff over the land areas during the larger storm periods. In order not to increase the runoff from such areas after development, the release rate must be limited to the carrying capacity of these natural channels.

The District will accept the release rate of not greater than that calculated from a storm of three (3) year frequency with a runoff rate coefficient of 0.15, unless the applicant can show by his detail calculations, which are acceptable to the District, that the discharge rate of the natural outlet channel serving the area is greater.

- (2) Bypass. Drainage systems shall have adequate capacity to bypass through the development the flow from all upstream areas for a storm of design frequency assuming that the land is in a fully developed state under present zoning or zoning proposed under а Comprehensive Plan. The bypass flow rate shall be computed utilizing a runoff coefficient of not less than 0.35. An allowance will be made for upstream detention when such upstream detention and release rate has previously been approved by the District and that evidence of its construction can be shown.
- (3) Design Storm. The live detention storage to be provided will be calculated on the basis of the 100-year frequency rainfall as published by the U.S. Weather Bureau for this area. The detention volume required will be that necessary to handle the runoff of a 100-year rainfall, for any and all durations, for the fully developed drainage area tributary to the reservoir, less that volume discharged during the same duration at the approved release rate.

c. Exemptions. Under the provisions of this article, storm water detention facilities meeting the criteria and requirements established herein are not required by the District for the following projects, provided that the available outlet capacity is adequate as determined by the Municipal Engineer. If the outlet capacity is not adequate, then detention as determined by the Municipal Engineer will be required to store that portion of the runoff exceeding the outlet capacity.

- Real estate developments occupied or operational prior to January 1, 1972. If redevelopment, thereof in whole or in
- MWRD Manual of Procedures for the Administration of the Sewer Permit Ordinance July, 1999 15

APPENDIX C. LEGACY SEWER PERMIT ORDINANCE AND MANUAL OF PROCEDURES FOR THE ADMINISTRATION OF THE SEWER PERMIT ORDINANCE

part, subsequently occurs, the exemption shall cease. Redevelopment occurs when a permit application is made to the District for a new sanitary sewer in the original development area. Redevelopment requires storm water detention for the entire original development area.

(Amended at the Board Meeting of November 5, 1998)

- (2) Non-residential projects having a total area of less than five acres.
- (3) Residential non-single family projects having a total area of less than five acres.
- (4) Residential single-family projects having a total area of less than ten acres.
- d. Special Provisions:
- Multiple Outlets. In order to eliminate small multiple outlets, generally designs requiring a release pipe of less than four (4) inches in diameter are not acceptable.

(2) Affidavit of Disclosure of Property Interest.

(a) As part of the submittal documents, for projects in the separate sewered areas, the owner of the property upon which the project (for which the permit application is made) is located, shall furnish in all instances an Affidavit of Disclosure Property Interest stating the aggregate total area of said property and all other lands contiguous to said property in which the owner holds an interest. The applicability of the detention requirements will be based on the total contiguous area in which an interest is held by the owner.

- (b) Where a permit application is made for sanitary sewer and the area serviceable by the sewer is under the control of an individual or a legal entity (directly or indirectly, in part or in full), the area of the project (for the purpose of determining the applicability of the detention requirements) shall be considered to be the total area owned or controlled by the applicant, and detention facilities or provisions shall be made as part of the permit for the total area. If the area serviceable by the sewer is not in its entirety under the control of the applicant, the applicant shall be responsible to provide detention facilities only for that part of the area which is under his control.
- c. In all instances where the property which is the subject of a permit is less than five (5) acres (or less than ten acres for residential single family projects) and detention is not provided as part of the permit, the applicant shall furnish to the District, as part of the submittal, an Affidavit of Disclosure of Property Interest with respect to the property, which is the subject of the permit stating that.
- ( i.) The owner of the property has no interest, nor did he have any interest at any time during the previous two years in any land contiguous to said property, such that the aggregate total area of the property and the contiguous lands exceeds five (5) acres.
- (ii.)The owner covenants and agrees that if within two years after the issuance of the permit he acquires any interest in lands contiguous to the property such that the

#### MWRD Manual of Procedures for the Administration of the Sewer Permit Ordinance July, 1999 16

APPENDIX C. LEGACY SEWER PERMIT ORDINANCE AND MANUAL OF PROCEDURES FOR THE ADMINISTRATION OF THE SEWER PERMIT ORDINANCE

aggregate area of the property and the contiguous lands exceeds five (5) acres, the owner shall provide for storm water detention for the entire aggregate area.

(iii.)No owner of any lands contiguous to the property has any interest in the property such that the aggregate total area of the property and the contiguous lands exceeds five (5) acres.

For the purpose of this article, the following definitions shall apply:

Owner: means record title holder or a beneficiary of a land trust which is the record title holder, and includes singular and plural; if the owner is other than an individual, the term includes beneficiaries, agents, shareholders, officers and directors.

Ownership: means holding of record title or any beneficial interest.

Interest: means property interest or contractual interest, legal or equitable, directly or indirectly, in part or in full, and includes option to buy. In the case of a shareholder interest, the shareholder shall be deemed to have an interest if he owns or controls 5% or more of the shares.

Contiguous: means adjacent to and touching at one point or more; if the lands are separated by an easement or a dedicated right-of-way, it shall be considered contiguous.

(3) Recording: Under special and unusual circumstances, where conditions so warrant as solely determined by the District (generally where sewer connections are not proposed), the District may issue the sewer permit without detention being provided for the entire area as part of the submittal and place a special condition on the permit that on-site detention will be provided for each future project within the area regardless of the area of the individual future project, provided that a Notice of Requirements for Storm Water Detention in connection with the permit issued by the District shall be recorded with the Cook County Registrar of Torrens Titles or the Recorder of Deeds of Cook County, as an encumbrance against the entire area.

Before such permit is issued by the District. the applicants shall furnish as part of the submittal, preliminary plans and design showing in adequate detail the manner in which the detention requirements will be satisfied by future projects within the area which is the subject of the permit. If, as part of the preliminary plans and design, it is proposed that the detention requirements will be satisfied by providing on-site detention facilities for individual future projects, the facilities shall be designed such that the minimum size of the area served by such facilities shall not be less than three (3) acres. The acres for which the detention facilities are designed shall be delineated on the preliminary plans. If individual lots having an area of less than three (3) acres each are proposed for development in the future, such lots shall be jointly developed so that the minimum area for which detention facilities are designed and provided shall not be less than three (3) acres. Individual projects developed within the area which is the subject of the permit shall conform to the preliminary plans made a part of the permit with respect to providing detention facilities to satisfy the detention requirements or provide alternate design meeting the intent of the preliminary plans and of the detention requirements as outlined herein.

Where only the name of the permittee appears on the permit application, the permittee shall furnish to the District as part

MWRD Manual of Procedures for the Administration of the Sewer Permit Ordinance July, 1999 17

APPENDIX C. LEGACY SEWER PERMIT ORDINANCE AND MANUAL OF PROCEDURES FOR THE ADMINISTRATION OF THE SEWER PERMIT ORDINANCE

of the submittal an affidavit that the permittee is aware of the above requirements and will require any person connecting to the sewer which is the subject of the permit to comply with these requirements. Permits issued under the provisions of this article will contain a condition to the effect that the permittee will require any person connecting to the sewer to comply with the requirements contained herein.

## 6-5. Correction of Existing Deficiencies in Separate Sewered Areas.

It is recognized that the existing separate sanitary sewers within the District service area were designed and intended to receive and convey only domestic and industrial wastewaters together with a limited amount of groundwater infiltration. Stormwater runoff and excessive groundwater infiltration, however, have in many cases been entering and overloading sanitary sewers through deficiencies in the sewer systems such as open pipe joints, cracked or broken pipes, leaking manholes, and illegal connections (i.e., direct indirect or stormwater/groundwater connections to separate sanitary sewers). Sewer overloading arising from such deficiencies may cause health hazards, financial losses, and inconvenience to area residents. This occurs as a consequence of water pollution from the treatment plant bypasses and sewage overflows into streams, and also as a result of backups of sewage into buildings and onto streets and yards. Excessive extraneous clearwater flows also result in additional sewage treatment costs to the public. in order to remedy and prevent these problems, it is the intent of this Article to set forth a regionally applied program for the rehabilitation and correction of sanitary sewer systems, and for the establishment of adequate long-term sewer management programs by owners of separate sanitary

sewers tributary to the District sewage treatment facilities.

a. Scope and Goals. The purpose of this program is the removal of groundwater infiltration and stormwater inflow (I/I) from separate sanitary sewer systems in order to meet the following goals:

(1) Prevention of water pollution.

(2) Elimination of basement sewage backups and other adverse sewer surcharging conditions that cause health hazards and financial losses.

 Applicability. This Article applies to all tributary communities which own and/or operate a sanitary sewer system which discharges directly to the District system. As used herein, the term "tributary communities" shall include municipalities, townships, private utility companies, school and sanitary districts, and any other permittee or entity. Tributary communities which have been notified by the District as being in compliance with the District I/I removal requirements need not undertake another sewer rehabilitation program and are subject only to the requirement for the long-term maintenance and operation program as specified in Item h, below.

- c. Compliance Criteria.
- Each tributary community shall undertake a program for removal of excessive I/I which meets all of the following criteria.

(a) Average daily wet weather flow in the tributary community's entire sanitary sewer system shall not exceed 150 gallons per capita per day, or optionally, documented water usage plus allowable

MWRD Manual of Procedures for the Administration of the Sewer Permit Ordinance July, 1999 18

infiltration of 500 gallons per inch diameter-mile per day.

- (b) Elimination of basement sewer backups and other adverse sewer surcharging conditions that cause health hazards and financial losses.
- (2) Each tributary community has the option of undertaking the alternative VI Corrective Action Program (ICAP), which meets all of the following criteria:

(a) The ICAP program shall be conducted pursuant to USEPA regulations/guidance (40 CFR 35.2120, Construction Grants 1985). All *I*I that is determined to be excessive by an acceptable cost effectiveness analysis performed by the tributary community shall be eliminated. (Also, see item g, "Basin-by-Basin Analysis" below.)

(b) Completion of such additional work as may be required as a result of a Sewer System Compliance Conference provided for in Item g(2), below. The additional work may be required even after the elimination of the cost effective I/I. The cumulative effect on the basin of the remaining VI from some of the tributary communities may continue to cause problems such as: raw sewage bypasses to local waterways, inadequate treatment at plants due to overloading, surcharging, and basement sewage backups. In some cases, one community's I/I may cause adverse effects on another community's ability to meet the goals set forth in this ordinance.

(c) In order to participate in the ICAP option, tributary communities must submit a formal resolution electing the ICAP option on or before March 1, 1986. d. Private Sources of *VI*. A program for the correction of private sources of *VI*, which is compatible with the purpose of this Article and meeting the compliance criteria, shall be initiated under either program option selected in Item c above. Private sources are defined as cracked, broken or open-jointed building service laterals; and illegal connections such as, roof downspouts, storm sump pumps, area way drains, window well drains, exterior stairwell drains, patio, yard and driveway drains, and footing/foundation drains connected to the sanitary sewer system.

e. Semi-annual Reports. The District shall prepare and distribute semi-annual status reports regarding progress by the communities on their I/I identification and removal efforts. In order to complete this report, each tributary community shall submit to the District semi-annual reports of its progress and plans relative to its I/I identification and removal efforts. The first semi-annual report shall be submitted to District on or before July 1,1986. Reports must be submitted regardless of the degree of progress made during the reporting period.

f. Compliance Schedule. Each tributary community shall complete a series of work items in accordance with the time frames set forth below. The work items and schedule herein apply to both options set forth in Item C above unless otherwise indicated.

- (1) Sewer System Evaluation.
- (a) To the extent not already completed, each tributary community pursuing the District Compliance Criteria in Item C1, shall undertake a study and evaluation of its sewer system, and submit a completed evaluation study report to the

#### MWRD Manual of Procedures for the Administration of the Sewer Permit Ordinance July, 1999 19

District by no later than January 1, 1987. The evaluation study shall be in conformance with the District "Guidelines for Sewer Rehabilitation and Elimination of Extraneous Flows," April, 1985. The work shall include flow measurements, physical survey of the system, and, if determined necessary, rainfall simulation (smoke testing and dyed water flooding), televising of sewers, and identification of private sector I/I sources. All studies must consider basement flooding, adverse surcharging, and private sector VI.

- (b) If the ICAP option is chosen (Item c(2)). a Sewer System Evaluation Survey (SSES) shall be conducted in accordance with USEPA regulations and guidelines by no later than January 1, 1987. A cost effectiveness analysis, prepared in accordance with Appendix A of 40 CFR Section 35 as of July 1,1984, shall be performed as part of the SSES report. The cost information for interceptors and sewage treatment facilities to be used in the cost effectiveness analysis shall be furnished by the District for the appropriate basins. Existing sewer and treatment capacity designed and intended for future population and development cannot, for the purpose of cost effectiveness analysis and planning, be used to accommodate excessive I/I. This existing capacity is necessary for the continuing economic growth and the vitality of the community which accrue by virtue of having adequate sanitary infrastructure available to serve future development. All sewer system evaluation studies shall be reviewed by the District, and the District shall, if necessary, provide the guidance required to achieve District approval.
- (2) Design. Plans and specifications for the public sector corrective work necessary to eliminate the deficiencies identified in the above study shall be submitted to District as soon as possible, but no later than January 1, 1988. The plans for corrective work must include a timely and reasonable implementation schedule and appropriate funding arrangements. All designs, schedules and funding arrangements will be subject to review and approval by the District and, if necessary, by the IEPA.
- (3) Corrective Actions. Corrective work necessary to eliminate the deficiencies that have been identified shall be started as soon as possible, but no later than July 1,1988. All corrective work must be completed in accordance with a reasonable schedule which establishes a final completion date and incorporates the private sector I/I removal program plan and long-term operation and maintenance program. The schedule will be based upon the nature of the corrective work to be performed and the funding mechanism to be utilized. The schedule will be formally codified in an enforceable manner.
- (4) Private Sector. A program plan for the correction of private sector I/I sources shall be developed as soon as possible but no later than January 1, 1988.

g. Basin-by-Basin Analysis. Analysis of each sewage treatment basin shall be performed by the District as follows:

 After January 1, 1987, the District will conduct a basin-by-basin analysis of the potential, cumulative effect on the corrective actions, identified by the completed SSES as indicated in Item f(1)
 (a) and (b), above. This analysis will

#### MWRD Manual of Procedures for the Administration of the Sewer Permit Ordinance July, 1999 20

APPENDIX C. LEGACY SEWER PERMIT ORDINANCE AND MANUAL OF PROCEDURES FOR THE ADMINISTRATION OF THE SEWER PERMIT ORDINANCE

utilize *I*/I removal projections to assess the impact on transport and treatment capacities and may identify continuing concerns relative to the goals in Item (a) above that will necessitate consideration of further corrective actions for particular basins or sub-basins which may apply to those tributary communities undertaking the ICAP (cost effectiveness) option.

(2) After July 1, 1988, the District will initiate action to address any continuing concerns identified in Item g (1), above. A 'Sewer System Compliance Conference' shall be convened which includes representatives of all the tributary communities identified as causing, contributing to, or being affected by the continuing concerns within each applicable basin. The IEPA and USEPA will also be invited.

Each conference will discuss the nature of the continuing concerns and formulate additional corrective actions and mitigation measures which may be required of tributary communities undertaking the ICAP cost effectiveness option. As soon as possible, but no later than one year after convening a conference, a final compliance program and schedule will be adopted by the District which will be applicable to the appropriate tributary communities after completion of the corrective work in Item f, above.

h. Long-Term Operation and Maintenance Program. All tributary communities (including communities presently in compliance) must establish a long-term operation and maintenance program with the aim of preventing entry of *I*/I into their sewer systems. i. Advisory Technical Panel. An ICAP Technical Panel will be established by the District by January 1, 1986. This Panel will act in an advisory capacity and will be composed of appropriate elected officials and other representatives from the tributary communities, and the District. The Panel will be given the following duties and assignments:

- Develop, by March 1, 1986, recommendations regarding the components used to compute transport and treatment cost.
- (2) Review and comment upon by March 1, 1986, flow metering criteria used to evaluate I/I.
- (3) Develop by January 1, 1987 guidelines for the long-term operation and maintenance of sanitary sewer systems in the District service area.
- (4) Review and comment upon the basin analyses prepared pursuant to Item g, above.

j. Evaluation of Impacts from Residual Flow. The District will plan for and initiate a special study of the impacts of "residual" I/I remaining in the separate sewer systems. This study will begin in the spring of 1987 and continue for the period of time necessary to adequately characterize the impacts in areas where corrective actions have been implemented. The results of this special study may be utilized for the Sewer System Compliance Conferences convened pursuant to Item g(2).

MWRD Manual of Procedures for the Administration of the Sewer Permit Ordinance July, 1999 21

APPENDIX C. LEGACY SEWER PERMIT ORDINANCE AND MANUAL OF PROCEDURES FOR THE ADMINISTRATION OF THE SEWER PERMIT ORDINANCE

## SECTION III-SUBMITTAL REQUIREMENTS

#### Article 7. PROCEDURES FOR SUBMITTALS.

7-1. Documents to be submitted. The applicant shall submit the documents listed below and prepared as indicated.

a. Permit Form. Submit the permit form in quadruplicate with all items complete. Provide all the signatures and seals necessary by the appropriate parties. Furnish all the information required or indicate non-applicability. Do not leave any blank spaces. Except for signatures and seals, all the information shall be typed.

b. Overall Plan. The plan shall clearly show and name all streets, buildings, sanitary and storm sewers, stub locations and method of capping, manholes, catch basins, curb inlets, watermains, surface water drainage and any other pertinent features or information. All manholes shall be clearly shown for all sanitary and storm sewers. Indicate the length and slope of all runs and show inverts at both ends. When the set of drawings submitted contains five (5) or more sheets, the overall plan shall be cross-referenced. A typical overall plan will be furnished upon request.

- c. Plot Plan. When the project consists of one building, a plot plan on 8-1/2" x 11" will be accepted, provided the purpose and clarity of the drawing are not sacrificed. Otherwise use a standard size sheet, preferably 11" x 17" or 24" x 36". Give the location of the building service sewer with the length and slope. Give invert elevations at both ends, and any manhole rim elevations. Provide all of the other information described in Article 7-1b above. A typical plot plan will be furnished upon request.
- d. Location Map. The location map shall be made to a scale compatible with clarity and purpose, but not smaller than 1/2" = 1000 ft. The site of the project shall be clearly

identified. The map shall encompass an area surrounding the project site and extending approximately one mile in each direction. The map shall show the main streets or highways and/or section lines, labeled by name or number, so as to make them easily identifiable. Show the nearest interceptor and the nearest natural stream. Trace the entire route of the sanitary sewer to the point of connection to the District interceptor and label ownership of the sanitary sewer systems. Trace the entire route of the storm sewer from the site through existing storm sewer systems or drainage ditches to the point of discharge into the receiving stream. The location map will be waived if the municipality in which the project is located maintains an up-to-date sewer atlas, showing all the storm and sanitary sewer systems, and a copy of said atlas is furnished to the District by March 1 of each year. A typical location map will be furnished upon request.

e. Construction Details and Other Data. Submit drawings of construction details of special appurtenances, structures, connections and other relevant details. Submit additional information, statements and design data as may be required for specific types of projects.

7-2. Consultation with the District. The design engineer is encouraged to consult with the District in all instances to clarify any questions that he may have in connection with the permit and to insure adequacy and conformance of the drawings to the applicable requirements. In all cases which involve the design of treatment facilities, direct connection to the

MWRD Manual of Procedures for the Administration of the Sewer Permit Ordinance July, 1999 22

APPENDIX C. LEGACY SEWER PERMIT ORDINANCE AND MANUAL OF PROCEDURES FOR THE ADMINISTRATION OF THE SEWER PERMIT ORDINANCE

District interceptors or facilities, and any project involving industrial waste, the design engineer should confer with the District prior to the preparation of the final plans. The transmittal letter submitting the plans must bear reference to prior consultations, if any.

7-3. Plans. Four copies of the plans no larger in size than 24" x 36", shall be submitted with the permit application. All plans shall show a "North" arrow, and shall be oriented so that the 'North' arrow points upward or to the right hand side of the drawing. When the set of drawings submitted contains five or more sheets, an index shall be provided on the title sheet of the set, if any, or on the over-all plan. Each sheet shall be designated by a proper title. The index sheet shall bear a date and shall show the name of the project and the name, address and telephone number of the design engineer. When the set of plans contains less than five sheets, and no index is provided, each sheet shall be identified independently and shall show the name of the project, the date, the sheet title, and the name, address and telephone number of the design engineer.

7-4. Project and Plan Titles. The engineer is urged to select precise and identifiable titles that would reveal or describe the nature of the project or the work encompassed on the sheet. A project title like "Three Story Building" or a sheet title like "Sanitary Sewer," is vague and unidentifiable.

7-5. Specifications. When specifications are prepared for the project, submit two copies of the specifications covering or relating to the sewer work. The specifications shall indicate the name of the project, and the name and address of the design engineer and shall contain a table of contents.

7-6. Seals and Signatures. The seal and signature referred to shall be those of the Professional Engineer responsible for the design. The seal shall be affixed on the title sheet and table of contents of the specifications,

on the index sheet of the plans and on the location map. Where no index sheet is provided, the seal and signature shall be affixed on each sheet.

7-7. The Illinois Professional Engineering Act. The affixing of a Registered Professional Engineer's seal to any work which has not been done by, or under the personal supervision of, that Professional Engineer, is a violation of Section 28 of The Illinois Professional Engineering Act.

7-8. Connection to Private Sewers. When the proposed sewer connects to a private sewer, submit the written approval of the owner of the private sewer to which the connection is proposed, and a copy of the maintenance agreement.

## Article 8. RESIDENTIAL AND NON-RESIDENTIAL PROJECTS.

8-1. Trunks and Laterals. When a permit application is made for the construction of trunk and/or lateral sewers to serve a future residential or non-residential project, submit the following:

- Standard contract plans, profiles and specifications of the proposed sanitary sewer trunk and/or laterals.
- b. Permit form, over-all plan, location map, and other data as may be required. (Article 7-1)

If the project includes construction of building service sewers, submit additional information as required for each specific project listed below. The requirements below may be incorporated in the plans described above.

MWRD Manual of Procedures for the Administration of the Sewer Permit Ordinance July, 1999 23

APPENDIX C. LEGACY SEWER PERMIT ORDINANCE AND MANUAL OF PROCEDURES FOR THE ADMINISTRATION OF THE SEWER PERMIT ORDINANCE

8-2. Residential Multi-Family Building. When the project consists of, or includes, a building service sewer for a residential building containing 25 or more dwelling units, submit the following:

- Permit form, plot plan, location map, construction details and other data as may be required. (Article 7-1)
- b. Method of connection to sewer main. (See Article 4-4 and 4-5)
- 8-3. Commercial Building.
- a. General. When the project consists of, or includes a building service sewer for a commercial building, submit the following:
  - 1. Permit form, plot plan, location map, construction details, and other relevant data as may be required. (Article 7-1)
  - Method of connection to sewer main. (See Article 4-4 and 4-5)
  - Provide an inspection manhole on the building service sewer. (See Article 4-6)
- b. Objectionable Wastes. When the use of the building is such that it will produce objectionable or heavily-loaded discharges, (e.g. auto service garage), include the additional items below in the design: 1. Provide a triple basin or similar device and submit detail or manufacturer's catalog number of same. All non-domestic flow must go through the basin before entering the sewer main.

c. Less Objectionable Wastes. When the use of the building is such that less objectionable or heavily loaded discharges (e.g. from restaurants) are produced, submit the additional items below:

- Provide a grease separator or similar device and submit detail manufacturer's catalog number of same. All non-domestic flow except the discharge from an automatic dishwasher must go through the separator before entering the sewer main.
- d. Specific Use. Consult with the Local Sewer Systems Section of the District for building use classifications and specific requirements in each case.
- 8-4. Industrial Building.
- a. General. When the project consists of, or includes, a building service sewer for an industrial building, submit the following:
  - Permit form, plot plan, location map, construction details, and other relevant data as may be required. (Article 7-1)
  - Method of connection to sewer main. (See Article 4-4 and 4-5.)
  - Provide an inspection manhole on the building service sewer. (Article 4-6)

b. Industrial Waste Potential. When the use of the building does not involve processes or operations that will produce industrial wastes, (e.g. warehouse), submit the additional items below:

 Provide a statement on the owner's stationery describing the use of the building and certifying tha no industrial waste will be allowed to discharge into the sewer system.

c. Industrial Waste Present. When the use of the building involves processes or operations that will produce industrial wastes (e.g. pickling plant), submit the additional items below:

MWRD Manual of Procedures for the Administration of the Sewer Permit Ordinance July, 1999 24

APPENDIX C. LEGACY SEWER PERMIT ORDINANCE AND MANUAL OF PROCEDURES FOR THE ADMINISTRATION OF THE SEWER PERMIT ORDINANCE

- A statement on the owner's stationery describing the use of the building and the processes used.
- Indicate quantity, character and quality of industrial wastes produced. Indicate 5-day BOD, pH; suspended solids, etc. (See MWRD Sewer User Form)
- Indicate type and location of treatment facilities proposed and the expected quality of the effluent. (See also Article 8-5)
- Indicate method of controlling the quantity of design must be supported by discharge into the public sewer and times of dischargengineering considerations. Written
- Indicate other wastes created but not discharged into the sewer and the method of disposal of same.

## 8-5. Treatment Facilities

Treatment facilities under this article: include by description and not enumeration, treatment processes, treatment plants, oxidation ponds and similar facilities. When the project involves, or consists of, treatment facilities submit the items indicated below. In all cases, the design engineer should consult with the District before the final design is completed:

- Permit form, location map and other relevant data as may be required. (See Article 7-1)
- b. Contract drawings.
- c. Design criteria and calculations.
- Required maintenance bond.

8-6. Lift Stations. Gravity sewers are by far preferable to Lift Stations and force mains as a means for conveying sewage. In general, lift stations are not desirable nor recommended and should be resorted to only after all other engineering studies for alternatives have been exhausted. Force mains should preferably be designed to discharge into gravity sewers. Discharge of force mains into another lift station is discouraged and is considered to be potentially detrimental to the health and welfare of the public served. Where a force main or a lift system is designed to discharge into another lift station a detailed report is required to justify such design. The report should include other methods considered. and the recommendation for the design must be supported by approval of the Owner of the receiving lift station and a copy of the maintenance and operation agreement between the parties must be furnished. The agreement shall also clearly specify the responsibilities of the parties in case of failure of either lift station

Where the project for which a permit application is made consists of, or involves a lift station and force main or lift system, submit the following:

- Permit form, location map and other relevant data as may be required. (See Article 7-1)
- b. Contract drawings.
- c. Plan and profile of force main.
- Design calculations and alternate power available. (Complete special District form for this purpose.)
- e. Map of area to be served, clearly delineated.

#### MWRD Manual of Procedures for the Administration of the Sewer Permit Ordinance July, 1999 25

APPENDIX C. LEGACY SEWER PERMIT ORDINANCE AND MANUAL OF PROCEDURES FOR THE ADMINISTRATION OF THE SEWER PERMIT ORDINANCE

#### SECTION IV - CONSTRUCTION, TESTING AND APPROVAL

Article 9. CONSTRUCTION AND INSPECTION

9-1. Advance Notice. Prior to commencement of sewer construction under the Permit, the Permittee shall give, or cause to be given, to the District, an advance notice of at least two (2) working days.

9-2. Conformance to Plans and Specifications. All construction shall be in accordance with the plans and specifications made part of the Permit. The permit together with a set of the plans and specifications for the project shall be kept on the job site at all times during construction, until final inspection and approval by the District.

9-3. Construction Inspection. All sewer construction shall be inspected and approved by a Registered Professional Engineer acting in behalf of the Permittee or the Owner of the project, or by the duly authorized representative of the Professional Engineer.

No sewer trenches shall be backfilled except as authorized by the Inspection Engineer after having inspected and approved the sewer installation. The Inspection Engineer shall signify his approval and authorization for backfilling on the Inspection Report. The Inspection Report shall be on the job site at all times, and shall bear the signature of the Engineer, identifying those portions of the sewer inspected and approved by him. The Inspection Report shall be made available for review by the District representative.

9-4. Record Drawings. Within sixty (60) days after final inspection and approval by the District, the Permittee shall furnish or cause to be furnished to the District, a set of record drawings. The pipe and joint materials and

applicable ASTM Specifications shall be indicated on the drawings.

Article 10. TESTING AND APPROVAL.

10.1. Requirement for Testing. Ail sewers constructed under permits issued by the District shall be subject to inspection, testing and approval by the District to insure compliance with the applicable requirements. All testing shall be made, or caused to be made, by the Permittee or Co-Permittee at no cost to the District and in the presence of the District Representative.

a. Testing procedures for polyvinyl chloride (PVC) pipe shall include the following:

- The project engineer shall randomly select portions of the project to be deflection tested. Such portions shall consist of the manhole intervals for the initial sewer construction up to 1,200 linear feet and not less than 10% of the remainder of the sewer project.
- 2. The 5% deflection test for pipe sizes six (6) to fifteen (15) inches in diameter is to be run using a nine-arm mandrel having a diameter equal to 95% of the base diameter of the pipe as established in ASTM D-3034. For pipe sizes eighteen (18) to twenty-seven (27) inches diameter, the nine-arm mandrel size shall be 95% of the inside diameter and wall thickness dimensions shown in Table 1 of ASTM F-679, latest issue. The test shall be performed without mechanical pulling devices.
- The individual lines to be tested shall be so tested no sooner than 30 days after they have been installed.

MWRD Manual of Procedures for the Administration of the Sewer Permit Ordinance July, 1999 26

APPENDIX C. LEGACY SEWER PERMIT ORDINANCE AND MANUAL OF PROCEDURES FOR THE ADMINISTRATION OF THE SEWER PERMIT ORDINANCE

- Wherever possible and practical, the testing shall initiate at the downstream lines and proceed towards the upstream lines.
- No pipe shall exceed a deflection of 5%.
- In the event that the deflection exceeds the 5% limit in 10% or more of the manhole intervals tested, the total sewer project shall be tested.
- 7. Where deflection is found to be in excess of 5% of the original pipe diameter, the contractor shall excavate to the point of excess deflection and carefully compact around the point where excess deflection was found. The line shall then be retested for deflection. If, after the second test, the deflected pipe fails to return to the original size (inside diameter) the line shall be replaced.

10-2. Request for Final Inspection. Upon completion of construction, the Permittee shall submit to the District a properly executed request for final inspection and approval on the form prescribed by the District. No sewer shall be put in service until it has been approved by the District, and until all the conditions of the permit have been satisfactorily met.

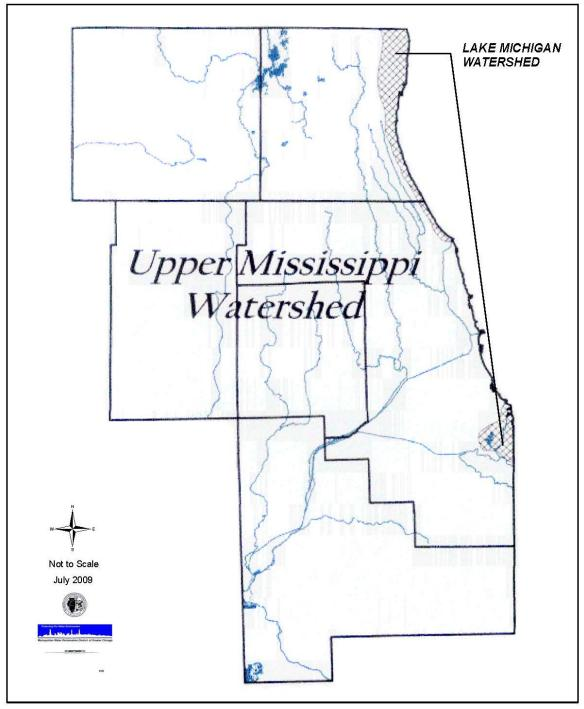
10-3. Construction Without Advance Notice. Construction without advance notice to the District, as provided in Article 9-1, shall be considered prima facie evidence that construction may not have been done in accordance with the applicable requirements. In addition to any other requirements, that portion of the newer construction prior to the notification of the District shall be exposed by the owner, at his expense in at least one location between every two manholes, two terminal points or as directed by the District for visual inspection by the District to insure compliance with applicable requirements as to materials and workmanship. 10-4. Maximum Allowable Infiltration. It is the intent of the District that all sewers within its territorial boundaries shall be constructed of sound material and shall be properly jointed so that the amount of ground water infiltration into the sewer shall be kept at a minimum. The maximum allowable rate of infiltration or exfiltration shall not exceed 100 gallons per twenty-four (24) hours per mile per inch-diameter of the sewer pipe, for any section of the system and at any time during its service life.

MWRD Manual of Procedures for the Administration of the Sewer Permit Ordinance July, 1999 27

APPENDIX C. LEGACY SEWER PERMIT ORDINANCE AND MANUAL OF PROCEDURES FOR THE ADMINISTRATION OF THE SEWER PERMIT ORDINANCE

#### APPENDIX D

U.S. Army Corps of Engineers Watershed Service Areas

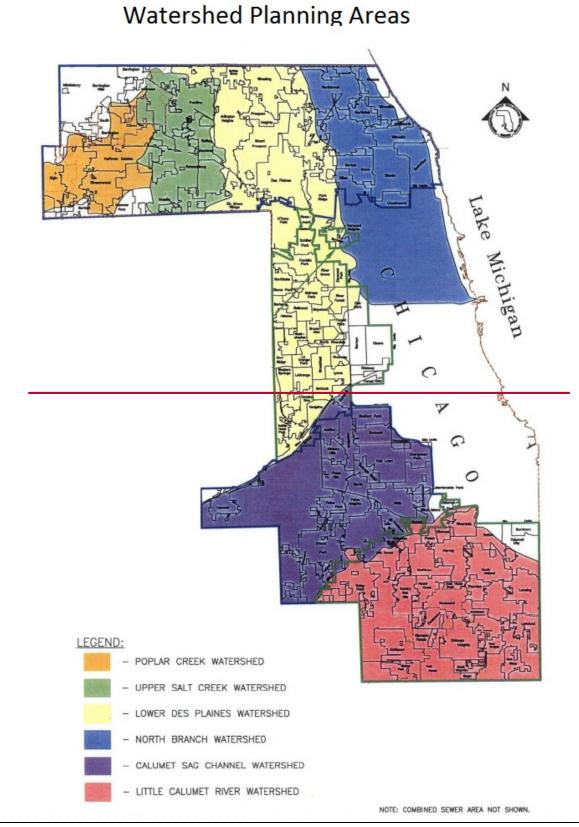


#### APPENDIX D US ARMY CORP OF ENGINEERS WATERSHED SERVICES AREAS

Source: US Army Corps of Engineers, Chicago District

#### APPENDIX E

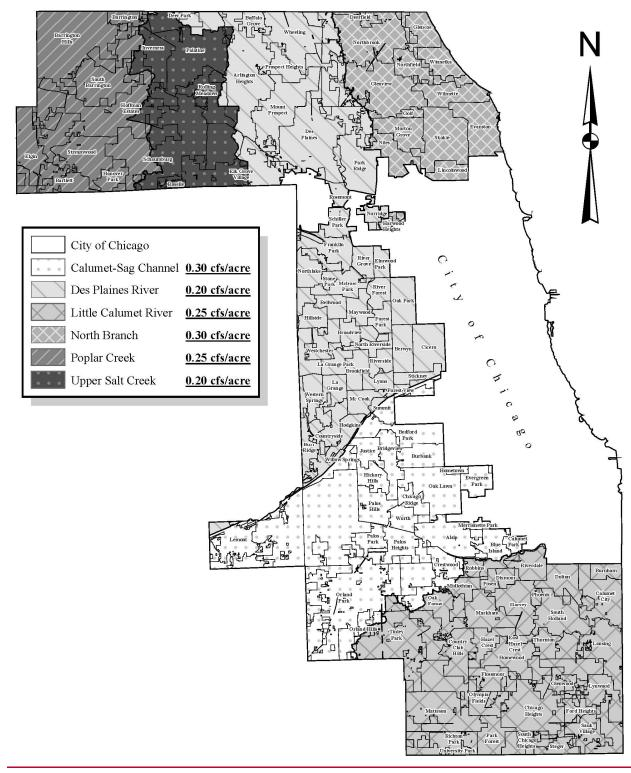
Watershed Planning Areas





Page E-2

# Watershed Planning Areas



[This page is intentionally blank.]

APPENDIX F

Permit Fees

## **APPENDIX F.** PERMIT FEES

## **TO THE WATERSHED MANAGEMENT ORDINANCE**

WATERSHED MANAGEMENT PERMIT FEE SCHEDULE (Authorized Municipality permits are subject to the fees instituted by the municipality. Only <del>the</del> -Section IV. <del>Sanitary <u>Qualified</u> Sewer <del>Construction and Schedule O WMO</del> fees below</del> apply)	Total Fee
SECTION I. NON-REFUNDABLE BASE PERMIT FEES (Does not include Section II, III, IV, and V of this form)	
(A) <u>Regular WMO</u> Watershed Management Permit	\$1,100
(CB) Notification and Request For Inspection (NRI)	<u>\$250</u>
(BC) _Earthwork/Foundation Limited Permit	\$2,100
(C) Notification and Request For Inspection (NRI)	<del>\$250</del>
(D) Facility Connection Authorization (within City of Chicago)	\$1,000
(E) Permit Revision	\$500
(F) Single-Family Home Special Flood Hazard Area (SFHA)	<u>\$0</u>
( <u>FG)</u> Resubmittals	<u>\$0</u>
SECTION II. STORMWATER MANAGEMENT DETENTION	
(A) <b>Runoff</b> , volume control, or D-Legacy with no additional detention volume required	<u>\$0</u>
(AB) Nomograph or D-Legacy with additional detention volume required Small Development	
Residential ≤ 10 acres & Non-Residential ≤ 5 acres (Nomograph)	\$500
(B <u>C</u> ) <u>Model</u> - Small <del>Development_Detention Service Area</del> (≤10 acres) Residential ≤ 10 acres & Non Residential ≤ 5 acres (Model)	\$1,500
(C) Large Development Residential > 10 acres & Non Residential > 5 acres (Nomograph)	<del>\$1,000</del>
(D) <u>Model -</u> Large <del>Development_Detention Service Area</del> (>10 acres) Residential > 10 acres & Non Residential > 5 acres (Model)	\$3,000
SECTION III. ISOLATED WETLANDS/RIPARIAN ENVIRONMENTS	
(A) Verification of Isolated Wetland Boundary, Classification and Buffer	\$250
(B) Isolated Wetland Impact < 0.10 Acre or Riparian Environment without Mitigation	\$500
(C) Isolated Wetland Impact ≥ 0.10 Acre or Riparian Environment with Mitigation Plan	\$2,500
SECTION IV. SANITARY QUALIFIED SEWER CONSTRUCTION	
(A) Sewer Inspection Fee	\$5 <mark>-Per /</mark> LF of Sewer <u>*</u>
(B) Lift-Pump Station and/or Forcemain (Schedule E)	\$250
( <u>C</u> <u>D</u> ) Outfalls/Direct Connections to District Facilities/Impacts to District Property (Schedule O)	<u>\$250</u>
(DC) Connection Impact Fee	<u>7230</u>
(1) Low Density and/or Medium Density Residential (20 Units/Acre or Less)	\$3,750/Acre
(2) High Density Residential (21 Units/Acre or More)	\$6,000/Acre
(3) Commercial or Industrial	\$7,500/Acre

SECTION V. OTHER FEES		
(A) _Recordation Deposit <u>(Schedule R/Exhibit R) – <b>Required for most projects</b></u>	\$500	
(B) Inspections for Violations	<del>\$250 Per</del> Inspection	
(BC) Hazard Areas (Floodplain/Floodway/Riparian Environment - Schedule H)	\$250	
(D) Outfalls/Direct Connections to District Facilities/Impacts to District Property (Schedule O)	<del>\$250</del>	
( <u>C</u> E) Notice of Requirements of <b>Stormwater</b> Detention (Schedule L/Exhibit A)	\$250	
(DB)_Inspections for Violations	<u>\$250-Per</u> <u>(Inspection</u>	
<del>(F) Resubmittals</del>	<del>\$0</del>	
(EG) Variances (Filing and Review Fee)	\$2,000	
* Sewers tributary to a waterway are exempt from inspection fees. Use the longest dimension length for underground vaults.		

[This page is intentionally blank.]

## APPENDIX G

Existing Intergovernmental Agreements

# **APPENDIX G.** EXISTING INTERGOVERNMENTAL AGREEMENTS

The intergovernmental agreements referenced in §500.6 of this **Ordinance** include, but are not limited to, all of the following:

- 1. Agreement by and between the Metropolitan Sanitary District of Greater Chicago and the Villages of Westchester and Hillside, dated February 10, 1972 and commonly known as the Westchester and Hillside Agreement;
- Agreement by and between the Society of the Divine Word, Missionary Sisters Servants of the Holy Spirit, and Metropolitan Sanitary District of Greater Chicago, dated August 17, 1975 and commonly known as the Techny Agreement; and
- 3. Intergovernmental Agreement for Acquisition, Design, Construction, Use, Operation and Maintenance of Stormwater and Recreational Improvements at Heritage Park, dated April 1, 2010 and commonly known as the Heritage Park Flood Control Facility Agreement.
- 4. Intergovernmental Agreement by and between the Village of Flossmoor, Homewood Flossmoor High School District 233, and the Metropolitan Water Reclamation District of Greater Chicago for Construction and Perpetual Maintenance of the Cherry Creek East Branch Flood Control Project in Flossmoor, Illinois.